
# HIGHWAY 1 INFORMATION & UPDATES

Infrastructure update prepared for residents August 2024




For general enquiries, call 1-877-478-0648 or e-mail HRPHwy1.Info@gov.bc.ca



Before embarking on your travel journey this summer, it is strongly advised that you take the following steps to prepare for driving in the heat:

- Check your vehicle- see BC Automobile Association's checklist for vehicle maintenance advice
- Consider travelling in the early morning or evening
- Keep a well-stocked emergency kit in your car
- Take breaks every two to three hours as heat can cause drowsiness
- Visit <u>TranBC</u> for more safety tips when driving in the heat, and <u>Prepared BC's Extreme Heat Preparedness</u> <u>Guide</u> for additional resources on heat preparedness

### **Falls Creek Construction Complete**



### **Project Overview**

Located 12 km east of Lytton

Status Update:

- Construction site is demobilized and the new bridge is fully reopened ahead of schedule
- In collaboration with the local First Nations communities, the bridge has been officially named CəX v Cixv (pronounced Check-Chow) Bridge
- Thank you to the local residents for your patience during the previous year of construction!

Visit DriveBC

Check <u>DriveBC</u> before travelling on Highway 1 for up-to-date information about active work, including traffic restrictions and speed zones.

The Highway 1 Team

## **HIGHWAY 1**

# **Information & Updates**

BRITISH COLUMBIA

Ministry of
Transportation
and Infrastructure

Infrastructure update prepared for residents August 2024



### **Project Overview**

Nicomen River Bridge project is located 16 km east of Lytton

Status: In construction, on schedule Active Works: Bridge deck and channel resiliency improvements ongoing. Single Lane Alternating Traffic; expect minor delays.




#### **Project Overview**

Gladwin Culvert project is located 10 km east of Lytton

Status: In design phase

Update: No construction activities at this time



### **Project Overview**

Tank Hill project is located 13 km east of Lytton

Status: In design phase

Update: No construction activities planned for July. Potential rock fall works in late August or early September.



#### **Project Overview**

Nicomen Community Bridge is located approximately 16 km east of Lytton

Status: In design phase

Update: No construction activities at this time

