REGION 5 - CARIBOO



CONTACT INFORMATION

Fish and Wildlife Regional Office:

400-640 Borland Street Williams Lake BC V2G 4T1 (250) 398-4530

Conservation Officer Service

Call 1-877-952-7277 for recorded information or to make an appointment at any of the following Field Offices

100 Mile House, Bella Coola, Quesnel, and Williams Lake

Compulsory Inspection (CI) Centres

Qualified Compulsory Inspectors will provide this service at locations listed below. See the Ministry website at www.gov.bc.ca/hunting or contact the regional office for more information.

CI Locations:

- · 100 Mile House
- Alexis Creek
- Ouesnel

Whitesail

Bella

BURKE

RIVERS

Rivers Inlet

EUTSLIK I AK

Dean

5-1

· Williams Lake

STAY UP TO DATE

Check website www.gov.bc.ca/hunting for inseason changes prior to your 2022-2024 hunt.

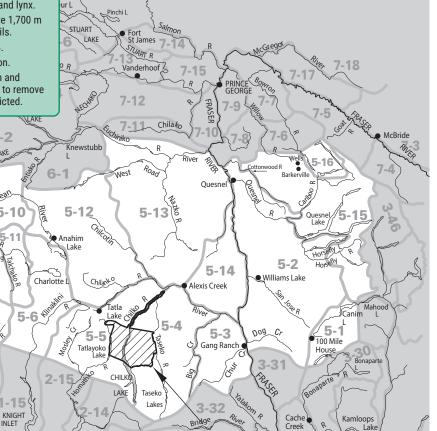
RAPP

Report All Poachers and Polluters Conservation Officer 24 hour hotline 1-877-952-RAPP (7277)

Refer to page 2 for more information

REGULATION CHANGES FOR 2022-2024

- 1. No feeding or baiting of ungulates within 200 m of a dwelling, school yard, or playground.
- 2. Year-round black bear hunting closure in a portion of MU 5-9.
- 3. Compulsory Inspection required for all harvested bobcat and lynx.
- 4. Region-wide prohibition on operating motor vehicles above 1,700 m elevation unless the vehicle stays on existing roads or trails.
- 5. Expanded hunting area for sharp-tailed grouse in MU 5-14.
- 6. Region-wide no closed season and no bag limit for raccoon.
- 7. Removal of the Potato Mountain motor vehicle prohibition and amendment to the Taseko-Chiko motor vehicle restriction to remove overlap Aboriginal Title Lands where access already restricted.



NOTICE TO HUNTERS!

QUEEN

On June 26, 2014, the Supreme Court of Canada granted the Tsilhqotin'in Nation a declaration of Aboriginal title, see the hatched area on the map above. For the purposes of hunting, titled land should be treated the same as private land. Hunters are advised not to enter the Tsilhqotin'in title area and to contact the Xeni Gwet'in band office for guidance on authorized and prohibited activities on title lands.



M.U. boundaries are approximate. For detailed maps visit https://www2.gov.bc.ca/gov/content/sports-culture/recreation/fishing-hunting/hunting/regulations-synopsis#mgmtunits

REGIONAL BAG LIMITS

Deer: The bag limit for mule (black-tailed) deer is 2, but only one may be a buck. The bag limit for white-tailed deer is 2, but only one may be a buck. Antlerless mule (black-tailed) deer and antlerless white-tailed deer are under LEH only.

Wolf: The bag limit for wolf is 3, except in MU's 5-1 to 5-6, 5-12 to 5-15 where there is no bag limit.

Bobcat: The bag limit for bobcat is 1.

NOTICE TO HUNTERS

» It is unlawful to intentionally feed or bait ungulates in the Cariboo Region within 200 m of a dwelling, school yard, or playground.

FIREARMS RESTRICTED AREAS

- » No Shooting Areas: note the Highway No Shooting Areas outlined in the No Hunting and No Shooting Areas section on page 10.
- » No Shooting Areas The discharge of firearms is prohibited in the following areas:
 - 100 Mile House No Shooting Area (MU 5-2) see Map E1.
 - Rose Lake No Shooting Area (MU 5-2) see Map E2.
 - Gibraltar Mines No Shooting Area (MU 5-2) see Map E4.
 - Reidemann Wildlife Sanctuary (Alkali Lake) (MU 5-2) - no hunting, trapping or discharge of firearms - see Map E5.
 - Williams Lake and Williams Lake River No Shooting Area (MU 5-2) - see Map E3.
 - Nekite River Spawning Channel (MU 5-7)

 Hunting and the discharge of firearms is prohibited within 100 m of the Department of Fisheries and Oceans spawning channel.
 - Snootli Creek Park (MU 5-8)
 - Ocean Falls No Shooting Area (MU 5-9) see Map E15.
 - Stum Lake (MU 5-13) Between Mar 1 and Aug 31, hunting, trapping and the discharge of firearms is prohibited within the Stum (Pelican) Lake Park. The area includes all of Stum Lake below the high water mark and all of the islands.
 - Wells No Shooting Area (MU 5-15) see Map E23.

QUARTER MILE SINGLE PROJECTILE (FIREARM) CLOSED AREAS

The discharge of a firearm using a single projectile within 400 m (1/4 mile) on either side of the road allowance is prohibited in the following areas. Use of firearms using shot permitted:

- » Robertson Road and any side roads (MU 5-2) from its intersection with Hwy 97 at D.L. 61 (Cariboo Land District) north to its intersection with Hwy 97 at the village of McLeese Lake.
- » Tatlayoko Road (MU 5-5) either side of the mid-line south from Eagle Lake Road to its end.
- » Horn-Bluff Lakes Road (MU 5-5) see Map E12.
- » West Fraser Road (MU 5-13)- south from the City of Quesnel limits to the intersection of this road and Grouse Road (located just northwest of Rudy Johnson Bridge), see Map E19.
- » Tibbles Road see Map E18.
- » West Fraser Road (MU 5-14) see description under MU 5-13. See Map E19.

ACCESS MANAGEMENT AREAS

- » Approximately one million hectares of Crown Land has been closed to snowmobile use to support Mountain Caribou recovery in the Thompson, Kootenay, Cariboo, and Omineca regions. Snowmobile closure maps with boundaries, legal access trails, prohibited dates, and identified riding areas are no longer published in the synopsis, they will be available online at gov.bc.ca/ snowmobileclosures.
- » Information signs are posted at the points of closure for most road and vehicle restrictions. These signs are for the benefit of hunters. It is the hunter's responsibility to recognize closures whether a sign is in place or not.
- » Symbol Key: Use the following symbols to determine what type of motor vehicle prohibition is in place in the following regional MUs (see also Site and Access Restrictions section, page 9):
- ★ Motor Vehicle Closed Areas (See page 10): The operation of all motor vehicles, excluding snowmobiles, is prohibited year-round in Region 5 above 1700 m elevation, except on existing roads and trails. See page 3 for definition of existing road or trail.
- ★ Motor Vehicle Closed Areas (See page 10): The operation of all motor vehicles is prohibited yearround in these areas unless otherwise indicated.
- ▲ Motor Vehicles for Hunting Closed Areas (See page 10): The operation of all motor vehicles. including electric bicycles, for the purpose of hunting, to transport wildlife, to transport equipment, firearms and supplies which are intended for or in support of hunting or to transport hunters to and from the location of wildlife is prohibited in these areas.
- ATVs and Snowmobile Closed Areas (See page 10): year-round in these areas unless otherwise indicated.
- ATVs and Snowmobiles for Hunting Closed Areas (See page 10): The operation of snowmobiles and ATVs (including motorcycles and electric bicycles) for the purpose of hunting, to transport wildlife, to transport firearms or equipment and supplies which are intended for or in support of hunting, or to transport a hunter to or from the location of wildlife is prohibited in these areas.

MU 5-2

- Access to Mount Polley mine site is prohibited under the Mines Act and Trespass Act.
- ★ Knife Creek Vehicle Restricted Area see Map E6.

MU 5-3

- 4:00 a.m. to 10:00 a.m. from Sept 1 Nov 30.
- ▲ Gaspard-West Churn Forest Service (3200) Road restricted south of the junction of this road and Stobart Creek (bridge).
- ▲ Gaspard-Churn Creek Forest Service (2800) Road (including any side roads) restricted south of Kilometre 35 of this road.
- ★ Churn Creek Protected Area Motor Vehicle Closed Area except on designated roads. Access for commercial purposes other than hunting is allowed. Snowmobiles allowed Dec 1 - May 1 - see Map E8.
- ★ Gaspard-Churn Creek except for commercial activities other than hunting; and snowmobiles allowed Dec 1 - May 1 - see Map E7.
- ★ Red Mountain and French Mountain Motor Vehicle Closed Area above the 1920 m elevation.

MU 5-4

- 4:00 a.m. to 10:00 a.m. from Sept 1 Nov 30.
- ▲ Groundhog FSR and any side roads, southerly from the 15.5 km point.
- Rocky Lake-5800 FSR and any side roads, westerly from the intersection of Rocky Lake-5800 FSR and Groundhog Creek.
- ▲ Battlement Ridge Mining Road entire road, Sept 1 Oct 31 only.
- Taseko-Chilko ATV and Snowmobile Restricted Area. See Map E9.

MU 5-5

- 4:00 a.m. to 10:00 a.m. from Sept 1 Nov 30.
- ▲ Valleau Creek see Map E11.
- ★ Chilko-Newton Rd., from Henry's Crossing to Gwe Da Ts'ih Campground, Sept 1 Oct 31.

MU 5-6

■ 4:00 a.m. to 10:00 a.m. from Sept 1 - Nov 30.

MU 5-8

Nusatsum-Noeick Forest Service Road and any side roads - southerly and westerly from Kilometre 15 to South Bentinck Arm.

MU 5-12

- ▲ Upper Dean River Main Haul Road northerly from 66.5 km.
- ▲ Beef Trail Road.
- ★ Corkscrew Road Except for industrial forestry purposes.
- MU 5-12 (entire management unit) from Sept 1 - Nov 30.

MU 5-13

■ MU 5-13 (entire management unit) from Sept 1 - Nov. 30.

MU 5-12 and 5-13

★ Itcha Ilgachuz - trails open as indicated on Map E25 (does not apply to a person who uses or operates a motor vehicle, except a snowmobile, for a commercial purpose other than hunting).

MU 5-14

- 4:00 a.m. to 10:00 a.m. from Sept 1 Nov 30.
- ★ Junction -Roads open as shown on Map E20. Commercial vehicles allowed for purposes other than hunting.

MU 5-15

- ★ Eureka Peak Motor Vehicle Closed Area applies to the operation of all vehicles for any purpose - see Map E21. Snowmobiles are allowed in portions of the Eureka Peak motor vehicle closure from Dec 1 - Apr 30 - see https://www2.gov.bc.ca/gov/content/sports-culture/recreation/motor-vehicle-prohibitions/snowmobiling-in-bc/snowmobileclosures.
- ▲ Spanish No-Name Lake Forest Service Road northerly and easterly from the No-Name Lake Forest Service Recreational Site.
- ▲ Crooked Lake Forest Service Road (South side of Crooked Lake) and any side roads from its point of commencement to its termination.

NOTICE TO BLACK BEAR HUNTERS

There is no open season for black bears in those portions of MU 5-9 being Mussel Inlet Special Management Area.

Region 5 - Cariboo 43

CARIBOO GENERAL OPEN SEASONS				
SPECIES	MANAGEMENT UNIT	CLASS	SEASON DATES	BAG LIMIT
MULE DEER (Black-tailed)	5-4, 5-5, 5-6, 5-15	★4 Point Bucks	Sept 1 - Sept 9	
	5-1 to 5-6, 5-10 to 5-15	★4 Point Bucks	Sept 10 - Sept 30	Refer to
	5-1 to 5-6, 5-10 to 5-15	★4 Point Bucks	Nov 1 - Nov 10	Regional Bag Limits on p. 43 and the
	5-1 to 5-6, 5-10 to 5-15	★4 Point Bucks	Nov 21 - Nov 30	
	5-7 to 5-9	Bucks	Sept 10 - Nov 30	
	5-1 to 5-15	Bucks	Oct 1 - Oct 31	Deer Bag
Bow Only	5-1 to 5-3, 5-7 to 5-9, 5-12 to 5-14	Bucks	Sept 1 - Sept 9	Limits article on p. 14
Bow Only	5-1 to 5-6, 5-13 and 5-14	Bucks	Dec 1 - Dec 10	
Bow Only	▲ 5-8, 5-11	Bucks	Dec 1 - Dec 24	
★ See Definitions section: Mule (Black-ta	iled) deer. The antlers must accompany the specie	es licence. 🛦 A portion of MU 5-11 only. S	ee Map E17.	
WHITE-TAILED DEER	TAILED DEER 5-1 to 5-6, 5-12 to 5-15 Bucks Sept 10 - Nov 30			
*Youth Only	5-1 to 5-6, 5-12 to 5-15	Bucks	Sept 1 - Sept 9	Regional Bag Limits on p. 43 and the Deer Bag
Bow Only	5-1 to 5-6, 5-12 to 5-15	Bucks	Sept 1 - Sept 9	
Bow Only	5-1, 5-2, 5-13, 5-14	Bucks	Dec 1 - Dec 10	
* Restricted to hunters under the age of 1				Limits article
BIGHORN MOUNTAIN SHEEP	5-2	Full Curl Bighorn Rams	Sept 10 - Oct 20	1
Compulsory Inspection required.				
MOUNTAIN GOAT	*5-5 to 5-9, 5-11, 5-15		Sept 1 - Oct 31	1
* See Maps E14, E22. See LEH. Mountain	goat populations are sensitive to harvest. Hunters	s are requested to select male mountain o	goat. Compulsory Inspection required.	
BLACK BEAR	5-1 to *5-10, 5-12 to 5-15	,,	Sept 1 - Nov 30	2
* Parts of MU 5-9, 6-3, and 6-11 are closed	5-1 to *5-10, 5-12 to 5-15		Apr 1 - June 30	
	5-11		Sept 10 - Nov 30	
	5-11		Apr 1 - May 31	
		ction Page F31 Open seggen for black be	' '	
ard River and Salmon Bay is Apr 1 - Apr 3		Lifori, Page 32). Open season for black be	ar within ikin or konch kiver, kamet kiver,	
WOLF	5-7 to 5-9		Apr 1 - June 15	
	5-7 to 5-9		Aug 1 - Mar 31	3
	5-10, 5-11		Sept 1 - Mar 31	
	5-1 to 5-6, 5-12 to 5-15		No Closed Season	NBL
COYOTE	5-1 to 5-15		Sept 1 - Mar 31	NBL
LYNX	5-1 to 5-9, 5-12 to 5-15		Nov 15 - Feb 15	1
Compulsory Inspection required.			NOV 13 - Feb 13	ı
COUGAR	5-1 to 5-9, 5-12 to 5-15		Sept 10 - Apr 30	2
	5-11		Nov 15 - Mar 31	
Hunters may not hunt a cougar kitten or d	any cougar in its company. See Definitions section	: cougar kitten. Compulsory Inspection re	equired.	
BOBCAT	5-1 to 5-9, 5-12 to 5-15		Dec 1 - Dec 31	1
Compulsory Inspection required.				
RACCOON	5-1 to 5-15		No Closed Season	NBL
SNOWSHOE HARE	5-1 to 5-9, 5-12 to 5-15		Aug 1 - Apr 30	10 (daily)
COLUMBIAN GROUND SQUIRREL	5-1 to 5-9, 5-12 to 5-15		No Closed Season	
The open season for Columbian Ground S	Squirrel is restricted to private land only. Hunters r	must obtain permission from landowners l	before hunting on private land.	NBL
GROUSE: SOOTY/DUSKY (Blue), RUFFED & SPRUCE	5-1 to 5-15		Sept 10 - Nov 30	10 (30)
	use, the daily aggregate bag limit is 10; the aggreg	gate possession limit is 30.		
SHARP-TAILED GROUSE	5-2 to 5-6, 5-12 to 5-14		Sept 10 - Nov 30	5 (10)
See closed areas in MUs 5-3 and 5-14, Mo	·			
PTARMIGAN	5-3 to 5-6, 5-10 to 5-12, 5-15		Sept 1 - Nov 1	5 (15)
CHUKAR PARTRIDGE	5-3		Sept 10 - Nov 20	5 (15)
RAVEN	5-1 to 5-9, 5-12 to 5-15		Mar 1 - Mar 31	5
	5-1 to 5-9, 5-12 to 5-15		Apr 1 - May 31	
Hunting of raven is limited to private land	•		Onut 10 Dec 05	10 (00)
COMMON SNIPE	5-1 to 5-15		Sept 13 - Dec 25	10 (30)
COOTS	5-1 to 5-15		Sept 13 - Dec 25	10 (30)
DUCKS	5-1 to 5-15		Sept 13 - Dec 25	8 (24)
Restricted daily bag limits of 4 Pintails, 4	Canvasbacks, 2 Goldeneye, and 2 Harlequin are i	in effect - see page 12		
GEESE: SNOW & ROSS'S	5-1 to 5-15		Sept 13 - Dec 25	5 (15)
GEESE: WHITE-FRONTED	5-1 to 5-15		Sept 13 - Dec 25	5 (15)
	5-1 to 5-15		Sept 13 - Dec 25	10 (30)

Visit https://www.canada.ca/en/environment-climate-change/services/migratory-game-bird-hunting/regulations-provincial-territorial-summaries/british-columbia.html for further information on Migratory Game Bird regulations in B.C.

REGION 5 – CARIBOO

Notice to hunters:

The Cariboo Region overlaps the Traditional Territories of the four member nations of the Northern Secwepemc te Qelmucw (Xatśūll Cmetem' (Soda Creek), Stswēcemc Xgāt'tem (Canoe/Dog Creek), T'ēxelc (Williams Lake First Nation) and Tsq'ēscen (Canim Band)), and independent Secwepemc communities: Esk'etemc, High Bar, Whispering Pines/Clinton Indian Band; the six member nations of the Tsilhqot'in Nation (Tl'etinqox, Tl'esqox, ?Esdilagh, Tŝideldel, Xeni Gwet'in and Yuneŝit'in), Ulkatcho First Nation, three member nations of the Southern Dakelh Nation Alliance (Lhoosk'uz Dene, Lhtako Dene and Nazko First Nation), Nuxalk, Wuikinuxm, Gitqa'at, Heiltsuk, Gwa'Sala-'Nakwaxda'xw, Xwémalhkwu (Homalco), and Nanwakolas Council member nation Da'naxda'xw/Awaetlala.

Members of these First Nations exercise their aboriginal rights to hunt, fish, and trap throughout their territory in the region and hunters are asked to be respectful of these traditional practices. Culturally sensitive areas are located throughout the Cariboo and hunters are asked to minimize their impacts to the land through responsible hunting and camping practices and packing out what is packed in. Indigenous Nations monitor activities within their traditional territories and may connect with hunters to share information and foster positive relations between resident hunters and indigenous communities.

If you are interested in learning more about Indigenous traditional values and stewardship practices, hunters may contact local First Nation offices directly.

Notice to Hunters - Report Feral Pigs

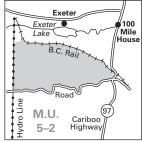
In BC, feral pigs are previously domesticated pigs, or their descendants, and have been reported in low numbers across the province, including in the Cariboo Region. Feral pigs are destructive to crops and private property. They can prey upon livestock such as goats and sheep and can spread diseases and parasites to people, livestock, and wildlife. Feral pigs can also affect ecosystem processes from the soil up, by extensive digging and their wallows can affect pond and wetland structure. They also compete with native wildlife for food, as well as feed on reptiles, eggs of ground nesting birds, and small mammals.

Please report feral pig sightings in the Cariboo Region via the webform available on the B.C. Inter-Ministry Invasive Species Working Group website: <u>www.gov.</u> <u>bc.ca/invasive-species</u>.

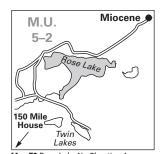
Notice to Hunters - Report Elk Sightings

Historically elk ranged across much of the grasslands and forests of the Cariboo Region and were a critical species supporting predator-prey systems and were highly valued by First Nations for traditional uses. Elk are becoming more numerous and increasing their range in the Cariboo-Chilcotin, with increased reports of sightings and increased counts during population inventories.

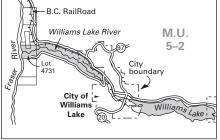
The Cariboo Region is currently undertaking elk management planning and reports of elk observations will support this process. Please report Elk sightings to the FrontCounter BC Williams Lake Office at (250) 398-4574.



Map E1 100 Mile House No Shooting Area (MU 5-2).



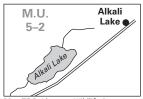
Map E2 Rose Lake No Shooting Area (MU 5-2).



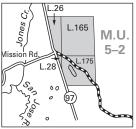
Map E3 Williams Lake and Williams Lake River No Shooting Area (MU 5-2).



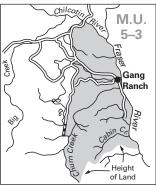
Map E4 Gibraltar Mines No shooting Area (MU 5-2).



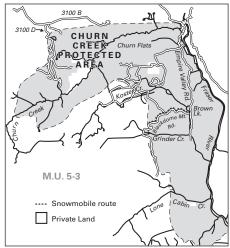
Map E5 Reidemann Wildlife Sanctuary (MU 5-2). No Shooting, Hunting or Trapping Area.



Map E6 Knife Creek Motor Vehicle Closed Area (MU 5-2). Road shown as dashed line is open.

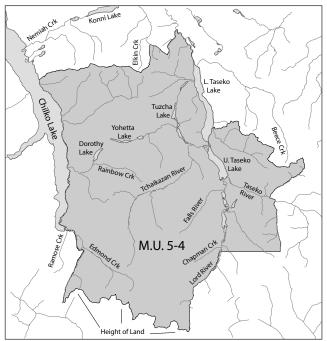


Map E7 Gaspard - Churn Creek ATV and Snowmobile Closed Area and sharp-tailed grouse closed area (MU 5-3).

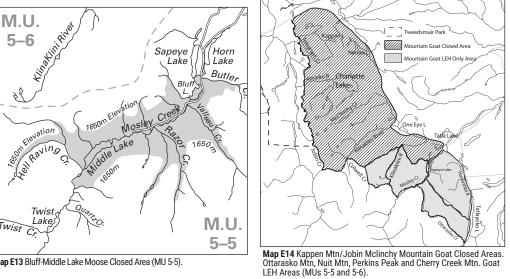


Map E8 Churn Creek Protected Area (MU 5-3). Motor Vehicle Closed Area except on designated roads.

Region 5 - Cariboo



Map E9 Taseko-Chilko Lake ATVs and Snowmobiles for Hunting Closed Area (MU 5-4).



Map E13 Bluff-Middle Lake Moose Closed Area (MU 5-5).

Tweedsmuir

Cariboù A

M.U.

5-8

Mt.

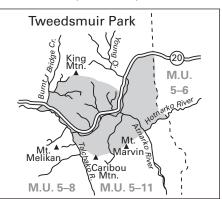
Marvin

M.U

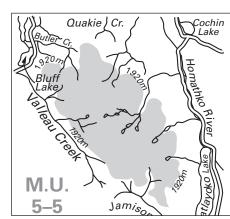
Atnarko

M.U.

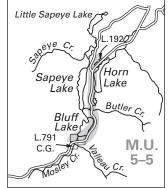
5-6



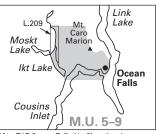
Map E17 Tweedsmuir Park Bow Only Area. The bow and arrow only season for mule (black-tailed) deer bucks is Dec 1 - Dec 24 (MU 5-11). See Map E16 for Tweedsmuir Park No Hunting



Map E11 Valleau Creek Motor Vehicle Closed Area (MU 5-5).



Map E12 Horn-Bluff Lakes Quarter Mile Single Projectile Closed Area (MU 5-5).



Map E15 Ocean Falls No Shooting Area (MU 5-9).

Quesnel



Map E18 Tibbles Road Quarter Mile Single Projectile Closed Area (MU 5-13).

Twist

Bridge C

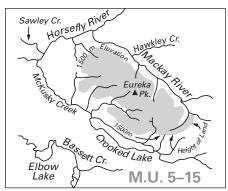
Bella

Coola

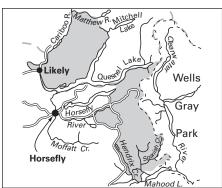
Height

M.U

5-9



Map E21 Eureka Peak Motor Vehicle Closed Area (MU 5-15). Check the LEH synopsis for areas open to Limited Entry Hunting. Snowmobiles are allowed in portions of the Eureka Peak motor vehicle closure from Dec 1 - Apr 30. To view areas where snowmobiles are allowed go to www.env.gov.bc.ca/fw/wildlife/snowmobile-closures/.



Map E22 Goose Range and Eureka-Deception Mountain Goat Closed Areas (MU 5-15). See LEH synopsis for area open to

M.U.

5-15

Garbage Dump L.289

Jack of

Clubs Lake

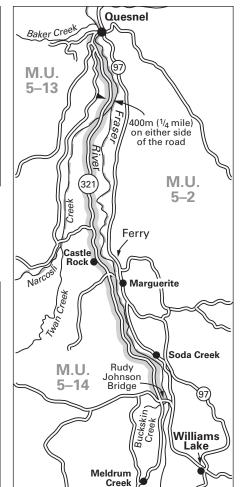
Map E23 Wells No Shooting Area (MU 5-15).

M.U. 5-15

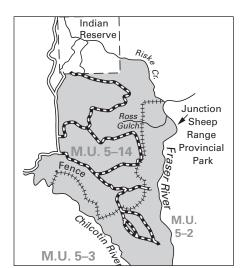
L.7795

L.131 Wells

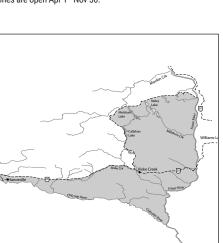
Barkerville



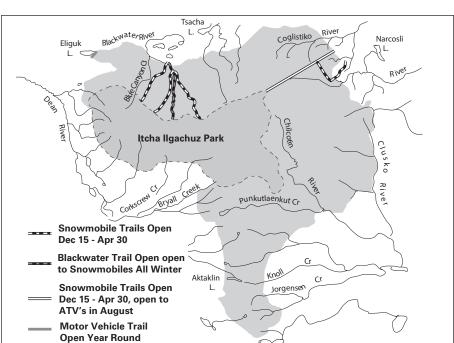
Map E19 West Fraser Road Quarter Mile Single Projectile Closed Area (MUs 5-13 and 5-14).



Map E20 Junction Motor Vehicle Closed Area (MU 5-14), except commercial vehicles allowed. Road shown as dashed lines are open Apr 1 - Nov 30.



Map E24 Sharp-tailed Grouse Closed Area (MU 5-14).



Map E25 Itcha Ilgachuz Motor Vehicle Closed Area (MUs 5-12 and 5-13). Closed year-round to the operation of motor vehicles except: ATV trail to the north-eastern edge of Itcha Ilgachuz Park open in August; snowmobile trails open from Dec 15 - Apr 30 except the Blackwater Trail which is open to snowmobiles as soon as passable; motor vehicle track on the north western edge open all year. Commercial vehicles are exempt for purposes other than hunting.

Chantslar