# **REGION 2 – LOWER MAINLAND**



## **CONTACT INFORMATION**

## Fish and Wildlife Regional Office:

200-10428 153 Street Surrey BC V3R 1E1 (604) 586-4400

#### **Conservation Officer Service**

Call 1-877-952-7277 for recorded information or to make an appointment at any of the following Field Offices:

Mission, Powell River, Sechelt, and Squamish.

#### **Compulsory Inspection (CI) Centres**

Qualified Compulsory Inspectors will provide this service at locations listed below. See the Ministry website at <a href="https://www.gov.bc.ca/hunting">www.gov.bc.ca/hunting</a> or contact the regional office for more information.

#### **CI Locations:**

- Agassiz
- Langley
- Squamish
- · Sunshine Coast

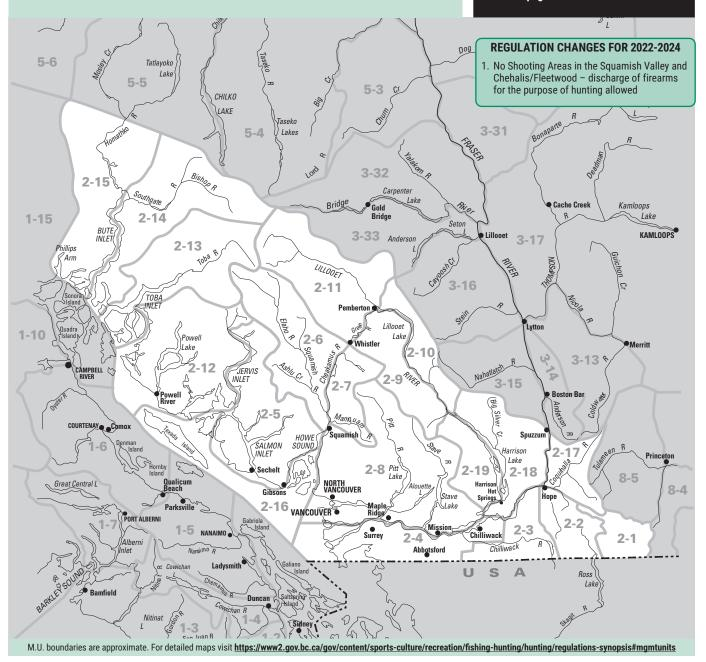
## **STAY UP TO DATE**

Check website **www.gov.bc.ca/hunting** for in-season changes prior to your 2022-2024 hunt.

## **RAPP**

Report All Poachers and Polluters Conservation Officer 24 hour hotline 1-877-952-RAPP (7277)

Refer to page 2 for more information



## **REGIONAL BAG LIMITS**

**Black Bear:** The regional bag limit for black bear is 2.

**Deer:** Unless otherwise indicated, the bag limit for mule (black-tailed) deer is 2, one of which may be antlerless.

**Grouse:** The daily aggregate bag limit for sooty/dusky (blue), spruce and ruffed grouse is 10.

## **NOTICE TO HUNTERS**

- » Unless lawfully hunting or trapping, the discharge of firearms is prohibited:
  - Within 400 m of select roads in the Fraser Valley Regional District. For a map of the firearms restrictions visit <a href="http://www.fvrd.ca/assets/Government/Documents/NoShootingAreas.pdf">http://www.fvrd.ca/assets/Government/Documents/NoShootingAreas.pdf</a>.
  - Within the Squamish Valley, as described on Map B11.
  - Within portions of MU 2-19 (Chehalis) as described on Map B33.
- » No person shall use lead shot for any purpose when discharging a firearm on any dyke or on the water side (seaward or river side) of any dyke in the municipality of Delta, or on any foreshore dyke facing Mud Bay in the city of Surrey.
- » Fraser Valley Special Area Hunters should take note of the special licence area in the Fraser Valley (see Map B10). These special licences are available through Service BC, FrontCounter BC, participating vendors and online at www.gov.bc.ca/hunting.
- » No Hunting and No Shooting Areas: Hunters should be aware of these areas as outlined on page 10 and regional maps.
- » Burns Bog (MU 2-4) No Hunting or Trapping Area - no hunting or trapping in the Burns Bog Partnership Lands.
- » The discharge of rifles is prohibited on Keats Island (MU 2-16, east of Gibsons).
- » Bowen Island No Shooting Area (MU 2-16) - contact the Bowen Island Municipal Clerk (604-947-4255) for important information on municipal bylaws (including those for use of bows) that also cover this area.
- » Bowen Island No Hunting Area (MU 2-16) - within 150 m of any public highway, school building, school yard, public park.

- playground, church, workshop, place of business, dwelling house, or farm building.
- » Vancouver Harbour: The discharge of firearms is prohibited in Burrard Inlet east of a straight line drawn from Point Grey to Point Atkinson (Lighthouse Park).
- » A small population of white-tailed deer has become resident to the Herrling Island area (MU 2-3) near Hope, B.C. Hunters are reminded that there is no open season for white-tailed deer in this area.
- » Boundary Bay Wildlife Management Area (MU 2-4) is closed to snipe hunting. This includes all foreshore areas seaward of the dykes surrounding Boundary, Mud and Semiahmoo Bays.
- » Whistler Olympic Park No Hunting Area. Hunting is prohibited within the boundaries of Whistler Olympic Park.
- » Sea to Sky Hwy./Callaghan Road No Hunting and No Shooting Area within 400 m of the following road allowances:
  - Hwy 99 between the northern boundary of the District of Squamish and the southern boundary of the Resort Municipality of Whistler, and
  - Callaghan Road between the northwest corner of the Resort Municipality of Whistler and the gate at Whistler Olympic Park.

## **ACCESS RESTRICTIONS**

- » Information signs are posted, or gates are placed at the points for motor vehicle closures. These signs are for the benefit of hunters, but it is the hunters' responsibility to recognize closures whether a sign is in place or not. Contact local Ministry offices for details
- ★ Motor Vehicle Closed Area (See page 10): Apr 1 - June 15, unless otherwise indicated.

#### MU 2-4

★ Bert Brink Wildlife Management Area effective year-round.

## MU 2-6

- ★ beyond the bridge crossing at 50.5 mile of the Elaho G-Main Forest Service Road (FSR).
- ★ beyond the bridge crossing over Pikett Creek located at 30 miles on the Ashlu Creek North FSR.

#### MU 2-8

★ Pitt Addington Marsh - effective year-round

#### MU 2-9

★ beyond the bridge crossing over an unnamed creek located 5 km north of the bridge crossing over North Sloquet Creek on the North Sloquet Creek FSR.

#### MU 2-11

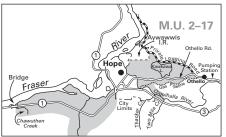
- ★ Lillooet South FSR west of the 2 km mark; Apr 1 - June 15, Sept 16 - Nov 30.
- ★ Birkenhead Lake FSR west of the junction with Branch 10 (at approx. 4 km); July 15 -Oct 31.
- ★ beyond the first bridge crossing over South Creek on the South Creek FSR
- ★ on the Salal Creek FSR beyond 3 km North of the junction of the Upper Lillooet North FSR and the Salal Creek FSR
- ★ in the Phelix Creek FSR beyond the junction of Phelix Creek FSR and the Blackwater Creek FSR
- ★ beyond the bridge crossing over Delilah Creek on the North Creek FSR
- ★ beyond the bridge crossing over Hotsprings Creek on the Meager Creek South FSR
- ★ beyond the gate located at 9 km on the Meager Creek North FSR
- ★ beyond the bridge crossing over Tenquille Creek on the Birkenhead FSR
- ★ prohibited year-round beyond the bridge crossing over the Ryan River located 8 km on the Ryan River FSR

Region 2 - Lower Mainland 27

SPECIES	MANAGEMENT UNIT	CLASS	SEASON DATES	BAG LIMIT
MULE DEER (Black-tailed)	2-2 to 2-4, 2-6 to 2-8, 2-13 to 2-15, 2-17 to 2-19	Bucks	Sept 10 - Dec 15	Refer to Regional Bag Limits on p. 27 and the Deer Bag Limits article on p. 14
	2-9 to 2-11	Bucks	Sept 10 - Nov 30	
	<b>♦</b> 2-5, 2-12	Bucks	Sept 10 - Nov 30	
	▲2-16	Bucks	Sept 10 - Dec 15	
	▲2-16	Antlerless	Nov 5 - Nov 20	
**Youth/Senior Only	**2-11	Antlerless	Sept 10 - Sept 30	
Youth Only	<b>▲</b> 2-16	Antlerless	Oct 21 - Oct 31	
Bow Only	▲2-2 to 2-19	Bucks	Sept 1 - Sept 9	
Bow Only	<b>▲</b> ★2-16	Bucks	Sept 1 - Dec 15	
Bow Only	<b>▲</b> ★2-16	Antlerless	Nov 5 - Dec 5	
Bow Only	<b>▲</b> ★2-16	Either Sex	Jan 1 - Jan 15	
Bow Only	*2-16	Either Sex	Dec 16 - Jan 15	
<ul> <li>Season applies to Bowen Island only</li> <li>Season applies to Texada Island only</li> <li>Restricted to hunters under the age of</li> <li>Season applies only to portions of MU</li> <li>unting or accessing private property</li> <li>** Restricted to hunters under the age</li> </ul>	r. if 18. U 2-11. See Maps B15 and B20. This area is almost entil of 18 and those 65 years of age or older.	rely privately owned property and hunters	are reminded to get permission before	
	leer bucks from September 10 to November 30 in M.U.s	2-5 and 2-12 is one	0 110 0 115	
MOUNTAIN GOAT	2-5		Sept 10 - Oct 15	
	*2-6		Sept 10 - Sept 30	1
★ See Map B9 ▲ See Maps B18, B1 Compulsory Inspection Required.	▲2-12 to 2-15		Sept 10 - Oct 31	
BLACK BEAR	2-2 to 2-19		Sept 10 - Nov 30	★2
	2-2 to 2-19		Apr 1 - June 15	
ow Only	2-2 to 2-19		Sept 1 - Sept 9	
The bag limit for black bears is two p	er license year (Apr 1 - Mar 31)			
/OLF	2-5, 2-6, 2-11 to 2-16		Sept 10 - Mar 31	3
	2-5, 2-6, 2-11 to 2-16		Apr 1 - June 15	
ompulsory Reporting required			·	
COYOTE	2-2 to 2-19		Sept 10 - June 15	NBL
RACCOON, SKUNK	2-2 to 2-19		Sept 1 - Mar 31	NBL
NOWSHOE HARE	2-5 to 2-19		Aug 1 - Apr 30	10 (Daily)
OBCAT	2-2 to 2-19		Nov 15 - Feb 15	1
ompulsory Reporting required				
COUGAR	2-2 to 2-19		Sept 10 - Mar 31	2
	2-2 to 2-19		Apr 1 - June 15	
	any cougar in its company. See Definitions section: co	ugar kitten. All cougars taken in Region 2	must be Compulsory Inspected.	
ROUSE: SOOTY (Blue), RUFFED	2-2 to 2-19		Sept 10 - Dec 15	10 (30)
SPRUCE			<b>.</b>	
Bow Only	2-2 to 2-19		Sept 1 - Sept 9	
, , , , , ,	ouse, the daily aggregate bag limit is 10; the aggregate	possession limit is 30.	0 110 0 15	
TARMIGAN	2-2, 2-3, 2-5 to 2-19		Sept 10 - Dec 15	5 (15)
low Only	2-2, 2-3, 2-5 to 2-19	0 : 0 0000 11 00 0000	Sept 1 - Sept 9	
PHEASANT (Cocks)	2-4, 2-8	Oct 8, 2022 - Nov 30, 2022	Oct 7, 2023 - Nov 30, 2023	2 (6)
BAND-TAILED PIGEONS	efore sunrise to one-half hour after sunset. 2-2 to 2-19		Sept 15 - Sept 30	5 (15)
RANT	2-4		Mar 1 - Mar 10	5 (15) 3 (9)
	2-4 2-2 to 2-19	Oct 0 2022   lon 22 2022		
COMMON SNIPE		Oct 8, 2022 - Jan 22, 2023	Oct 7, 2023 - Jan 21, 2024	10 (30)
oundary Bay Wildlife Management Are	2-2 to 2-19	Oct 8, 2022 - Jan 22, 2023	Oct 7, 2023 - Jan 21, 2024	10 (20)
Poundary Bay Wildlife Management Are		OCI 6, 2022 - Jan 22, 2023	OCt 7, 2023 - Jan 21, 2024	10 (30)
DUCKS	2-2 to 2-19	Oct 8, 2022 - Jan 22, 2023	Oct 7, 2023 - Jan 21, 2024	0 (24)
	1 Canvasbacks, 2 Goldeneye, and 2 Harlequin are in ef		Oct 7, 2023 - Jan 21, 2024	8 (24)
EESE: SNOW & ROSS'S	2-2, 2-3, 2-4 <b>▲</b> , 2-5 <b>▲</b> , 2-6 to 2-19	Oct 8, 2022 - Jan 3, 2023	Oct 7, 2023 - Jan 2, 2024	10 (30)★
LLUL. CHOII & NOOO	2-2, 2-3, 2-4 <b>A</b> , 2-5 <b>A</b> , 2-6 to 2-19  2-2, 2-3, 2-4 <b>A</b> , 2-5 <b>A</b> , 2-6 to 2-19	Feb 20, 2023 - Mar 10, 2023	Feb 21, 2024 - Mar 10, 2024	
The aggregate bag and possession l	imit for snow geese and Ross's geese in MUs 2-2, 2-3, o imit for snow geese and Ross's geese in MUs 2-4 and 2	and 2-6 to 2-19 is 10 (30), no more than 5 ( -5 is 15 (45), no more than 5 (15) may be R	15) may be Ross's geese. loss's geese.	F (1F)
GEESE: WHITE-FRONTED GEESE: CANADA & CACKLING	2-2 to 2-19	Oct 8, 2022 - Jan 22, 2023	Oct 7, 2023 - Jan 21, 2024	5 (15)
	2-2 to 2-19 2-2 to 2-19	Sept 3, 2022 - Sept 13, 1022	Sept 2, 2023 - Sept 12, 2023	10 (30)
ZZOZ. OMINIDA W GAORZINO		Oct 8, 2022 - Nov 20, 2022	Oct 7, 2023 - Nov 19, 2023	
				. (/
	2-2 to 2-19 2-2 to 2-19 2-2 to 2-19	Dec 17, 2022 - Jan 8, 2023 Feb 10, 2023 - Mar 10 2023	Dec 16, 2023 - Jan 7, 2024 Feb 11, 2024 - Mar 10, 2024	

Visit https://www.canada.ca/en/environment-climate-change/services/migratory-game-bird-hunting/regulations-provincial-territorial-summaries/british-columbia.html for further information on Migratory Game Bird regulations in B.C.

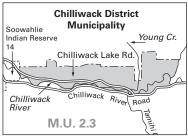
## **REGION 2 - LOWER MAINLAND**



Map B1 Hope - No Shooting Area (MUs 2-2 and 2-17).



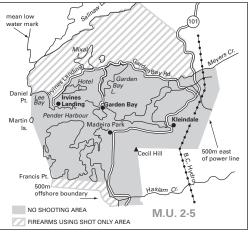
Map B2 Popkum - No Shooting Area (MU 2-3). l . \_\_ . M.U | 2–6



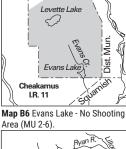
Map B3 Chilliwack Valley - Firearms Using Shot Only Area (MU 2-3).

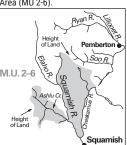


Map B4 Provincial Jail Camp No. 1 No Shooting Area (MU 2-3).

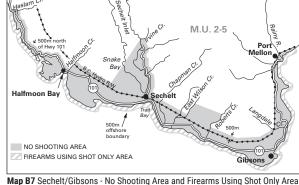


Map B5 Pender Harbour - No Shooting Area and Firearms Using Shot Only Area (MU 2-5).

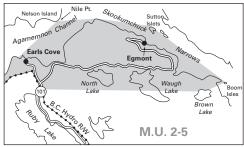




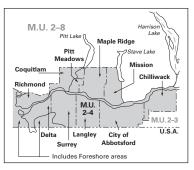
Map B9 Ashlu - Squamish Rivers Mountain Goat Closed Area (MU



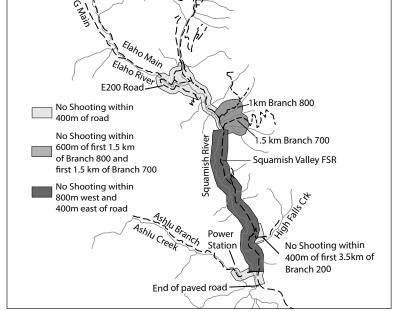
(MU 2-5).



Map B8 Waugh Lake/Skookumchuck - No Shooting Area (MU 2-5).



Map B10 Fraser Valley Special Licence Hunting Area (FVSLHA) (MUs 2-4, 2-8). All persons hunting within MU 2-4 and those portions of MU 2-8 within the corporate limits of the corporation of the district of Maple Ridge, the corporation of the district of Pitt Meadows, the district of Mission, the corporation of the district of Coquitlam are required to purchase a Fraser Valley Special Area Hunting Licence in addition to other Provincial licences and for hunting migratory game birds, the Migratory Bird Licence. \$1,000,000.00 Public Liability and Property Damage insurance is required.



Map B11 Squamish River Valley No Shooting Areas. Discharge of firearms for the purpose of hunting permitted (MU 2-6).

Region 2 - Lower Mainland 29



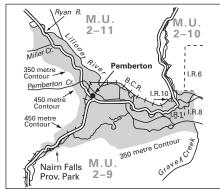
Map B12 Buntzen Lake - No Shooting Area (MU 2-8).



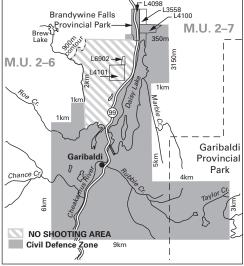
Map B13 Squamish - No Shooting Area (MU 2-8).



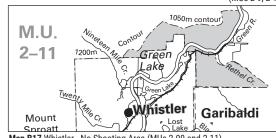
**Map B14** Lion's Bay - No Shooting Area (MU 2-8).



Map B15 Pemberton - Firearms Using Shot Only Area (MUs 2-9, 2-10, and 2-11).



Map B16 Garibaldi - No Shooting Area and Garibaldi Civil Defence Zone (MUs 2-6 and 2-7). This is a high risk slide area. Persons who hunt or trap in this area do so at their own risk.



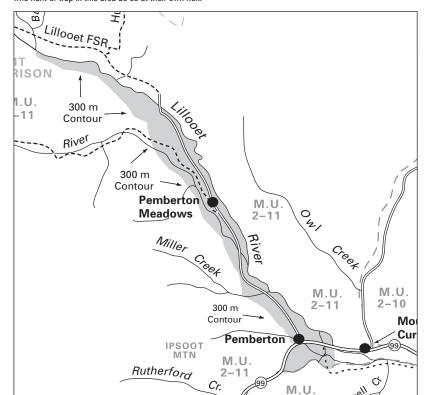
Map B17 Whistler - No Shooting Area (MUs 2-09 and 2-11).



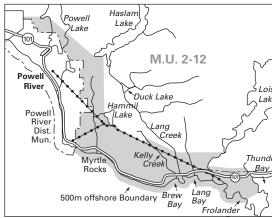
Map B18 Lois River Mountain Goat Closed Area (MU 2-12).



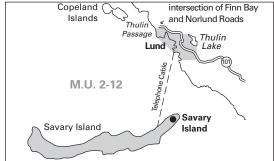
Map B19 Goat Island Mountain Goat Closed Area (MU 2-12).



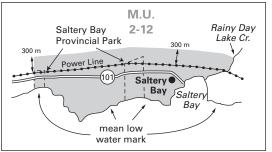
**Map B20** 2-11 Pemberton Agricultural Zone - Antlerless Mule Deer (black-tailed) Youth/Senior season applies to this area only. Hunt area is almost entirely private land, permission from landowner must be obtained prior to accessing land. See **Map B14** for Pemberton firearms restrictions.



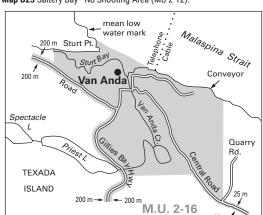
Map B21 Powell River Firearms Using Shot Only Area (MU 2-12).



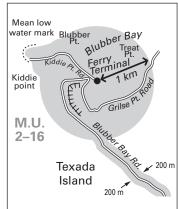
**Map B22** Lund - No Shooting Area and Savary Island Firearms Using Shot Only Area (MU 2-12).



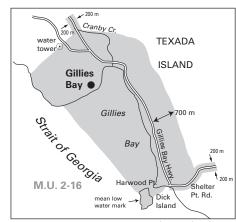
Map B23 Saltery Bay - No Shooting Area (MU 2-12).



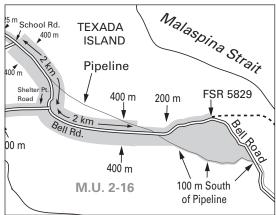
Map B26 Vananda - No Shooting Area (MU 2-16).



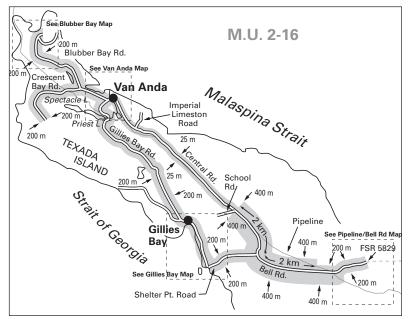
Map B24 Blubber Bay - No Shooting Area (MU 2-16).



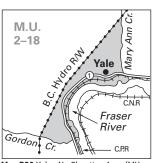
Map B25 Gillies Bay - No Shooting Area (MU 2-16).



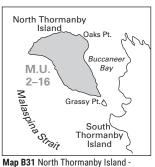
Map B27 Pipeline/Bell Road - No Shooting Area (MU 2-16).



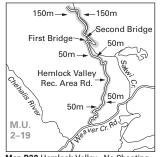
Map B28 Central Road/ Shelter Point Road - No Shooting Area (MU 2-16).



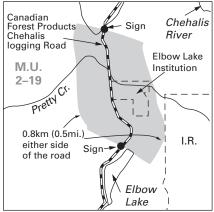
Map B30 Yale - No Shooting Area (MU



Map B31 North Thormanby Island -No Shooting or Hunting Area (MU 2-16).



Map B32 Hemlock Valley - No Shooting Area (MU 2-19).



Map B29 Elbow Lake - No Shooting Area (MU 2-19).



Map B33 Chehalis-Fleetwood No Shooting Area. Discharge of firearms for the purpose of hunting permitted (MU 2-19).

Region 2 – Lower Mainland 31