

Teardrop FSR Deactivation from junction of the Chief to the Junction of the Muskeg FSR



OVERVIEW

The Ministry of Forests (MOF) is working to deactivate a portion of the Teardrop Forest Service Road (FSR). The deactivation will start at the junction of the Teardrop and Chief FSR's and will go to just south of the junction of the Teardrop and Muskeg FSR's. The CN rail crossing will remain in place. The deactivated road will be placed into a selfmaintaining state to protect tributaries of the Salmon River and all other water bodies. Culverts and major structures will be removed to create natural drainage patterns and prevent harm to natural resource values. Access to areas around the deactivation will be by the Chief, Mossvale, and Muskeg FSR's and the Boot 500 rd. Access to Tureen Lake will be via ATV or hiking.

WORK DETAILS

MINISTRY CONTACT

MINISTRY CONTACT

District Engineering Officer Sean Baumann 250-570-0672

250-570-0672 Sean.baumann@gov.bc.ca Sean.baumann@gov.bc.ca

SCHEDULE The project is proposed to take place from June to October of 2025. Funding and availability of key personal

COORDINATING REGISTERED

PROFESSIONAL

Sean Baumann

IMPACTS ON ROAD USERS

dependent.

The Teardrop FSR will remain open to the Chief FSR to allow access to Prince George. Access to Bear Lake will be available via the Teardrop and Carrier FSR's and Boot 500 rd, or from Prince George via the Chief and Mossvale FSR's.

DEACTIVATION WORK OVERVIEW

Bridge structure removal 2 Major Culvert removal

Cross drain style excavation 5 Approximately

MAJOR WORK SITES

SALMON RIVER CROSSING (G5-474)

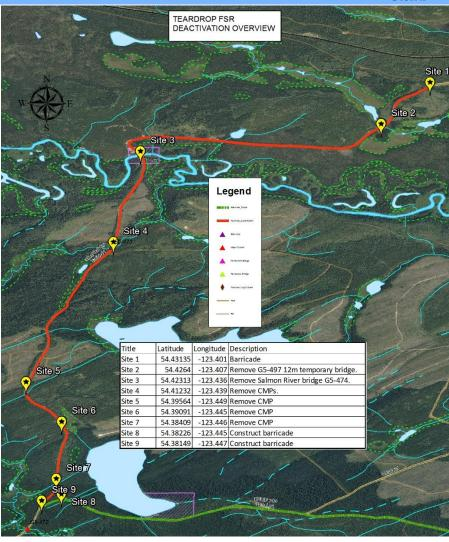
The Salmon River crossing is a 39m clear-span bridge and is located at 61.1 km on the Teardrop FSR (463.9km Posted). The stream provides suitable spawning habitat for sockeye salmon and other fish species.

UNNAMED CREEK (G5-473)


There is two 1800mm culverts on this site, which is located at 59.8 km on the Teardrop FSR (462.6km Posted). No fish testing has been undertaken for this unnamed stream, but it is presently assumed to be fish bearing.

UNNAMED CREEK (Temporary Bridge)

An Unnamed creek that flows between Teardrop Lake and Great Beaver Lake. The temporary bridge is located 56.4 km on the Teardrop FSR (455.8km Posted). No fish testing has been undertaken for this stream, but it is presently assumed to be fish bearing. No Photos available for Temporary Bridge.



Teardrop G5-474

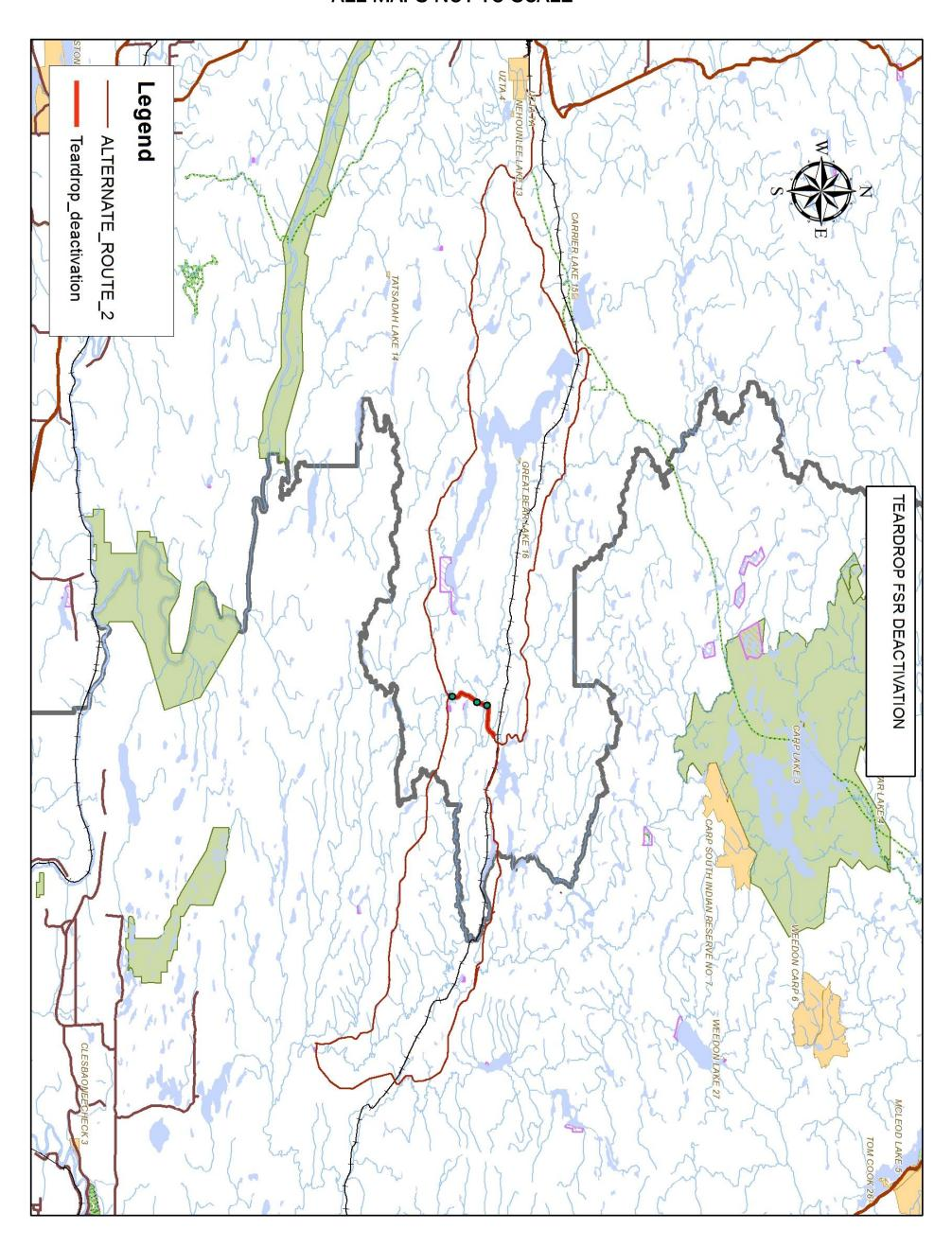


Teardrop G5-473



The Ministry of Forest, Stuart Nechako District request any feedback or concerns be provided in writing before March 17, 2024. Feedback can be emailed to Forests. Vanderhoof District Office@gov.bc.ca or mailed to P.O. Box 190 Vanderhoof, BC. VOJ 3AO. Written concerns can also be delivered by hand to 1560 Hwy 16 East, Vanderhoof, BC

ALL MAPS NOT TO SCALE



The Ministry of Forest, Stuart Nechako District request any feedback or concerns be provided in writing before March 17, 2024. Feedback can be emailed to Forests.VanderhoofDistrictOffice@gov.bc.ca or mailed to P.O. Box 190 Vanderhoof, BC. VOJ 3AO. Written concerns can also be delivered by hand to 1560 Hwy 16 East, Vanderhoof, BC