Impact of Biological Control on Two Knapweed Species in British Columbia

Don **Gayton**, FORREX & Val **Miller**, B.C. Ministry of Forests, Lands and Natural Resource Operations

Abstract

Diffuse and spotted knapweed (*Centaurea diffusa* Lam and *C. stoebe* L.) are two closely related invasives found in many parts of British Columbia's Southern Interior, causing substantial economic losses in rangelands. Beginning in 1970, the provincial government initiated a long-term biological control effort against the knapweeds, introducing 10 different insect agents from 1970 to 1987. In an effort to evaluate the efficacy of the program, archival (1983–2008) data was amassed from 19 vegetation monitoring sites that contained knapweed. In 2010, these sites were relocated and re-monitored and cover values were analyzed. Diffuse knapweed showed significant declines at 14 of 15 sites; spotted knapweed declined at three of four sites. Possible alternative explanations for the decline are discussed. Evidence strongly points to a suite of biocontrol agents (seed feeders and root feeders) as the primary drivers of knapweed decline in British Columbia's Southern Interior.

KEYWORDS: biological control; British Columbia; Centaurea; knapweed; monitoring

Introduction

Diffuse knapweed (*Centaurea diffusa* Lam.) and spotted knapweed (*Centaurea stoebe* L.) are two introduced, closely related invasive forbs. These species are most common in the northwestern United States and in western Canada. *Centaurea stoebe* (also referred to as *C. maculosa* Lam. and *C. biebersteinii* DC) is particularly widespread, reported in 45 US states and all provinces of Canada (Marshall 2004; Zouhar 2001). The drought-tolerant *C. diffusa* has an altitudinal range of 150–900 m, whereas *C. stoebe* favours mesic sites and is found from sea level up to 1200 m (Watson & Renney 1974). Isolated *C. stoebe* populations are now found as high as 1700 m (B.C. Ministry of Forests, Lands and Natural Resource Operations 2012). Both species are tap-rooted, insect-pollinated, biennials or short-lived perennials. A single plant can produce as many as 900 seeds, which remain viable for up to 7 years. Infested areas can have soil banks of up to 40 000 seeds per square metre (Watson & Renney 1974; Davis et al. 1993; Sheley & Jacobs 1998). Seedlings form ground-oriented rosettes; bolted plants have either a single stem (*C. diffusa*) or multiple stems (*C. stoebe*).

In British Columbia, both knapweeds are found in the dry valleys and plateaus of the Southern Interior, primarily in the Bunchgrass, Ponderosa Pine, and dry phases of the Interior Douglas-fir biogeoclimatic zones. Typical habitat for *C. diffusa* is semi-arid native

Gayton, D., & V. Miller. 2012. Impact of biological control on two knapweed species in British Columbia. *Journal of Ecosystems and Management 13*(3):1–14. Published by FORREX Forum for Research and Extension in Natural Resources. http://jem.forrex.org/index.php/jem/article/viewFile/136/472 JEM Vol 13, No 3

JOURNAL OF Ecosystems & Management bunchgrass rangeland and adjacent open ponderosa pine woodland. Both of these vegetation types support high biodiversity, as well as concentrations of species at risk, and both face other threats from land conversion, fire suppression, and overgrazing (Austin et al. 2008). *Centaurea stoebe* extends into the Interior Cedar-Hemlock and Montane Spruce biogeoclimatic zones, typically along forest roads and in cutblocks and can negatively affect regenerating tree seedlings (Powell et al. 1997). IMPACT OF BIOLOGICAL CONTROL ON TWO KNAPWEED SPECIES IN BRITISH COLUMBIA

Gayton & Miller

The provincial Invasive Alien Plant Database shows current *C. diffusa* distribution extending northward to around Williams Lake (52°7' latitude) and *C. stoebe* reaching to Fort St. John (56°10' latitude), with isolated populations at the Yukon border (B.C. Ministry of Forests, Lands and Natural Resource Operations 2012; see Figure 1). The first North American report of *C. stoebe* was by Macoun in Victoria, B.C., in 1893 (Groh 1943). *Centaurea diffusa* was first reported in Grand Forks, B.C., in 1925¹ and subsequently in the Okanagan Valley in the late 1930s (Groh 1943). Starting in the 1970s, both species began a period of rapid expansion in British Columbia and the US Pacific Northwest (Sheley & Jacobs 1998; Newman et al. 2011).

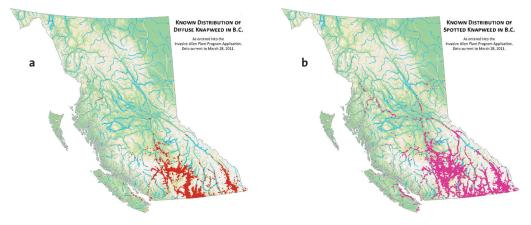


Figure 1: Distribution of (a) *Centaurea diffusa* and (b) *C. stoebe* in British Columbia (B.C. Ministry of Forests, Lands and Natural Resource Operations 2012).

The impact of the knapweeds is both ecological and economic. Ortega and Pearson (2005) characterized *C. stoebe* as a "strong invader" in the rangelands of western Montana. Although both knapweed species typically invade after soil disturbance, wildfire, or overgrazing, they can also invade pristine native habitats (Tyser & Kay 1988; Ferguson et al. 2007; Duncan et al. 2011). Researchers have found greater surface water runoff and increased sediment loading in areas affected by *C. stoebe* (Lacey et al. 1989). Neither species is preferred forage for wild or domestic ungulates, but immature plants will be grazed when more desirable forage is in short supply. Watson and Renney (1974), working in the British Columbia Interior, found a negative correlation between knapweed biomass and available livestock forage. They also found that palatable forage underneath a knapweed canopy was poorly utilized.

Economic damage caused by knapweed in the United States has been well reported elsewhere (Griffith & Lacey 1991; Hirsch & Leitch 1996). In British Columbia, Frid et al. (2009) estimated cumulative economic losses at \$20 million (for *C. diffusa* only) based on a 43% loss of forage production, soil erosional losses, and loss of recreational values in infested rangelands. Both species are on the province's noxious weed list.² Traditional weed control methods (i.e., herbicide application, mowing, burning, reseeding, etc.) have had very limited success in controlling knapweeds (Sheley & Jacobs 1998).

JEM

JOURNAL OF

Ecosystems & Management

Vol 13, No 3

Biological control

Following a successful biocontrol initiative against St. John's-wort (*Hypericum perforatum* L.) in the early 1950s, the provincial government began an aggressive campaign against the knapweeds. They opted for the "classical" approach, searching for insect agents that would self-perpetuate, self-distribute, and create a long-term balance between insect and weed (Powell et al. 1994). The first knapweed agent releases (*Urophora affinis* and *U. quadrifasciata*), small flies whose larvae feed on developing seeds, attack both knapweed species. Later releases included beetle and moth species, some of which feed on knapweed roots (Bourchier et al. 2002; De Clerck-Floate & Carcamo 2011). Early releases were concentrated in the West Kootenay, Boundary, and Kamloops areas, with subsequent propagation and redistribution as the insect habitat preferences became known. With the exception of *Chaetorellia acrolophi*, *Pelochrista medullana*, and *Pterolonche inspersa*, all other knapweed bioagents have now established self-perpetuating populations (see Table 1).

Insect	Туре	Host knapweed (C. <i>diffusa</i> or <i>C. stoebe</i>)	Year of introduction	Year of first operational redistribution			
Seed feeders:							
Urophora affinis	Fly	Both	1970	1977			
Urophora quadrifasciata	Fly	Both	1972	1977			
Chaetorellia acrolophi	Fly	C. stoebe	1991	Not operational yet			
Metzneria paucipunctella	Moth	C. stoebe	1981	Not operational yet			
Larinus minutus	Beetle	C. stoebe	1991	1994			
Larinus obtusus	Beetle	Both: prefers C. stoebe	1992	1999			
Root feeders:							
Sphenoptera jugoslavica	Beetle	Mainly C. diffusa	1976	1985			
Agapeta zoegana	Moth	Both: prefers C. stoebe	1982	1992			
Pelochrista medullana	Moth	Both: prefers C. diffusa	1982	Not operational yet			
Pterolonche inspersa	Moth	Both: prefers C. diffusa	1986	Not operational yet			
Cyphocleonus achates	Beetle	Both: prefers C. stoebe	1987	1992			

Table 1: Knapweed biocontrol insects and year of first successful operational releases

Over the past few years, there have been numerous field reports of observed declines in knapweed populations in the province's Interior. We undertook the project reported here to provide program managers with objective answers to the following questions.

- 1. Are knapweed populations declining?
- 2. If populations are declining, what are the possible causes for the decline?

Comparing historical and contemporary vegetation cover data is one of several tools for assessing biocontrol impacts (Morin et al. 2009). Visual assessment of vegetation cover values is a commonly used technique for detecting changes in species dominance in herbaceous plant communities (Daubenmire 1959; Elzinga et al. 1998). Thus, we undertook a broad-scale, metadata survey of previously documented knapweed sites to answer the first question. IMPACT OF BIOLOGICAL CONTROL ON TWO KNAPWEED SPECIES IN BRITISH COLUMBIA

Gayton & Miller

3



.

Methods

A large number of existing provincial government vegetation data records were scanned. Previous analysis (Gayton 2004) directed us to several areas close to the United States border as invasive plant hotspots. We were fortunate in locating archival data sets for 19 different sites, all of which listed either *C. diffusa* or *C. stoebe*. The data sets were either from weed monitoring or livestock grazing impact studies; all sites were located on Crown land. For the knapweed-positive sites that had not been re-monitored recently, a further sort was done to determine whether:

- 1. the monitoring transects could be relocated, and
- 2. the monitoring methodology was sufficiently explicit to allow precise re-monitoring.

This latter set of "historical sites" were relocated and re-monitored. These sites had been originally monitored using different variants (foliar and canopy cover; 6-class and 7-class) of the Daubenmire frame methodology (Daubenmire 1959). These were re-monitored with a Daubenmire frame, using the currently preferred method of estimating foliar values to the percent. Re-monitoring cover value averages were compared against cover class midpoints from the archival data. For the sites that were originally monitored using canopy cover, foliar cover re-monitoring values were multiplied by a factor of four to make the

data equivalent. One site was originally monitored using the point-intercept method, and so this method was also used for the re-monitoring. The number of observations per site varied from 25 to 100, ranged along 1–5 separate transects. The minimum number of repeat monitoring events was two, the maximum six, with an average of three monitoring events per site. The earliest monitoring event was 1983; the latest occurred in 2010. Site locations are shown in Figure 2, and individual site descriptions and data are tabulated in the appendix at the end of this article. Raw data was located for 13 of the 19 sites, so variances were calculated for those.

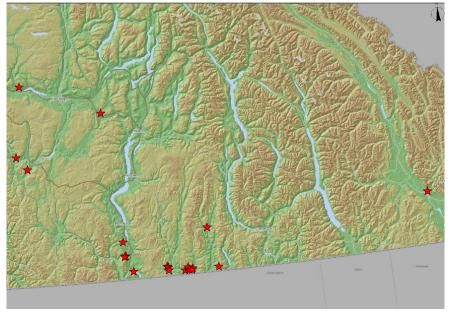


Figure 2: Location of knapweed study sites.

The sites were located in the Thompson, Salmon, Nicola, Okanagan, Kettle, and Kootenay river valleys, between 355 and 1010 m, with an average elevation of 700 m, and lying within the Bunchgrass and dry phases of the Ponderosa Pine and Interior Douglasfir biogeoclimatic zones. These were primarily grassland sites, mid-seral examples of the Pacific Northwest Bunchgrass type (Daubenmire 1988) of which these areas form a northern extension. Typical dominant native grasses were *Pseudoroegneria spicata* (Pursh) A. Löve, *Achnatherum occidentale* (Thurber) Barkw., and *Hesperostipa comata* (Trin. & Rupr.) Barkw.; leading introduced species were *Bromus tectorum* L, *Bromus japonicus* (Thunb.), *Poa pratensis* L., and *Potentilla recta* L.

Livestock grazing is a potential factor in knapweed population dynamics, so the grazing status for each site was noted. The eight Range Reference Area (RRA) sites consisted IMPACT OF BIOLOGICAL CONTROL ON TWO KNAPWEED SPECIES IN BRITISH COLUMBIA

Gayton & Miller



of 1 ha grazing exclosures with an adjacent grazed control; grazing ceased in the "ungrazed" RRA treatments the year prior to first monitoring. Adjacent grazed and ungrazed treatments were considered as separate sites. IMPACT OF BIOLOGICAL CONTROL ON TWO KNAPWEED SPECIES IN BRITISH COLUMBIA

Results and discussion

Diffuse knapweed cover declined in 14 of 15 sites; at 11 of the 14 sites no plants were found on the transects at the last monitoring event (see Figure 3). The single exception was Pickering Hills RRA (graph reference "9" in the Appendix), but knapweed presence at this site was minimal, with cover values never exceeding 3% in the five separate monitoring years. At Johnstone Creek Weed Transects (graph reference "2" in the Appendix), cover values declined but were still at 25% in 2010. This site is immediately adjacent to a highway and

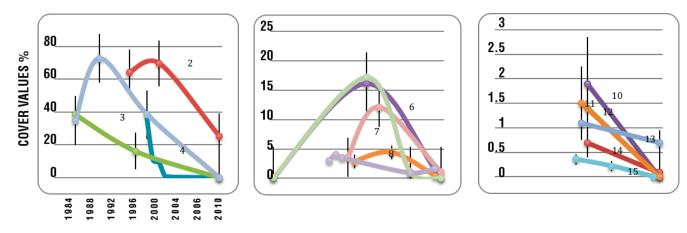


Figure 3: Time course of cover values for 15 C. diffusa sites. Note different Y-axis scales. Numbers refer to graph site references listed in the appendix.

an access road, and the persistence of knapweed there may be the result of periodic vehicular disturbances. Spotted knapweed cover values declined at three of four sites (see Figure 4). The persistent population at Westwold Station (graph reference "b" in the Appendix) may be due to the slightly cooler and wetter conditions, high levels of livestock disturbance, later insect release dates, or a combination of these factors. In spite of small individual sample sizes and variable data, a composite downward cover value trend is apparent for both species.

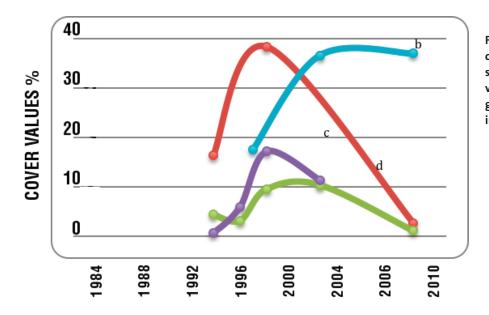


Figure 4: Time course of cover values for four C. stoebe sites. Summary values only. Letters refer to graph site references listed in the appendix.



5

Gayton & Miller

The possible proximal causes for the knapweed decline (the second research question) are:

- hand pulling or herbicide use,
- changed weather patterns,
- altered grazing regimes resulting in a more competitive native plant community, and (or)
- the impact of biocontrol agents.

The wide dispersion of knapweed biocontrol agents renders a comparison with a non-attacked control site impossible; thus we must examine the alternative explanations. Spraying and hand pulling of knapweeds was ongoing during the period studied; however, it was confined to new and peripheral infestations along roadsides. Insect biocontrol monitoring and release sites, as well as range reference areas, were specifically excluded from the spraying and hand-pulling program.

Weather is a possible driver of knapweed decline. To test correlations with changing weather patterns, *C. diffusa* cover trends from a group of sites clustered around Midway, B.C., were visually compared with mean annual precipitation and growing season degree-day data from this community (Wang et al. 2009; see Figure 5). Precipitation trended downward and degree-days upward during the period studied, increasing stress on the entire plant community. However, the 1999–2003 period showed a reversed trend toward warmer, drier conditions, but no corresponding increase in knapweed cover was detected. The warmest and driest years for the Midway

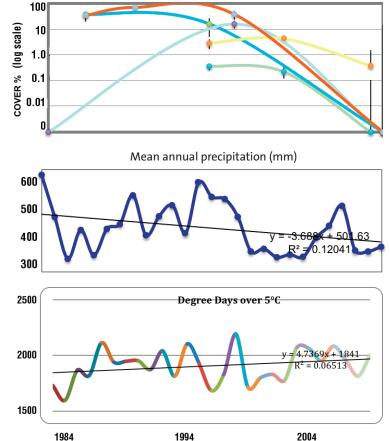


Figure 5: Comparison of mean annual precipitation, degree days, and knapweed cover values, Midway B.C., 1983–2010. Trendlines for weather values are linear.

sites during the period of analysis are still well within the climatic ranges for *C. diffusa*infested rangelands as cited by Watson & Renney (1974) (see Table 2). In addition, the geographical ranges of both knapweeds extend southward into regions both warmer and drier than the British Columbia Interior (U.S. Department of Agriculture 2011).

Table 2: Comparison of kn	apweed climate	parameters a	as per	Watson
& Renney (1974) with values	from Midway, B.C	., 1983–2009		

Climatic range of knapweed infest	6	
Mean annual precipitation	Mean annual temperature	\$
241–417 mm	7.2–9.4°C	······
Driest and warmest years	JEM Vol 13, No 3	
(1985) 345 mm	(1998) 8.8℃	JOURNAL OF Ecosystems & Management

IMPACT OF BIOLOGICAL CONTROL ON TWO KNAPWEED SPECIES IN BRITISH COLUMBIA

Gayton & Miller

Drought stress has been identified as a source of seedling mortality in *C. diffusa* (Myers & Berube 1983; Powell 1990); however, Powell (1990) demonstrated that a majority of the established rosettes that died during midsummer drought also showed signs of attack by *S. jugoslavica*. Corn et al. (2007) grew *C. stoebe* in field trials under different soil moisture regimes. These trials revealed that both total plant biomass and plant height were relatively insensitive to moisture deficit but were negatively affected by the presence of biocontrol agent *Cyphocleonus achates*. Story et al. (2006) monitored *C. stoebe* in western Montana from 1993 to 2004, during which time plant density declined significantly, despite above-average precipitation in 7 years of the study. Broenniman et al. (2007) also demonstrated that *C. stoebe* is capable of niche shifts, enabling it to adapt to drier, warmer North American environments. Blumenthal et al. (2008) analyzed the effects of moisture on *C. stoebe* seeded into experimental plots of established native rangeland. Establishment was favoured more by added winter snowfall than by added summer irrigation.

IMPACT OF BIOLOGICAL CONTROL ON TWO KNAPWEED SPECIES IN BRITISH COLUMBIA

Gayton & Miller

Alien species invasion into rangelands is affected both by livestock and wildlife

through preferential grazing on the native plant community, animal transport, and soil disturbance. Vigorous native plant communities can impose competitive stresses on invasive plant populations (Maron & Marler 2007), and plant vigour is affected by grazing by livestock and wildlife. Crown grazing management improved through the 1970s and 1980s, with cross-fencing, pasture rotations, and water developments. These activities could, after a lag period, be responsible for enhanced range condition and resulting knapweed suppression. Our metadata analysis fortunately included three adjacent grazed/ungrazed comparison sites. All three are subject to permitted livestock grazing plus deer use; the Johnstone Creek and Murray Gulch sites are also subject to elk grazing. The Fairview Meadow and Johnstone Creek ungrazed treatments excluded livestock only; the Murray Gulch RRA ungrazed site excluded all ungulates. Livestock stocking rates and rotations did not change significantly at any of the sites during the period of analysis. Based on these grazed/ungrazed comparisons, grazing appeared to retard but not eliminate the downward C. diffusa trend (see Figure 6).

Based on the above information, weather and grazing may have indirect effects but do not appear to be the primary drivers of the observed knapweed decline. This conclusion mirrors that of the more in-depth study conducted by Newman et al. (2011) in the Kamloops area.

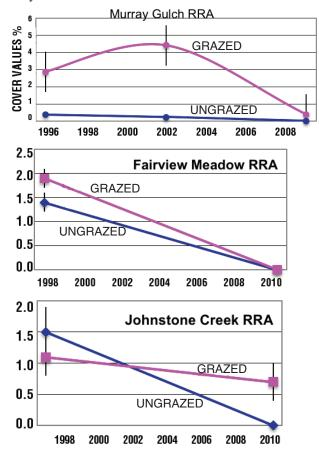
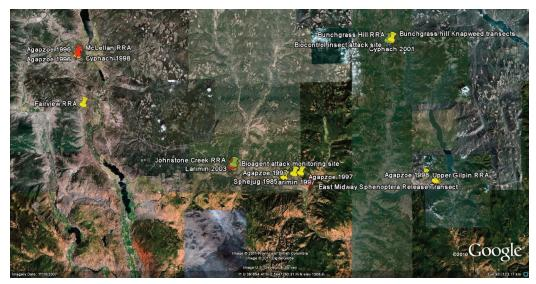


Figure 6: Diffuse knapweed cover values in adjacent grazed and ungrazed sites. Note different cover value and time scales.

Biocontrol impacts on knapweed

In this study, we were able to secure a limited amount of relevant biocontrol agent attack monitoring data that was collected close (< 500 m) to two of the knapweed monitoring sites (see Figure 7). Johnstone Creek and East Midway showed increasing insect attack rates in the years leading up to the period of knapweed decline; attack rates in East Midway declined simultaneous with reductions in knapweed cover (Table 3).





IMPACT OF BIOLOGICAL CONTROL ON TWO KNAPWEED SPECIES IN BRITISH COLUMBIA

Gayton & Miller

Figure 7: Biocontrol agent attack monitoring data: yellow pins – bioagent release sites; red pins – knapweed cover monitoring sites; green pins – insect attack monitoring sites.

Site	Year of first release	Year (% attack)	Year (% attack)	Year (% attack)	
Johnstone Creek	1986	1987 (0)	1990 (63)	_	
West Midway	1985	1987 (10)	1990 (35)	2010 (no knapweed)	
East Midway	1985	1988 (98)	1990 (41)	2010 (no knapweed)	

Table 3: Years of S. jugoslavica release and rates of attack

Several existing studies link insect biocontrol agents to knapweed decline (see, for example, Figure 8). In field cage treatments in the south Okanagan, Myers et al. (2009) showed decreased numbers of seedlings, rosettes, and bolted *C. diffusa* plants in cages with *Larinus*

minutus added, compared to both caged and uncaged controls. They also reported a decline in C. diffusa flowering stems at three of four Southern Interior sites between 1978 and 2009. Stephens et al. (2009) reported annual declines in *C. diffusa* cover in the White Lake Basin (south Okanagan). Five different knapweed biocontrol insects were either seen or known to have been released in the Basin, beginning in the 1970s. Story et al. (2006) monitored spotted knapweed plant density over an 11-year period (1993-2004) at two sites in western Montana where Cyphocleonus achates was released. Spotted knapweed density declined significantly over time at both sites (99 and 77%, respectively), after C. achates numbers increased at both sites. Corn et al. (2006) found increasing mortality in C. stoebe with increasing numbers of C. achates in experimental plots.






Figure 8: Repeat photographs of Coldwater (Merritt area) *C. stoebe* monitoring site. Top photo taken 1994; bottom photo in 2008.



Conclusions

The preponderance of descriptive evidence in this study points to the biocontrol program as the most plausible explanation for a decline in *C. diffusa* and *C. stoebe* cover values at representative sites in British Columbia's Southern Interior, a conclusion supported by the studies cited above. We think a key turning point was the release and dispersal of root-feeding insects in the 1990s. The additive effect of root feeders combined with seed feeders offers a plausible explanation for the rapid knapweed collapse, and conforms to the logic of the cumulative stress hypothesis of Knochel et al. (2010). *Centaurea diffusa* appears to be more susceptible to current biocontrol agents than *C. stoebe*, but there was not enough data for a full comparison.

Frid et al. (2009) estimated the return on biocontrol investment for *C. diffusa* in British Columbia at \$17 for each dollar spent. In addition to the economic value of lowelevation bunchgrass and open ponderosa pine ecosystem types in the province's Southern Interior, these ecosystems support very high biodiversity and concentrations of species at risk (Austin et al. 2008). Even though direct negative impacts of invasive plants on biodiversity and species at risk are difficult to prove (Davis 2003), we should invoke the precautionary principle and assume the knapweeds and other invasive plant species have negative ecological impacts on these biodiverse, spatially limited ecosystems, and continue the use of biological control as a component of a proactive, integrated invasive plant control effort.

Notes

- 1. *Weed Control Act,* Weed Control Regulation. B.C. Reg. 66/85. http://www.bclaws.ca/EPLibraries /bclaws_new/document/ID/freeside/10_66_85 (Accessed May 2012).
- University of British Columbia Herbarium. *Centaurea diffusa*, Accession No. V9889. University of British Columbia, Department of Botany, Beaty Biodiversity Museum, Vancouver, B.C. http://herbie.zoology .ubc.ca/~botany/herbarium/details.php?db=vwsp.fp7&layout=vwsp_web_details&recid=40214 &ass_num=V9889 (Accessed May 2012).

References

- Austin, M.A., D. Buffet, D. Nicholson, G. Scudder, & V. Stevens (editors). 2008. Taking nature's pulse: The status of biodiversity in British Columbia. Biodiversity BC, Victoria B.C. http://www.biodiversitybc .org/assets/pressReleases/BBC_StatusReport_Web_final.pdf (Accessed May 2012).
- B.C. Ministry of Forests, Lands and Natural Resource Operations. 2012. Invasive Alien Plant Program Application [web site]. http://www.for.gov.bc.ca/hra/plants/application.htm (Accessed May 2012).
- Blumenthal, D., R.A. Chimner, J.M. Welker, & J.A. Morgan. 2008. Increased snow facilitates plant invasion in mixedgrass prairie. New Phytologist 179:440–448.
- Bourchier, R., K. Mortenson, & M. Crowe. 2002. Centaurea diffusa Lamarck, diffuse knapweed, and Centaurea maculosa Lamarck, spotted knapweed (Asteraceae). In: Biological Control Programmes in Canada, 1981–2000. P.G. Mason & J.T. Huber (editors). CABI Publishing, Wallingford, UK. pp. 302–313.
- Broenniman, O., U. Treier, H. Muller-Scharer, W. Thuiller, A. Peterson, & A. Guisan. 2007. Evidence of climatic shift during biological invasion. Ecology Letters 10:701–709.
- Corn, J., J. Story, & L. White. 2006. Impacts of the biological control agent *Cyphocleonus achates* on spotted knapweed, *Centaurea maculosa*, in experimental plots. Biological Control 37:75–81.

_____. 2007. Effect of summer drought relief on the impact of the root weevil *Cyphocleonus achates* on spotted knapweed. Environmental Entomology 36(4):858–863.

Daubenmire, R.F. 1959. Canopy coverage method of vegetation analysis. Northwest Science 33:43–64.

_. 1988. Steppe vegetation of Washington. Washington State University, Pullman, Wash.

- Davis, M. 2003. Biotic globalization: Does competition from introduced species threaten biodiversity? Bioscience 53(5):481–489.
- Davis, E., P. Kay, T. Chicoine, & C. Lacey. 1993. Persistence of spotted knapweed (*Centaurea maculosa*) seed in soil. Weed Science 41:57–61.

IMPACT OF BIOLOGICAL CONTROL ON TWO KNAPWEED SPECIES IN BRITISH COLUMBIA

Gayton & Miller

JEM Vol 13, No 3 JOURNAL OF Ecosystems & Management

.

- De Clerck-Floate, R., & H. Carcamo. 2011. Biocontrol arthropods: New denizens of Canada's grassland agroecosystems. In: Arthropods of Canadian grasslands: Inhabitants of a changing landscape. Volume 2. R. De Clerck-Floate (editor). Biological Survey of Canada, Ottawa, Ont. Biological Survey of Canada Monograph Series No. 4, pp. 291–321. http://www.biology.ualberta.ca/bsc/english /grasslandbook2/Chapter12 ACGv2.pdf (Accessed May 2012).
- Duncan, C., J. Story, & R. Sheley. 2011. Biology, ecology and management of Montana knapweeds. Montana State University Extension, Missoula, Mont. http://msuextension.org/publications /AgandNaturalResources/EB0204.pdf (accessed May 2012).
- Elzinga, C., D. Salzer, & J. Willoughby. 1998. Measuring and monitoring plant populations. Bureau of Land Management, Denver, Colo. BLM Technical Reference 1730-1. http://www.blm.gov/nstc /library/pdf/MeasAndMon.pdf (Accessed May 2012).
- Ferguson, D.E., C. Craig, & K. Schneider. 2007. Spotted knapweed (*Centaurea biebersteinii* DC) response to forest wildfires on the Bitterroot National Forest, Montana. Northwest Science 81(2):138–146.
- Frid, L., D. Knowler, C. Murray, J. Myers, & L. Scott. 2009. Economic impacts of invasive plants in British Columbia. Invasive Plant Council of British Columbia, Williams Lake, B.C. Technical Report No. 12. http://www.bcinvasiveplants.com/iscbc/images/stories/documents/reports/Report12_Econ Impacts.pdf (Accessed May 2012).
- Gayton, D. 2004. Native and nonnative plant species in grazed grasslands of British Columbia's southern interior. BC Journal of Ecosystems and Management 5(1):51–59. http://www.forrex.org /sites/default/files/publications/jem archive/ISS25/vol5 no1 art6.pdf (Accessed May 2012).
- Griffith D., & J. Lacey. 1991. Economic evaluation of spotted knapweed (*Centaurea maculosa*) control using picloram. Journal of Range Management 44(1):43–47.
- Groh, H. 1943. Canadian weed survey. 2nd annual report. Canada Department of Agriculture, Ottawa, Ont.
- Hirsch, S., & J. Leitch. 1996. The impact of knapweed on Montana's economy. North Dakota State University, Agriculture Experiment Station, Fargo, N. Dak. Agricultural Economics Report No. 365. http://www.mtweed.org/library/wp-content/uploads/2009/10/impact-of-knapweed-mteconomy.pdf (Accessed May 2012).
- Knochel, D., N. Monson, & T. Seastedt. 2010. Additive effects of aboveground and belowground herbivores on the dominance of spotted knapweed (*Centaurea stoebe*). Oecologia 164:701–712.
- Lacey, J., C. Marlow, & J. Lane. 1989. Influence of spotted knapweed (*Centaurea maculosa*) on surface runoff and sediment yield. Weed Technology 3(4):627–631.
- Maron, J., & M. Marler. 2007. Native plant diversity resists invasion at both low and high resource levels. Ecology 88(10):2651–2661.
- Marshall, J. 2004. Biological control and ecological impacts of spotted knapweed (*Centaurea maculosa*) in the Upper Peninsula of Michigan. MSc thesis, Michigan Technological University, Houghton, Mich. http://users.ipfw.edu/marshalj/jmarshall/Marshall_Thesis.pdf (Accessed May 2012).
- Morin, L., A. Reid, N. Sims-Chilton, N. Buckley, W. Dhileepan, & K. Hastwell. 2009. Review of approaches to evaluate the effectiveness of weed biological control agents. Biological Control 51:1–15.
- Myers, J.H., & D.E. Berube. 1983. Diffuse knapweed invasion into rangeland in the dry interior of British Columbia. Canadian Journal of Plant Science 63:981–987.
- Myers J., C. Jackson, H. Quinn, S. White, & J. Cory. 2009. Successful biological control of diffuse knapweed, *Centaurea diffusa*, in British Columbia, Canada. Biological Control 50:66–72.
- Newman, R.F., S. Turner, B.M. Wallace, & S. Ceselli. 2011. The decline of diffuse knapweed in British Columbia. B.C. Ministry of Forests and Range, Forest Science Program, Victoria, B.C. Technical Report No. 065. http://www.for.gov.bc.ca/hfd/pubs/Docs/Tr/Tr065.pdf (Accessed May 2012).
- Ortega, Y., & D. Pearson. 2005. Weak vs. strong invaders of natural plant communities: Assessing invisibility and impact. Ecological Applications 15(2):651–661.
- Powell, G., A. Sturko, B. Wikeem, & P. Harris. 1997. Knapweed growth and effect on conifers in a montane forest. Canadian Journal of Forest Research 27:1427–1433.
- Powell, G.W., A. Sturko, B.M. Wikeem, & P. Harris. 1994. Field guide to the biological control of weeds in British Columbia. B.C. Ministry of Forests, Victoria, B.C. Land Management Handbook No. 27. http://www.for.gov.bc.ca/hfd/pubs/docs/Lmh/Lmh27.pdf (Accessed May 2012).
- Powell, R. 1990. The role of spatial pattern in the population biology of *Centaurea diffusa*. Journal of Ecology 78(2):374–388.
- Sheley, R., & J. Jacobs. 1998. Distribution, biology and management of diffuse knapweed (*Centaurea diffusa*) and spotted knapweed (*Centaurea maculosa*). Weed Technology 12:353–362.
- Stephens, A., P. Krannitz, & J. Myers. 2009. Plant community changes after the reduction of an invasive rangeland weed, diffuse knapweed, *Centaurea diffusa*. Biological Control 51:140–146.

IMPACT OF BIOLOGICAL CONTROL ON TWO KNAPWEED SPECIES IN BRITISH COLUMBIA

Gayton & Miller



- Story J., N. Callan, J. Corn, & L. White. 2006. Decline of spotted knapweed density at two sites in Western Montana with large populations of the introduced root weevil, *Cyphocleonus achates* (Fahreus). Biological Control 12:227–233.
- Tyser, R., & C. Kay. 1988. Spotted knapweed in natural area fescue grasslands: An ecological assessment. Northwest Science 62(4):151–160.
- U.S. Department of Agriculture. 2011. PLANTS database. Natural Resources Conservation Service, Washington, D.C. http://www.plants.usda.gov/java/ (Accessed May 2012).
- Wang, T., A. Hamann, & D. Spittlehouse. 2009. ClimateWNA [online version]. University of British Columbia, Department of Forest Sciences, Centre for Forest Conservation Genetics, Vancouver, B.C. http://www.genetics.forestry.ubc.ca/cfcg/ClimateWNA_web/ (Accessed May 2012).
- Watson, A., & J. Renney. 1974. The biology of Canadian weeds. 6. *Centaurea diffusa* and *C. maculosa*. Canadian Journal of Plant Science 54:687–701.
- Zouhar, K. 2001. *Centaurea maculosa*. In: Fire Effects Information System [Online]. U.S. Department of Agriculture, Forest Service, Rocky Mountain Research Station, Fire Sciences Laboratory (Producer). http://www.fs.fed.us/database/feis/plants/forb/cenmac/all.html (Accessed June 2012).

IMPACT OF BIOLOGICAL CONTROL ON TWO KNAPWEED SPECIES IN BRITISH COLUMBIA

Gayton & Miller



Gayton & Miller

Appendix: Site description and data for knapweed study sites

Location/species/ site description ^a	Graph reference [♭]	No. of observations	Year of monitoring/cover values (SE) ^c					
McLellan RRA Gully (<i>C. diffusa</i>) PPxh1a, 600 m, ungrazed	14	31	1998/0.7 (0.1)	2010/0.1 (0.02)				
Fairview RRA Meadow (C. diffusa) PPxh1a, 565 m, ungrazed	12	50	1998/1.4 (0.2)	2010/0				
Fairview RRA Meadow (C. diffusa) PPxh1a, 565 m, grazed	10	50	1998/1.9 (0.2)	2010/0				
Osoyoos Desert Centre (<i>C. diffusa</i>) BG, 355 m, ungrazed	4	21	1998 /36.0	1999 /11.0	2000/9.30	2001 /1.00	2002 /0.50	2009 /0
Johnstone Creek RRA (<i>C. diffusa</i>) IDFxh4, 950 m, ungrazed	11	50	1997/1.5 (0.4)	2010/0				
Johnstone Creek RRA (<i>C. diffusa</i>) IDFxh4, 950 m, grazed	13	50	1997/1.1 (0.3)	2010/0.7 (0.3)				
Johnstone Creek Weed Transects (C. diffusa) IDFxh4, 850 m, ungrazed	2	100	1995/64.4 (2.5)	2000/69.8 (2.5)	2010/25.4 (3.1)			
East Midway, Sphenoptera Release (C. diffusa) PPxh3, 650 m lightly grazed	3	25	1986/38.7 (3.6)	1996/16.3 (2.7)	2010/0			
Erickson Transect (<i>C. diffusa</i>) PPxh3, 950 m, grazed	6	50	1983/0	1998/16.1 (1.0)	2010/0			
Murray Gulch RRA (<i>C. diffusa</i>) PPxh3, 910 m, ungrazed	15	50	1996/0.4	2002/0.2	2009/0			
Murray Gulch RRA (<i>C. diffusa</i>) PPxh3, 910 m, grazed	8	50	1996/2.9	2002/4.4	2009/0.4			
West Midway Sphenoptera Release (C. diffusa) PPxh3, 585 m, lightly grazed	1	25	1986/34.8 (3.6)	1990/72.8 (7.4)	1998/38.5	2010 /0		
Bunchgrass Hill Weed Transects (C. diffusa) IDFdm1, 800 m, grazed	7	50	1995 /3.6 (0.9)	2000 /12.1 (2.4)	2010/1.1 (0.6)			
Overton Moody Transect (<i>C. diffusa</i>) PPxh3 585 m, grazed	5	50	1983/0.15 (0.08)	1998/17.2 (2.7)	2005/1.21 (0.6)	2010 /0		
Pickering Hills RRA (<i>C. diffusa</i>) IDFdm2, 1010 m, ungrazed	9	50	1992/3.0	1993/4.0	1994/3.50	2007 /0.90	2009 /1.70	
Coldwater (<i>C. stoebe</i>) PPxh2, 705 m, grazed	а	48	1993/16.4	1997/38.3	2008/2.66			
Wallachin (<i>C. stoebe</i>) PPxh2a, 600 m, grazed	d	48	1993/4.4	1995/3.2	1997/9.6	2001 /10.4	2008 /1.09	
Promontory (<i>C. stoebe</i>) PPxh2, 820 m, ungrazed	с	48	1993/0.6	1995/6	1997/17.2	2001 /11.4	2008 /0	
Westwold Station (<i>C. stoebe</i>) IDFxh2a, 690 m, ungrazed	b	48	1996/17.5	2001/36.6	2008/37			

^a Biogeoclimatic zone abbreviations: BG = Bunchgrass; IDF = Interior Douglas-fir; PP = Ponderosa Pine.

^b Numbers refer to site references in Figure 3; letters refer to site references in Figure 4.

^c Standard error appears in parentheses.

JEM Vol 13, No 3 JOURNAL OF Ecosystems & Management

.

12

Author information

Don Gayton – MSc, PAg, Extension Specialist, Dry Forest and Grassland Ecology, FORREX, PO Box 851, Summerland, BC VOH 1Z0. Email: Don.Gayton@forrex.org

Val Miller – PAg, Provincial Invasive Plant Officer, B.C. Ministry of Forests, Lands and Natural Resource Operations, 1907 Ridgewood Rd., Nelson, BC V1L 6K1 Email: Val.Miller@gov.bc.ca

Article Received: April 19, 2011 • Article Accepted: January 26, 2012

Production of this article was funded, in part, by the British Columbia Ministry of Forests, Lands and Natural Resource Operations.

© 2012, Copyright in this article is the property of FORREX Forum for Research and Extension in Natural Resources Society.

ISSN 1488-4674. Articles or contributions in this publication may be reproduced in electronic or print form for use free of charge to the recipient in educational, training, and not-for-profit activities provided that their source and authorship are fully acknowledged. However, reproduction, adaptation, translation, application to other forms or media, or any other use of these works, in whole or in part, for commercial use, resale, or redistribution, requires the written consent of FORREX Forum for research and Extension in natural resources society and of all contributing copyright owners. This publication and the articles and contributions herein may not be made accessible to the public over the Internet without the written consent of FORREX. For consents, please contact: Managing Editor, FORREX, Suite 400, 235 1st Avenue, Kamloops, BC V2C 3J4, or email jem@forrex.org

The information and opinions expressed in this publication are those of the respective authors and FORREX does not warrant their accuracy or reliability, and expressly disclaims any liability in relation thereto.

IMPACT OF BIOLOGICAL CONTROL ON TWO KNAPWEED SPECIES IN BRITISH COLUMBIA

Gayton & Miller



Test Your Knowledge

How well can you recall the main messages in the preceding article? Test your knowledge by answering the following questions.

Impact of Biological Control on Two Knapweed Species in British Columbia

- 1. Spotted knapweed (Centaurea stoebe) was first identified in British Columbia in:
 - a) 1893
 - b) 1925
 - c) 1972
- 2. The most effective type of biocontrol insect on knapweed appears to be:
 - a) Stem miner
 - b) Root feeder
 - c) Leaf feeder
- 3. Knapweed populations are affected by biological control insects, but they can also be affected by:
 - a) Native insect attacks
 - b) Plant diseases
 - c) Weather variations

IMPACT OF BIOLOGICAL CONTROL ON TWO KNAPWEED SPECIES IN BRITISH COLUMBIA

Gayton & Miller

JEM Vol 13, No 3 JOURNAL OF Ecosystems & Management

.......

14