

File: ORCS 17580-02/SECH

ORDER TO ESTABLISH A LANDSCAPE UNIT AND OBJECTIVES

SECHELT LANDSCAPE UNIT

Pursuant to Section 4 of the *Forest Practices Code of British Columbia Act*, I hereby establish the Sechelt Landscape Unit, an area located on the Sunshine Coast of BC, in the Sunshine Coast Forest District, effective August 16, 2004.

The boundaries of the Sechelt Landscape Unit are shown on the Sechelt Landscape Unit map dated January 23, 2004, attached to this Order.

In addition, I hereby establish objectives for the Sechelt Landscape Unit, as attached to this Order, effective August 16, 2004.

Warren Mitchell	Date	
Regional Director Coast Region		
Ministry of Sustainable Resource Management		

Preamble

The goal of these objectives is to sustain biological diversity at the landscape level; permissible activities are described to streamline administrative procedures and address operational safety concerns.

First Nations traditional use of forest resources, treaty negotiations or settlements will not be limited by the following objectives.

Legal Objectives Sechelt Landscape Unit

Pursuant to Section 4 of the *Forest Practices Code of British Columbia Act*, the following are landscape unit objectives for the Sechelt Landscape Unit.

Objective 1

- 1. Maintain or recruit old growth forests in established old growth management areas (OGMAs), as shown on the attached Sechelt Landscape Unit map dated January 23, 2004 subject to timber harvesting and road construction in accordance with section 2, 3 and 4 below.
- 2. (1) Where sufficient suitable replacement forest is available in the variants listed below, timber harvesting or road construction may be undertaken in OGMAs that are >10 ha in size for operational reasons up to a cumulative maximum of:
 - i) 20 ha in variant CWHxm1
 - ii) 20 ha in variant CWHdm, and
 - iii) 10 ha in variant CWHvm2,

provided that replacement OGMA of equivalent or better quality and quantity is identified in order of priority, 1) immediately adjacent to the existing OGMA, or 2) in the same variant and landscape unit as the existing OGMA.

- (2) The criteria in 2 (1) is to apply to individual OGMAs within the categories below and must ensure that OGMA ecological attributes and spatial distribution are maintained or improved:
 - i) OGMAs >10 ha to <50 ha in size where the proposed activity affects the OGMA by <5 ha,
 - ii) OGMAs ≥50 ha to <100 ha in size where the proposed activity affects the OGMA by <10ha,
 - iii) OGMAs ≥100 ha in size where the proposed activity affects the OGMA by <10%.
 - iv) Construction of ≤500m of road or a bridge within an OGMA where there is no other practicable option. As an alternative to finding replacement area, the licensee may permanently deactivate and rehabilitate a temporary road or bridge site within four years after construction.
- (3) Where OGMA boundary adjustments and replacement areas are required under section 2 (1) and (2) they must be documented, mapped and submitted to the satisfaction of the Delegated Decision Maker (DDM) at the end of each calendar year for his/her approval.
- (4) The provisions in section 2 (1) and (2) do not apply to the following OGMAs #4, 11, 12, 15, 16, 18, 19, 20, 32, 42, 53, 57, 65, 71, 73, 74, 82, 85, 87, 92, 100, 109, and 111.
- 3. Permissible Activities:
 - (1) Timber harvest may occur to prevent the spread of insect infestations or diseases that pose a significant threat to forested areas outside of OGMAs. Salvage within OGMAs will be done in a manner that retains as many old growth forest attributes as possible.
 - (2) Construction of rock quarries and gravel pits under authority of forest tenure where the development will be located immediately adjacent to existing roads under tenure and will affect the OGMA by <0.5 ha.
 - (3) Intrusions, other than those specified, that affect an OGMA by less than 0.5 hectare in total

- (4) Where OGMA replacement forest is required as a result of activities under 3 (1), or (2), it must be of equivalent or better quality and quantity and be identified in order of priority, 1) immediately adjacent to the existing OGMA, or 2) in the same variant and landscape unit as the existing OGMA; such that OGMA ecological attributes and spatial distribution are maintained or improved. OGMA replacement areas must be documented, mapped and submitted to the satisfaction of the DDM at the end of each calendar year for his/her approval.
- 4. Permissible Activities for Safety Purposes:
 - (1) Maintenance, deactivation, removal of danger trees, or brushing and clearing on existing roads under active tenure within the right-of-way for safety purposes.
 - (2) Felling of guyline clearance, tailhold anchor trees, or danger trees (except high value wildlife trees) along cutblock boundaries or within the right of way on new road/bridge alignments to meet safety requirements

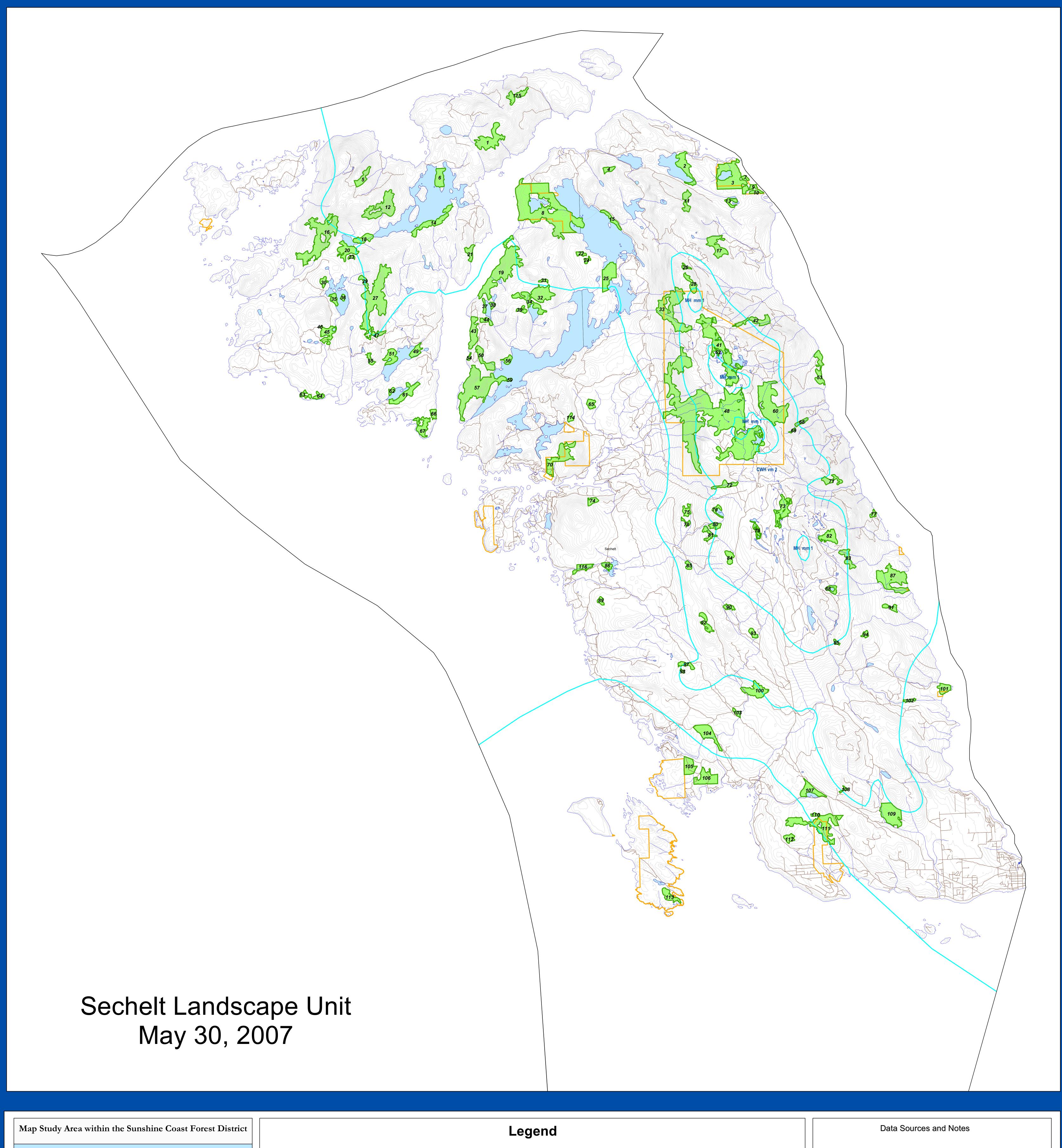
Objective 2

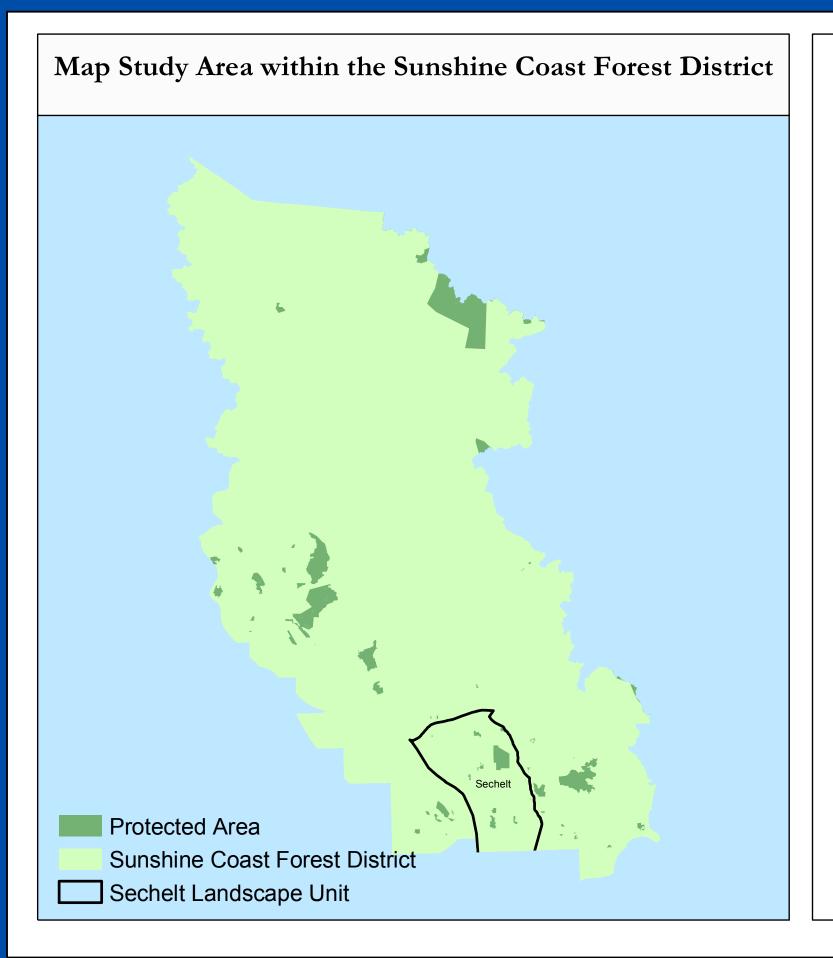
Maintain stand level structural diversity by retaining wildlife tree patches (WTP). Cutblocks for which harvesting has been completed by each licensee by tenure will retain adequate amounts of wildlife tree patches to ensure that over each 3 year period, commencing on the date the objectives are established, the target percentage as noted in Table A is achieved. In addition:

- (1) WTPs must be well distributed across the BEC subzone and located within or immediately adjacent to a cutblock.
- (2) Each cutblock >10 ha in size must have a minimum of 2% wildlife tree retention.
- (3) No timber harvesting, including single tree selection, is to occur within WTPs for at least one rotation, except as noted in (4) below.
- (4) Salvage of windthrown timber and harvesting of remaining standing stems is only permitted within WTPs where catastrophic windthrow exceeds 50% of the dominant or co-dominant stems; or where forest health issues pose a significant threat to areas outside the WTP. Where salvage/harvesting is planned and authorized, replacement WTP of equivalent or better quality and quantity must be identified immediately to achieve the retention target.
- (5) WTPs must include, if present, remnant old growth patches and live or dead veteran trees (excluding danger trees).
- (6) WTPs must include representative larger trees for the stand and any moderate to high value wildlife trees (excluding danger trees).
- (7) Where differences exist between mapped and actual BEC subzones, subzones will be confirmed by site plan information.

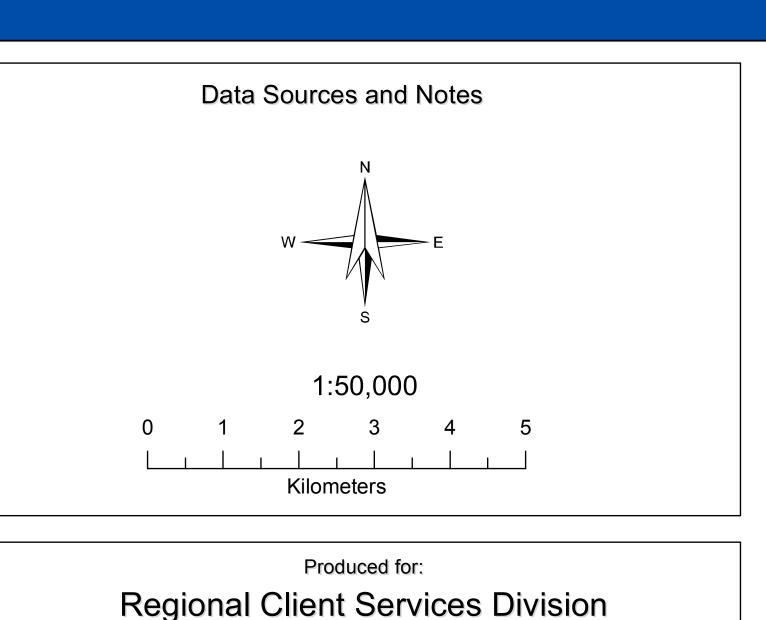
Table A. Wildlife Tree Retention by BEC subzone in the Sechelt Landscape Unit.

BEC Subzone	% Wildlife Tree Retention	
CDF mm (Coastal Deciduous Forest, moist maritime)	4	
CWH dm (Coastal Western Hemlock, dry maritime)	10	
CWH vm (Coastal Western Hemlock, very dry maritime)	11	
CWH xm (Coastal Western Hemlock, very dry maritime)	10	
MH mm (Mountain Hemlock, moist maritime	7	





Old Growth Management Area Sechelt Landscape Unit Biogeoclimatic Zone Protected Area Lakes and Rivers Contour Lines (20m Interval) Roads Creeks



Regional Client Services Division

Produced by:

Integrated Land Management Bureau Lower Mainland Service Center

Filepath: \$PROJLIB/rmd/srmp/sunshine_coast/sechelt/mxd/secheltLU_LM_May302007.mxd
Projection/Datum: Albers Equal Area - NAD 83
Date Created: 2007-May-30
Created by: Land Information Management by HG