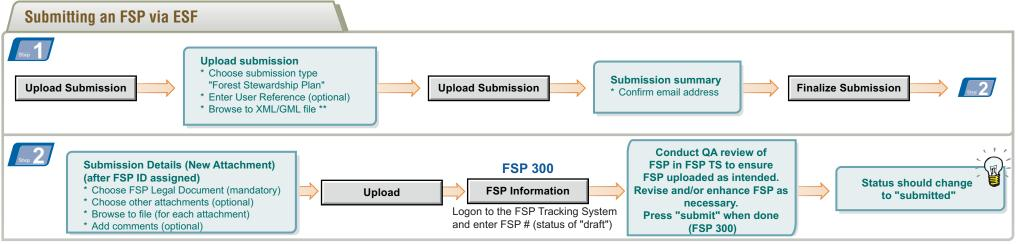
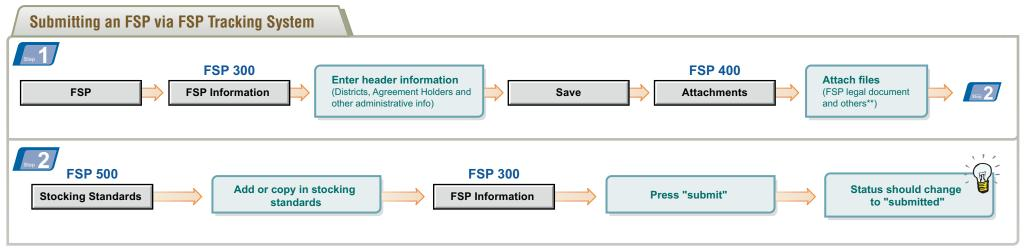
FSP Forest Stewardship Plan Tracking System

FSP Task Submitting an FSP



** Forest Development Unit (FDU) boundaries, FRPA Section 196 areas and/or stocking standards are submitted as part of the XML/GML file.



** FDU boundaries and/or FRPA Section 196 areas should be attached as a zipped folder containing corresponding shape files and pdf image (for quality assurance purposes).

Purpose of this Card

To introduce you to the Forest Stewardship Plan (FSP) Tracking System and act as a reminder if you forget something. This card provides you with the basic steps for submitting a Forest Stewardship Plan (FSP) to the FSP Tracking System.

For more information on these steps and tasks, see the FSP Tracking System training and on-line help in the FSP Tracking System application at: http://www.for.gov.bc.ca/his/fsp

Contact Information

If you have additional questions contact:

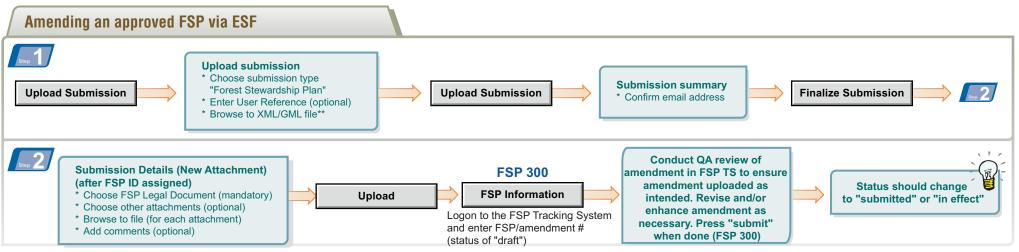
Ministry of Forests, Lands and Natural Resource Operations (MFLNRO) Natural Resource Sector Service Desk

Email: NRS.ServiceDesk@gov.bc.ca

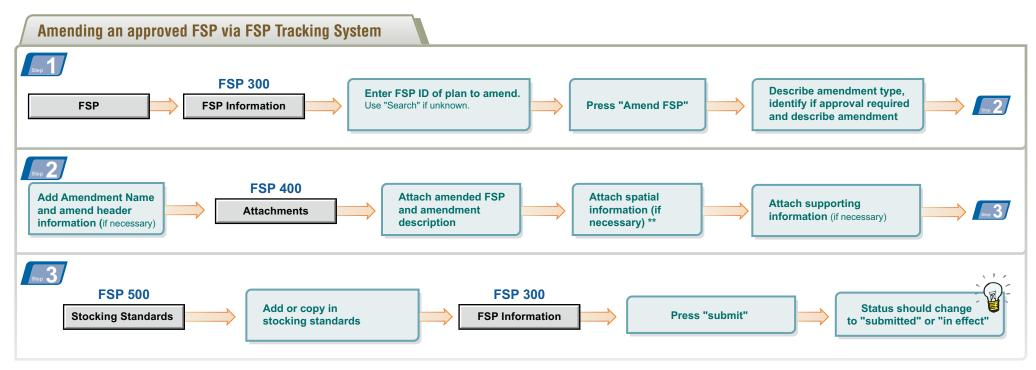
Phone: 250-952-6801 or 1-866-952-6801

They are available Monday to Fridays 8:00am to 4:30pm except over the lunch hour (12:00-1:00pm).

FSP Forest Stewardship Plan Tracking System,



** Amendments to Forest Development Unit (FDU) boundaries, declared areas, FRPA Section 196 areas and/or stocking standards are submitted as part of the XML/GML file.



** Amendments to FDU boundaries, declared areas and/or FRPA Section 196 areas should be attached as a zipped folder containing corresponding shape files and pdf image.