

## CLIMATE LEADERSHIP SYMPOSIUM

**October 18, 2023** 

## PlanningTogetherBC

Integrated Transportation and Land Use For Thriving Communities



## The Opportunity



- Transportation and land use decisions are critical to the success of provincial priorities.
- An integrated planning approach provides a planning and decision-making framework to maximize investments to better achieve cobenefits:
  - Complete Communities
  - Affordable Housing
  - Equity and Inclusivity
  - Climate Action and Resiliency
  - Economic Prosperity
  - Systems approach enabling interconnected transportation systems that are smarter, more

## **Integrated Planning Framework**

**VISION** 

Working together to align transportation and land use planning for smart and coordinated growth

**GOALS** 

**OBJECTIVES** 

Complete
Connected
Communities



Safe and Integrated Transportation Systems



Economic Competitiveness and Prosperity



Resilience and Climate Action



- Locate development close to sustainable travel options, jobs and services
- Support affordability and choice by creating a mix of housing types that align with housing needs
- Support the priorities of BC's diverse communities to achieve shared benefits

- Provide a safe, seamless and reliable system across modes and jurisdictions
- Enable alternative mode choices for people and goods to reduce total vehicle travel activity within networks
- Invest in public transportation and active transportation infrastructure that creates choices for all users

- Connect people to jobs and services
- Facilitate moving goods to markets with infrastructure and services
- Plan land use to maximize economic development potential

- Support transportation initiatives that result in lower GHG emissions
- Develop infrastructure solutions that emphasize future resiliency of transportation systems
- Support resilient communities and infrastructure that can better adapt to climate change

Diversity & Inclusion, Reconciliation, Equity

## PlanningTogetherBC





Complete Communities



- ✓ Transit OrientedCommunities
- ✓ Complete Communities (Ministry of Housing)



Safe & Integrated Transportation Systems



- ✓ Clean BC
- **✓** Active Transportation
- **✓** Transit



Economic Competitiveness



- **✓** Stronger BC
- ✓ Goods MovementAction Plan



Resilience & Climate Change



- ✓ Clean BC Roadmap to 2030
- ✓ Clean Transportation Action Plan

# WHAT IS A TRANSIT-ORIENTED COMMUNITY?

Transit-oriented communities are neighbourhoods equipped with housing, amenities, and active transportation options near major transit hubs like SkyTrains or bus stations.

When done well, they are designed to create convenient access to stores, schools, restaurants, services, and public transportation.

They combine housing options that cater to diverse income levels.



They create walkable, rollable communities, that will contribute to public health. They include public spaces that encourage social interaction, helping to combat social isolation.

They maintain ease of access to other areas via transit.

Ultimately, by pursuing more transit-oriented communities in B.C. we will create more liveable, accessible, and environmentally-friendly urban spaces within 800 metres of frequent transit services.



# HOW TOD CONTRIBUTES TO CLAVATECOBJECTIVES









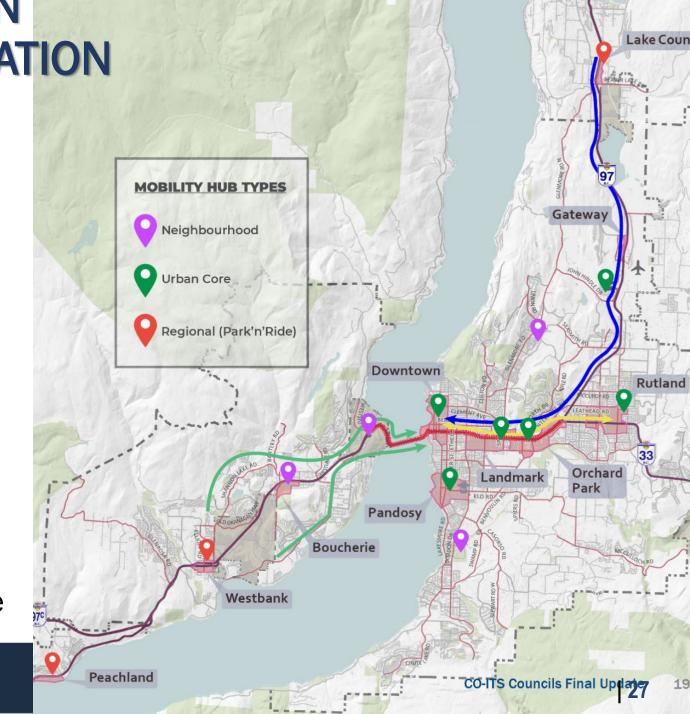


Climate resilient
development by
reducing GHG and
the amount of land
necessary to
accommodate a
growing population
and economy

Less reliance on personal vehicles results in lower emissions Steer development away from areas at risk for flooding or that are in similarly hazardous or environmentally sensitive areas Reduces energy consumption for heating, cooling and transportation Preserve green space and promote water efficiency Mitigate extreme weather effects through strong transit connections

CENTRAL OKANAGAN
INTEGRATED TRANSPORATION
STRATEGY

- Enhanced evaluation: Equity, Diversity, Inclusion; Land Use; Regional Context
- Theme based recommendations:
  - Integrated Land Use & Supportive Policies
  - Transit
  - Active Transportation
  - Roads
- Collaborative process with local governments, First Nations and BC Transit.
- Recommendations will help build a more livable, connected and equitable region.



## Applying an Integrated Planning Framework

- common approach based on historical experience with small and large communities across B.C.
- reflection on broadest strategic goals throughout the process / project life cycle
- Collaboration with other various levels of government

#### INTEGRATED PLANNING PROCESS

#### **TAKING STOCK**

- Current Conditions (transportation & land use data inputs)
- Integrated Goals & Objectives
- Strategic Alignment (provincial priorities & plans)
- Assessment of mobility, safety, reliability, growth projections

#### **OPPORTUNITIES & CHALLENGES**

- Vision, objectives, guiding principles
- Drivers of Change (demographics, technology, etc.)
- Strategic Opportunities (shared vision, leveraging investments)

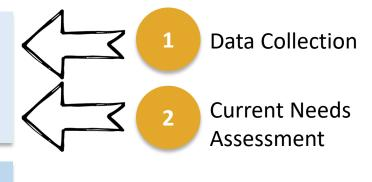
#### **OPTIONS DEVELOPMENT & EVALUATION**

- Options Development / Scenario Assessment
- Screening
- Multiple Account Evaluation

#### **OUTCOMES**

- Preferred options / Actions
- Priorities, Phasing, Time Horizons
- Action Plan / Implementation Strategy
- Agreements (e.g. MOU, cost sharing, partnerships, etc.)

#### PROJECT DEVELOPMENT LIFE CYCLE








## PTBC Deliverables

DELIVERABLE	STATUS
PTBC Framework Document	Complete
Integrated Planning Summary Guide	Complete
Integrated Planning Assessment Tool	Working Draft – Expected Completion December 2023
Integrated Transportation Planning Guide	In Progress – Expected Completion December 2023
Planning Together BC Engagement	In Progress



### **Integrated Planning**



## Contact



### Cheryl Fraser, Project Manager

Integrated Transportation Planning Branch Ministry of Transportation & Infrastructure Email: Cheryl.Fraser@gov.bc.ca

## **THANK YOU!**

## PlanningTogetherBC

Integrated Transportation and Land Use For Thriving Communities

