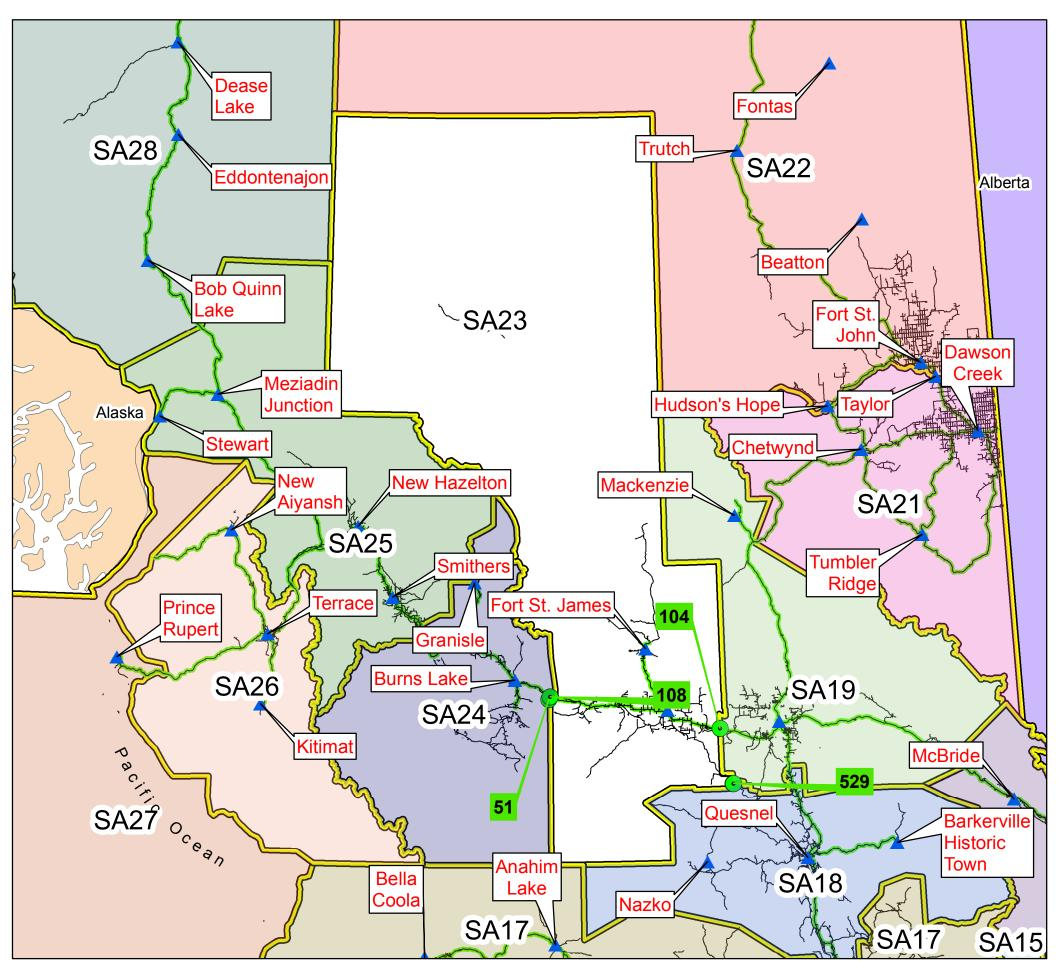
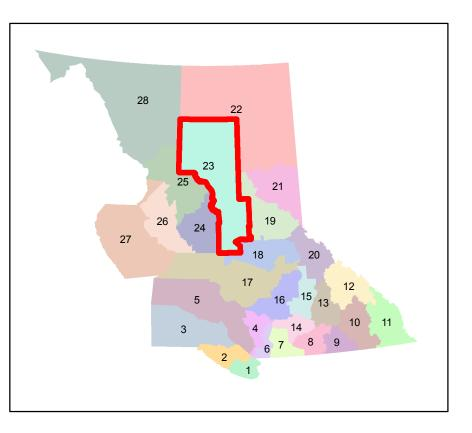
Service Area: Nechako



Service Area Boundary Crossing	HWY	Longitude	Latitude	Description at Crossing
49	0010	123 18' 15.47" W	53 31' 3.67" N	Blackwater Road approx 1km Southeast of the Kirton Road Intersection
51	0510	125 21' 57.75" W	54 6' 18.10" N	End of Minger Road 1.884km Southeast of Highway 16 EB Intersection
104	0016	123 25' 38.32" W	53 53' 11.72" N	Highway 16 EB 600m East of Lloyd Drive Intersection
108	0016	125 21' 1.71" W	54 7' 21.22" N	Highway 16 EB 950m North of Minger Road Intersection
529	0010	123 18' 15.47" W	53 31' 3.67" N	This is an known 370m overlap of the Blackwater Road into Service Area 18 - It will be maintained by Service Area 23



City/To
Service Major H
Ministry
Service

- wn
- e Area Boundary Crossing
- Highway
- ry Owned Side Road
- e Area Boundary

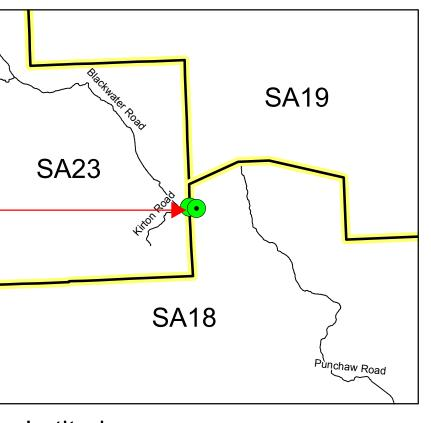


Ministry of Transportation and Infrastructure Crossing: 49 MoTI Road/Hwy: 23-A-@-00010 Service Area: Nechako

Crossing Description:

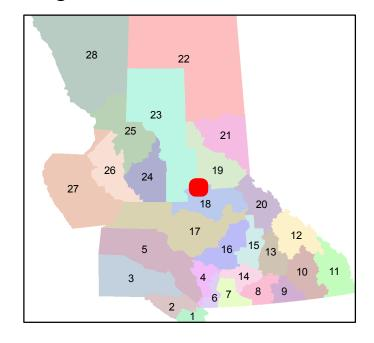
Blackwater Road approx 1km Southeast of the Kirton Road Intersection





Latitude: 53° 31' 3.67" N

Longitude: 123° 18' 15.47" W



Crossing/Intersection

- Major Highway
- Ministry Owned Road
- Rest Area

•

- Non Ministry Owned Road
- Service Area Boundary



Ministry of Transportation and Infrastructure

Crossing:

MoTI Road/Hwy: 23-C-@-00510 Service Area: Nechako

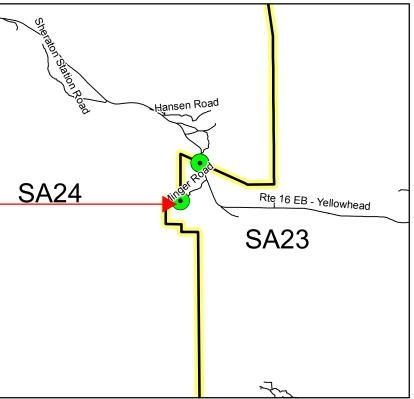
Crossing Description:

51

End of Minger Road 1.884km Southeast of Highway 16 EB Intersection

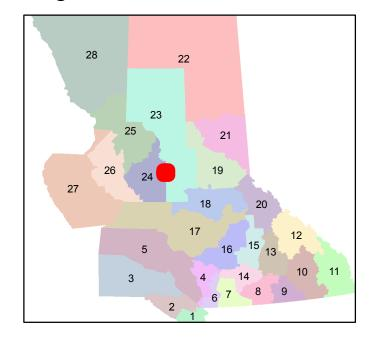






Latitude: 54° 6' 18.10" N

Longitude: 125° 21' 57.75" W



Crossing/Intersection

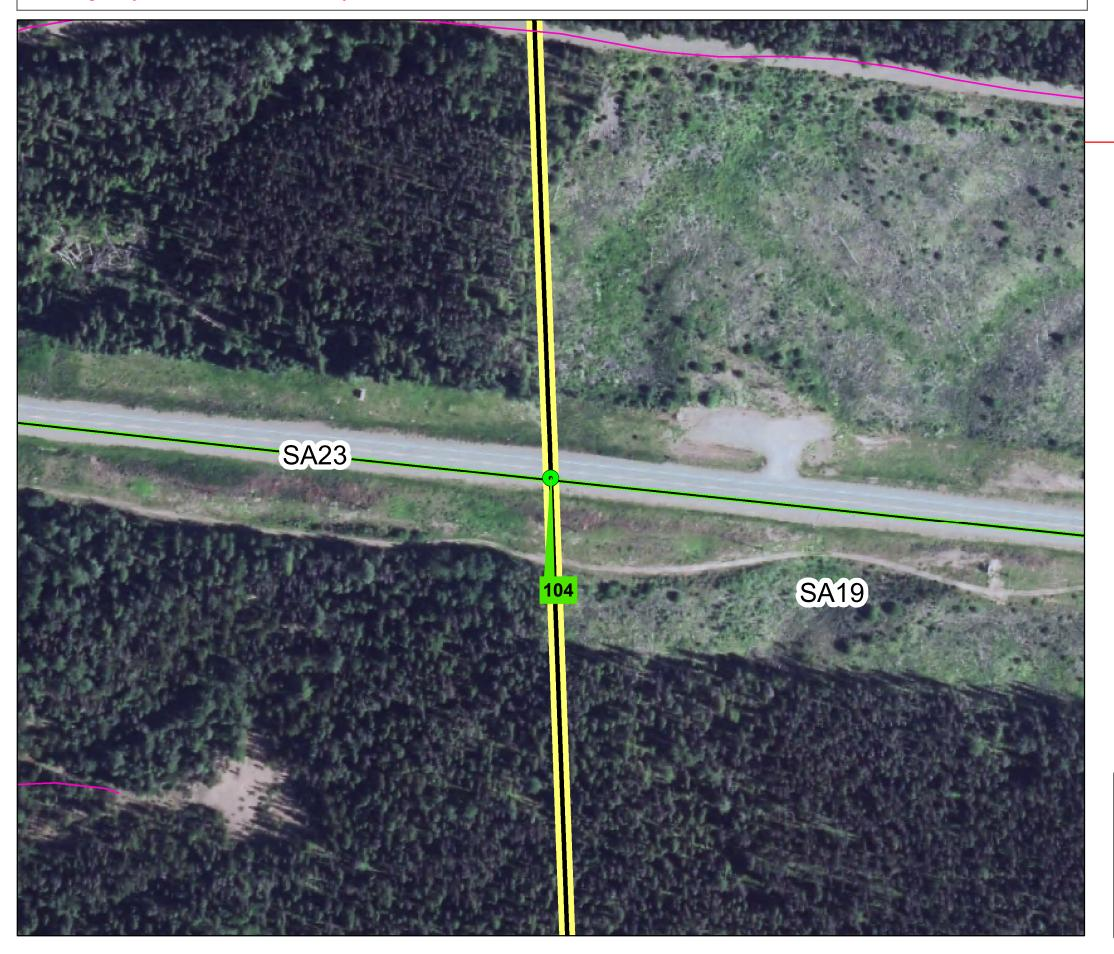
- Major Highway
- Ministry Owned Road
- Rest Area
- Non Ministry Owned Road
- Service Area Boundary

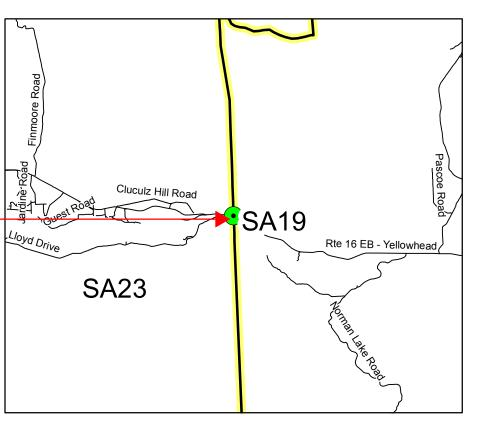


Ministry of Transportation and Infrastructure



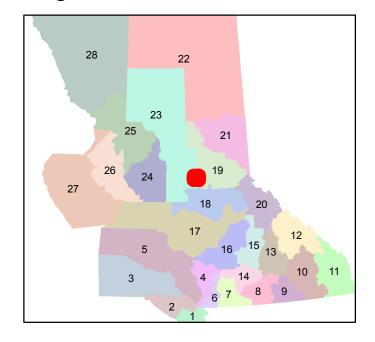
Crossing Description: Highway 16 EB 600m East of Lloyd Drive Intersection





Latitude: 53° 53' 11.72" N

Longitude: 123° 25' 38.32" W



Crossing/Intersection

- Major Highway
- Ministry Owned Road
- Rest Area

 \bullet

h; Irdinè-Roa

- Non Ministry Owned Road
- Service Area Boundary

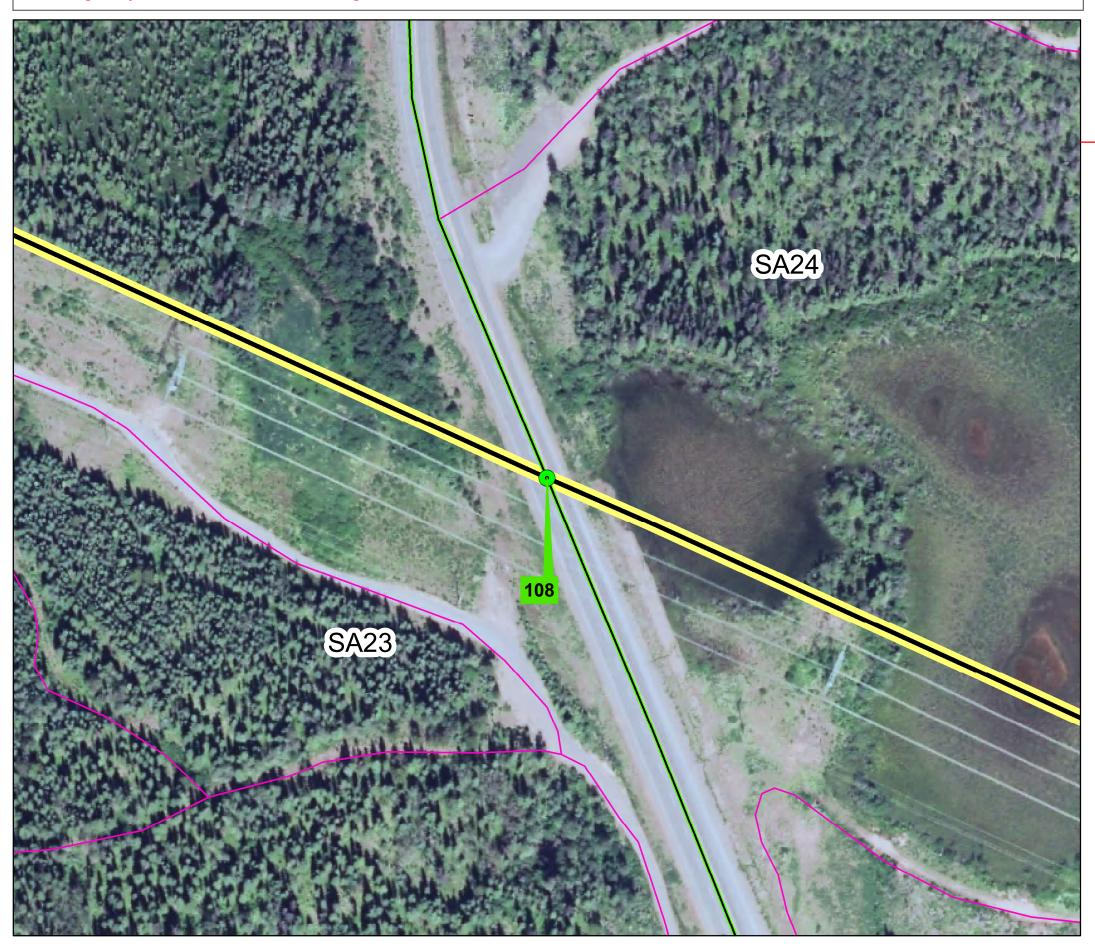


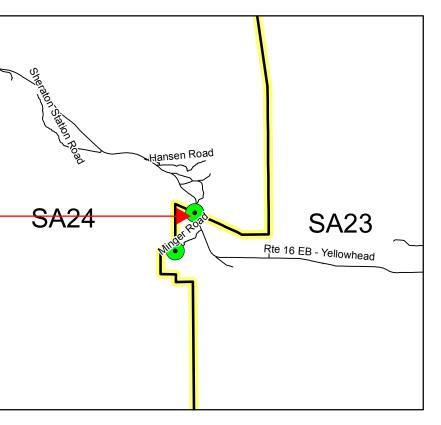
Ministry of Transportation and Infrastructure

Crossing: 108 MoTI

MoTI Road/Hwy: 23-C-@-00016W Service Area: Nechako

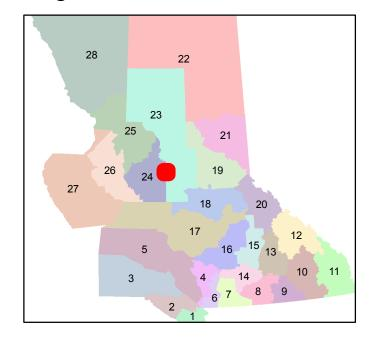
Crossing Description: Highway 16 EB 950m North of Minger Road Intersection





Latitude: 54° 7' 21.22" N

Longitude: 125° 21' 1.71" W



Crossing/Intersection

- Major Highway
- Ministry Owned Road
- Rest Area

•

- Non Ministry Owned Road
- Service Area Boundary



Ministry of Transportation and Infrastructure

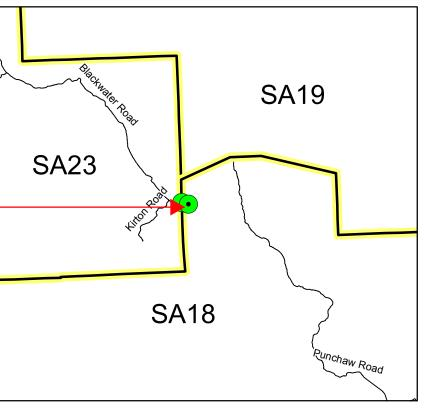
Crossing: 529

MoTI Road/Hwy: 23-A-@-00010 Service Area: Nechako

Crossing Description:

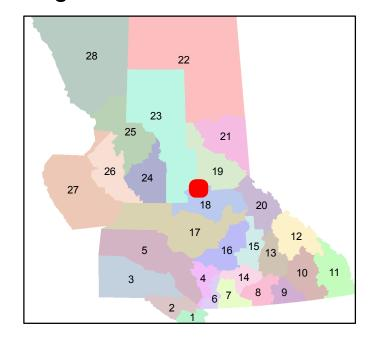
This is an known 370m overlap of the Blackwater Road into Service Area 18 - It will be maintained by Service Area 23





Latitude: 53° 31' 3.67" N

Longitude: 123° 18' 15.47" W



Crossing/Intersection

- Major Highway
- Ministry Owned Road
- Rest Area

 \bullet

- Non Ministry Owned Road
- Service Area Boundary



Ministry of Transportation and Infrastructure