

MINISTRY OF TRANSPORTATION AND INFRASTRUCTURE ROCKWORK ENGINEERING

July 2023

SITE REFERENCE INFORMATION

Project 86002-0255

ROCK SLOPE STABILIZATION JONES HILL WESTBOUND BLUFF, HWY 1

Information provided in the site reference material is intended to be used by the Ministry of Transportation and Infrastructure in conjunction with other data relevant to the site. Although reasonable care has been exercised in collecting and assembling the site reference photographs and other data, the Ministry does not warrant the information for accuracy or reliability. The conditions shown are representative of the locations at the time the photos were taken, and other data collected. These conditions are subject to change with time. Any interpretation placed on this information by the Contractor will be at the Contractor's own risk.

File: 33300-30/0255.10

Page 1 of 8

Highway #1, Jones Hill Westbound Bluff

RFI Landmark No.: 100370, RFI Landmark Name: Entrance from CN Frontage Road, RFI Offset: 1.758 to 1.964 km

LKI Segment: 0541, LKI Segment Name: Hope to Bridal Falls, LKI km: 22.4 to 22.6

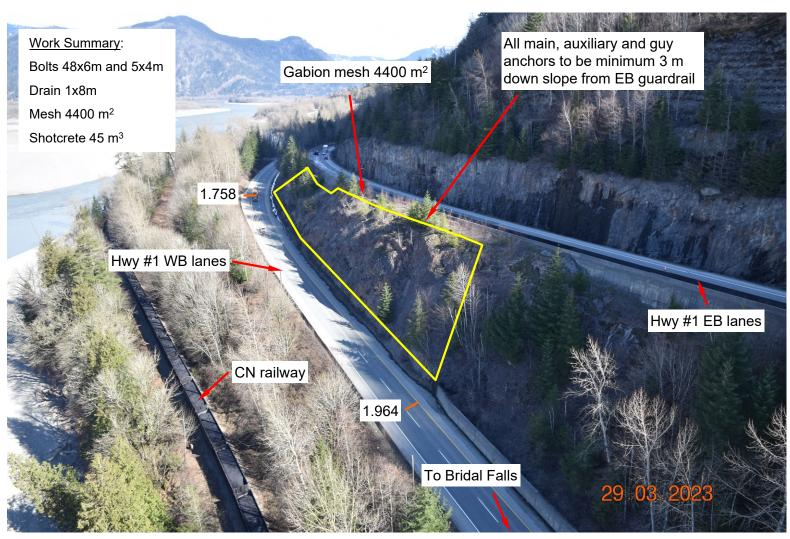


Photo #1: Overall oblique aerial view showing proposed work area – looking east

Ref# 12857 SCP March 29, 2023

File: 0255 Jones Hill Westbound Bluff Photos Proposed Work Mar 21 2023.pptx

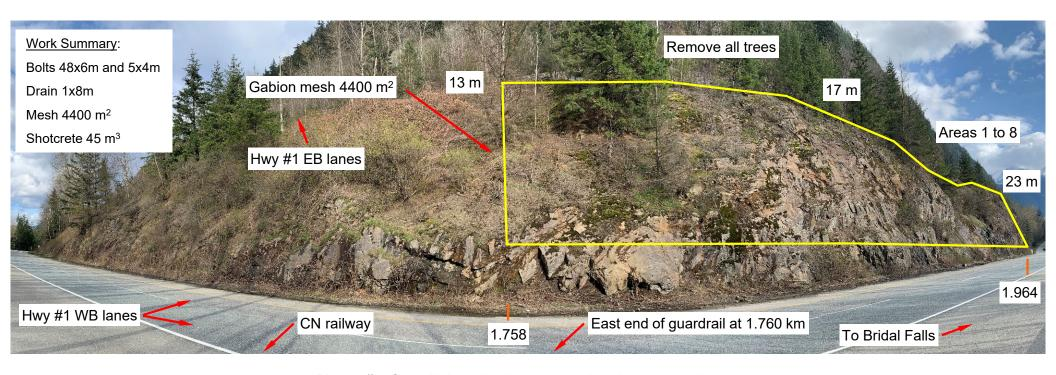
File: 33300-30/0255.10

Page 2 of 8

Highway #1, Jones Hill Westbound Bluff

RFI Landmark No.: 100370, RFI Landmark Name: Entrance from CN Frontage Road, RFI Offset: 1.758 to 1.964 km

LKI Segment: 0541, LKI Segment Name: Hope to Bridal Falls, LKI km: 22.4 to 22.6



Photos #2: Overall view showing proposed work – east portion

Ref# 12862 SCP April 12, 2023

RHRS Section 149616 (A slope, 348 points, from 1.758 to 1.964 km)

Highway #1 eastbound lanes are located above Jones Hill Westbound Bluff

Remove all trees within and above mesh (up to eastbound lanes)

File: 0255_Jones_Hill_Westbound_Bluff_Photos_Proposed_Work_Mar_21_2023.pptx

Approximate vertical height above highway shown


File: 33300-30/0255.10

Page 3 of 8

Highway #1, Jones Hill Westbound Bluff

RFI Landmark No.: 100370, RFI Landmark Name: Entrance from CN Frontage Road, RFI Offset: 1.758 to 1.964 km

LKI Segment: 0541, LKI Segment Name: Hope to Bridal Falls, LKI km: 22.4 to 22.6



Photos #3: Overall view showing proposed work – east portion

Ref# 12854 SCP March 21, 2023


File: 33300-30/0255.10

Page 4 of 8

Highway #1, Jones Hill Westbound Bluff

RFI Landmark No.: 100370, RFI Landmark Name: Entrance from CN Frontage Road, RFI Offset: 1.758 to 1.964 km

LKI Segment: 0541, LKI Segment Name: Hope to Bridal Falls, LKI km: 22.4 to 22.6



Photos #4: Overall view showing proposed work – east portion

Ref# 12854 SCP March 21, 2023

Drillholes for bolts to be 15 degrees down

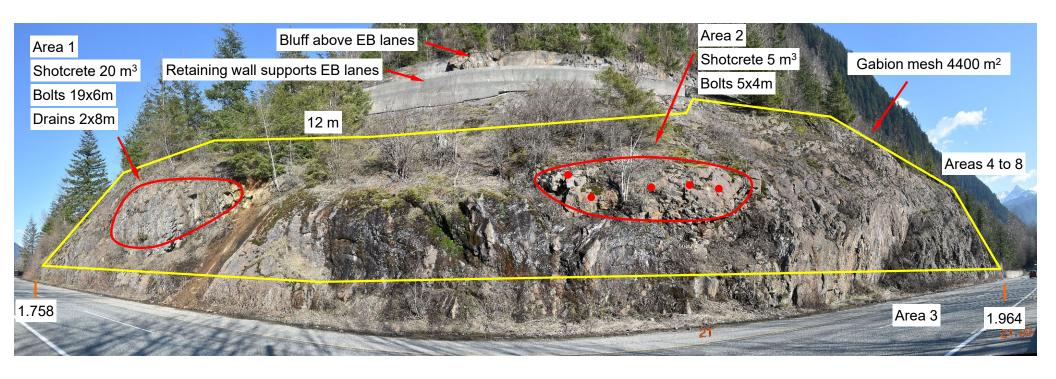
File: 33300-30/0255.10

Page 5 of 8

Highway #1, Jones Hill Westbound Bluff

RFI Landmark No.: 100370, RFI Landmark Name: Entrance from CN Frontage Road, RFI Offset: 1.758 to 1.964 km

LKI Segment: 0541, LKI Segment Name: Hope to Bridal Falls, LKI km: 22.4 to 22.6



Photos #5: Overall view showing proposed work – centre portion

Ref# 12854 SCP March 21, 2023

All main, auxiliary and guy anchors to be minimum 4 m downslope from bottom of retaining wall


File: 33300-30/0255.10

Page 6 of 8

Highway #1, Jones Hill Westbound Bluff

RFI Landmark No.: 100370, RFI Landmark Name: Entrance from CN Frontage Road, RFI Offset: 1.758 to 1.964 km

LKI Segment: 0541, LKI Segment Name: Hope to Bridal Falls, LKI km: 22.4 to 22.6



Photos #6: Overall view showing proposed work – centre portion

Ref# 12854 SCP March 21, 2023

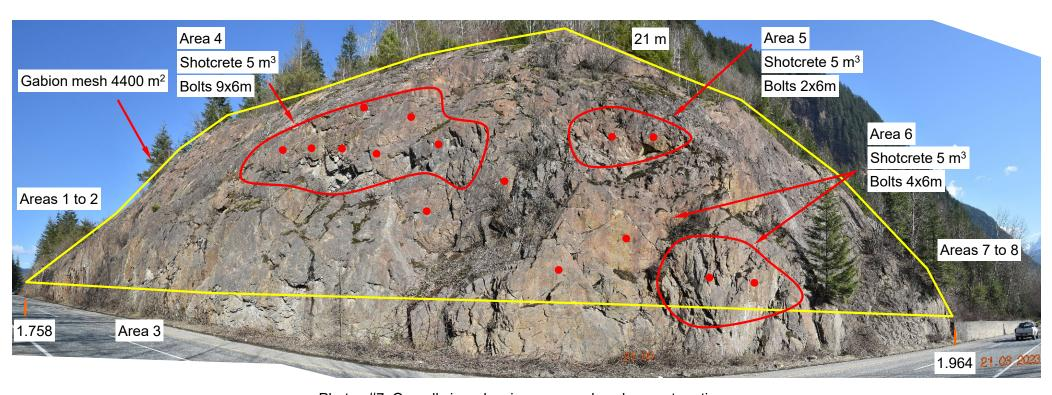
File: 33300-30/0255.10

Page 7 of 8

Highway #1, Jones Hill Westbound Bluff

RFI Landmark No.: 100370, RFI Landmark Name: Entrance from CN Frontage Road, RFI Offset: 1.758 to 1.964 km

LKI Segment: 0541, LKI Segment Name: Hope to Bridal Falls, LKI km: 22.4 to 22.6



Photos #7: Overall view showing proposed work – west portion

Ref# 12854 SCP March 21, 2023

File: 0255 Jones Hill Westbound Bluff Photos Proposed Work Mar 21 2023.pptx

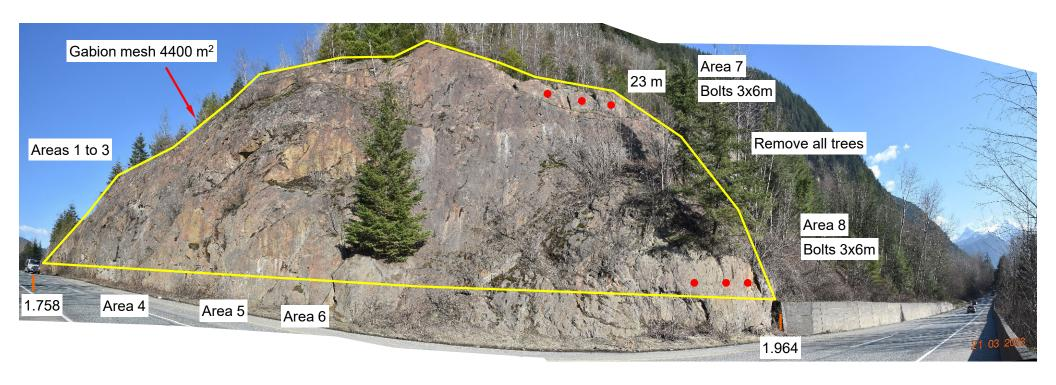
File: 33300-30/0255.10

Page 8 of 8

Highway #1, Jones Hill Westbound Bluff

RFI Landmark No.: 100370, RFI Landmark Name: Entrance from CN Frontage Road, RFI Offset: 1.758 to 1.964 km

LKI Segment: 0541, LKI Segment Name: Hope to Bridal Falls, LKI km: 22.4 to 22.6



Photos #8: Overall view showing proposed work – west portion

Ref# 12854 SCP March 21, 2023