

Contents

What is a Watershed?	•••	3
Properly Functioning Condition	••••	4
Potential Natural Community	••••	6
Desired Plant Community	••••	8
Examples of Varying Stages of Functionality	••••	10

Citation:

British Columbia. Ministry of Forests. Forest Practices Branch. 2002. Assessing upland and riparian areas. For. Prac. Br., B.C. Min. For., Victoria, B.C. Rangeland Health Brochure 1.

URL: http://www.for.gov.bc.ca/hfp/range/range.htm

For more information on this subject, please contact: Doug Fraser Range Practices Agrologist B.C. Ministry of Forests Forest Practices Branch, Range Section (250) 387-6654

For copies of this and other Range Section materials, please contact: B.C. Ministry of Forests, Range Section (250) 387-6653.

© 2002 Province of British Columbia

What is a Watershed?

A watershed is the land drained by a stream or river system and/or associated wetlands and lakes.

A watershed can be as small as a few hectares (e.g., a wetland without external drainage) or as large as thousands of square kilometres (e.g., the Fraser and Columbia rivers).


> Uplands often comprise more than 99% of the watershed's area, with the floodplain and stream channel making up the rest. Uplands are associated with lowlands through the flow of water, either overland or through the soil. Vegetation slows the flow of water in the uplands so that it infiltrates the soil.

A riparian zone has vegetation that, due to the presence of water, is different from the vegetation of adjacent upland

areas. Typically, riparian zones are adjacent to streams or waterbodies, but they also occur adjacent to springs and seeps. Vegetation slows the flow of water on the floodplain, thereby capturing sediment and building banks. A healthy riparian zone acts as a sponge, which slowly releases water to the stream or wetland over the course of the season, thereby maintaining water flow or water levels. A stream in a

The components of a watershed

Figure 1 Watershed.



Riparian area Riparian area River Riparian area

healthy condition should have ready access to its floodplain during high flow periods.

Good watershed management will result in a good connection between the uplands and the riparian area and between the stream, wetland, or lake and the floodplain or associated riparian area.




Properly Functioning Condition (PFC)	Benefits	
Dissipating flood energy	Flood protection	
Filtering of sediments and pollutants	Pure water	
Stabilizing banks	Lower turbidity	
Stabilizing channels	Erosion and flood protection Maintenance of habitats	
Storing water	Reliable water supply	
Maintaining duration of flow	Reliable water supply	
Recharging aquifers (infiltration)	Long-term security of supply	
Capturing precipitation	Availability to plants	
Building floodplains	Creation of habitats and productive soils	
Protecting soil surface from water/wind erosion and the evaporative effects of sun	Stable soil and plant production	
Converting solar energy	Plant production	

Table 1. Attributes and benefits of a Properly Functioning watershed

The concept of Properly Functioning Condition has its origin in hydrology and watershed management. A Properly Functioning watershed should capture precipitation where it falls, store it in the soil profile (and move it slowly downslope to the riparian zone), and then slowly and safely release it into streams, rivers, wetlands, and lakes. Several parameters are evaluated in field assessments of the stream or wetland feature, the adjacent riparian area, and the contributing uplands. These are: stream channel or wetland properties, flow regime, hydrology/soils, erosion/deposition, the biotic community, nutrient inputs, and water quality. Areas are rated as "Properly Functioning," "at risk," or "Non-Functional," depending on the observations made.

Functionality checklists for uplands, streams, and wetlands/lakes follow. These are completed for relatively homogeneous areas and provide an objective assessment and record of the health of the riparian feature, its adjacent riparian zone, and the contributing uplands. Follow-up monitoring is used to determine if management practices on the land are leading to improvement or decline in functionality.

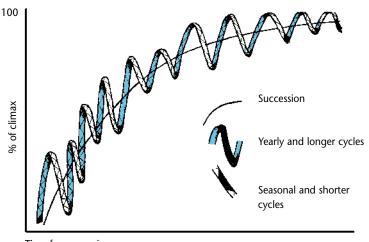


Check one

Is the desired plant community present (diversity -- species, comp., age class PFC ✓ a subject of the subject of th

Potential Natural Community

The Potential Natural Community (PNC) is the plant community that would become established on a range (ecological) site if all successional stages were completed without interferences by humans under today's environmental conditions. The plant community is seen as dynamic, not static.



Time for succession

Figure 3 A diagrammatic representation of a plant community changing over time from early seral to a dynamic climax or Potential Natural Community. (Adapted from Heady and Child 1994)

For practical purposes, the Potential Natural Community and the Climax are the same except that the Potential Natural Community recognizes that some irreversible changes have occurred to plant communities due to the influence of humans (weed introductions, climatic change, etc.). In these cases the plant community may be stalled at an earlier seral stage or it may be dominated by an alien or acclimatized species, which would require a major disturbance or input (such as herbicide) in order to proceed to its original potential. The following table compares condition classes and seral stages.

Seral

Stage

PNC

Late

Mid

Early

			100
	141	1	

A comparison of range condition class to seral stage

% Similarity to the

Climax or PNC

75 - 100

50 - 75

25 - 50

0 - 25

Range

Condition Class

Excellent

Good

Fair

Poor

Figure 4 A late seral
rough fescue community.

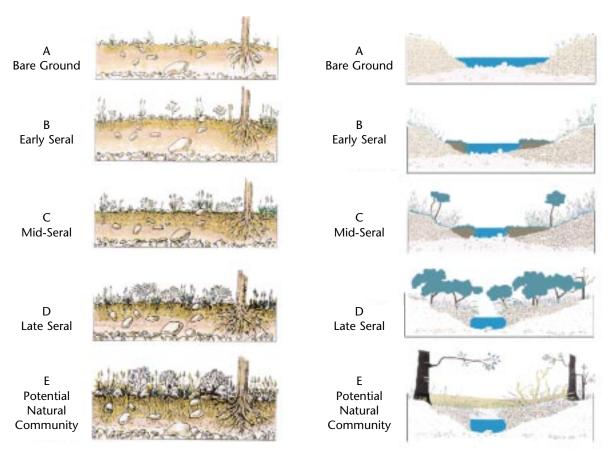


Figure 5 Upland area showing change from bare ground through Potential Natural Community.

Figure 6 Riparian area showing change from bare ground through Potential Natural Community. (from "Process for Assessing Proper Functioning Condition," Don Prichard, USDITR1737-9-1993)

It is possible to achieve Properly Functioning Condition in the uplands and riparian zones at a seral stage that does not provide the values for which we are required to manage Crown range in British Columbia. This is why the selection of the Desired Plant Community (DPC) is so important.

Desired Plant Community

The Desired Plant Community is one that produces the kind, proportion, and amount of vegetation necessary for meeting or exceeding the land use plan/activity objectives established for the site. The Desired Plant Community must be consistent with the site's capability to produce the desired vegetation through management, land treatment, or a combination of the two.

The Desired Plant Community takes into account multiple values such as: economics, biodiversity, water quality, wildlife, fisheries, livestock forage, recreation, and quality of life. The Desired Plant Community is chosen to optimize for this mix of values, not maximize for any one value, since inevitably some values will be in conflict with others. The Desired Plant Community will, in most cases, be a seral stage to the Potential Natural Community.

There has been a suggestion that Properly Functioning Condition should become the sole means of evaluating rangeland health in British Columbia. However, the Ministry of Forests uses the concept of Properly Functioning Condition in combination with the Desired Plant Community when evaluating the overall health of rangelands.

Properly Functioning Condition is the foundation upon which other values can be achieved. It is a starting point, not the ultimate goal. The joint tools of Properly Functioning Condition and Desired Plant Community provide an effective means of determining whether or not our use of the land is appropriate given the land's capability and the values for which we as a society are required to manage.

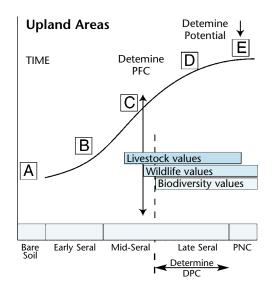


Figure 7 Determining Desired Plant Community in upland areas.

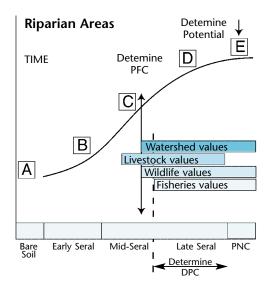


Figure 8 Determining Desired Plant Community in riparian areas.

Examples of Varying Stages of Functionality


Riparian or Greenzone

Riparian areas are the lush, well-vegetated areas immediately adjacent to streams, lakes, ponds, and other bodies of water.



A Properly Functioning low-gradient meandering river

Low-gradient Streams



Moderate-gradient Streams



Properly Functioning

At risk

Higher-gradient Streams



Properly Functioning

Non-Functional



Non-Functional

Wetlands







Properly Functioning



Recovering wetland — slightly at risk




Moderately at risk



Non-Functional

Riparian Zone



Transition from riparian zone to upland zone



A Properly Functioning sedge-willow riparian area adjacent to a stream



At risk



A Non-Functional stream with an incised channel and no riparian zone

Upland Zone



A healthy upland site



Properly Functioning



At risk



Non-Functional