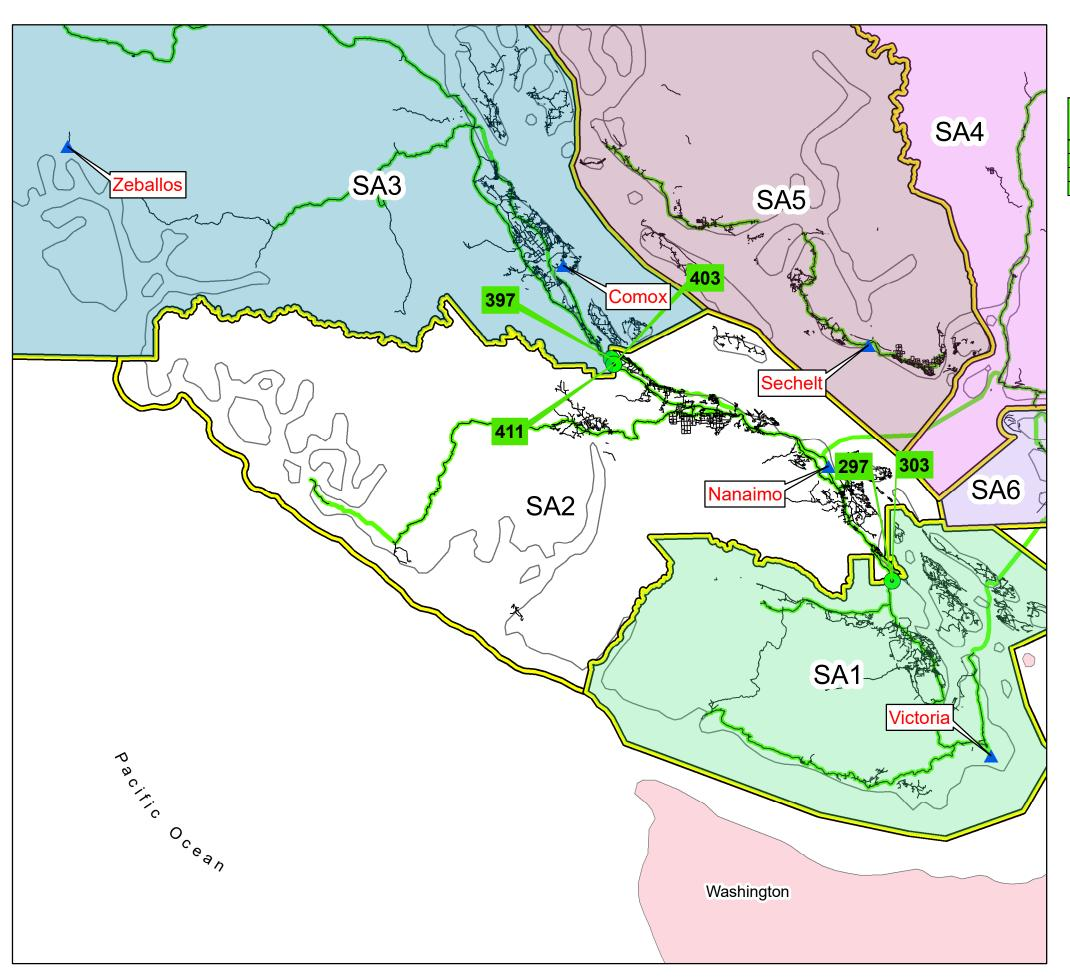
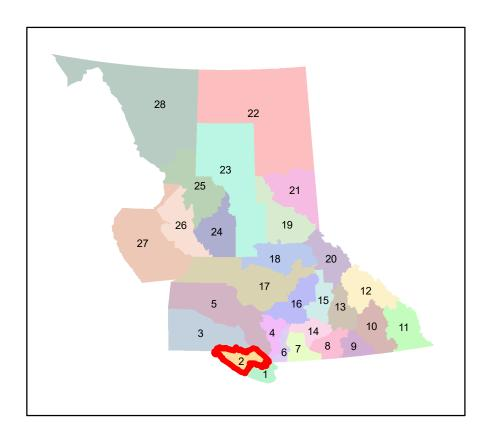
# Service Area: Central Island



Service Area Boundary Crossing	Highway	Longitude	Latitude	Description at Crossing
297	0001	123° 42' 24.88" W	48° 52' 29.24" N	Intersection at Highway 1 EB and Crofton Road
303	0001	123° 42' 25.60" W	48° 52' 29.22" N	Intersection at Highway 1 WB and Crofton Road
397	0019	124° 45' 21.75" W	49° 26' 50.32" N	Intersection of Cook Creek Road and Highway 19A NB
403	0019	124° 44' 47.64" W	49° 26' 2.61" N	Intersection of Cook Creek Road and Highway 19 NB



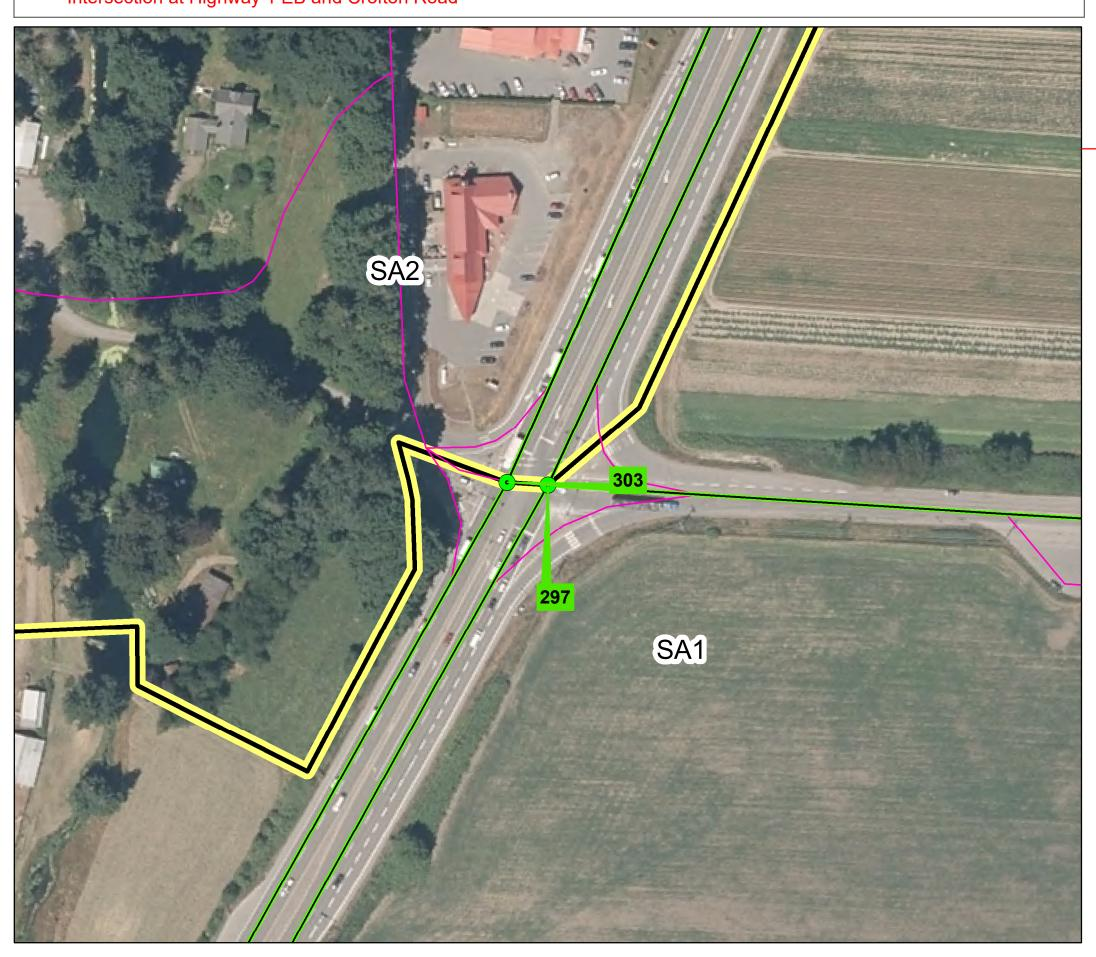


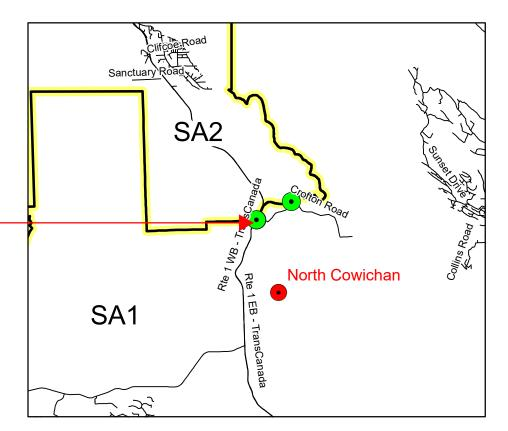


Crossing: 297 MoTI Road/Hwy: 02-A-@-00001 Service Area: Central Island

### **Crossing Description:**

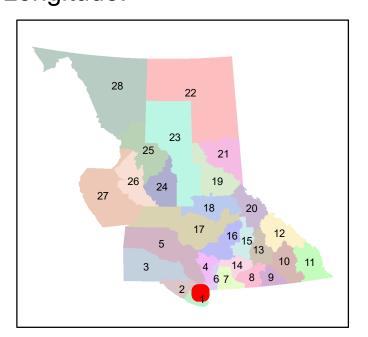
Intersection at Highway 1 EB and Crofton Road





Latitude: 48° 52' 29.24" N

Longitude: 123° 42' 24.88" W



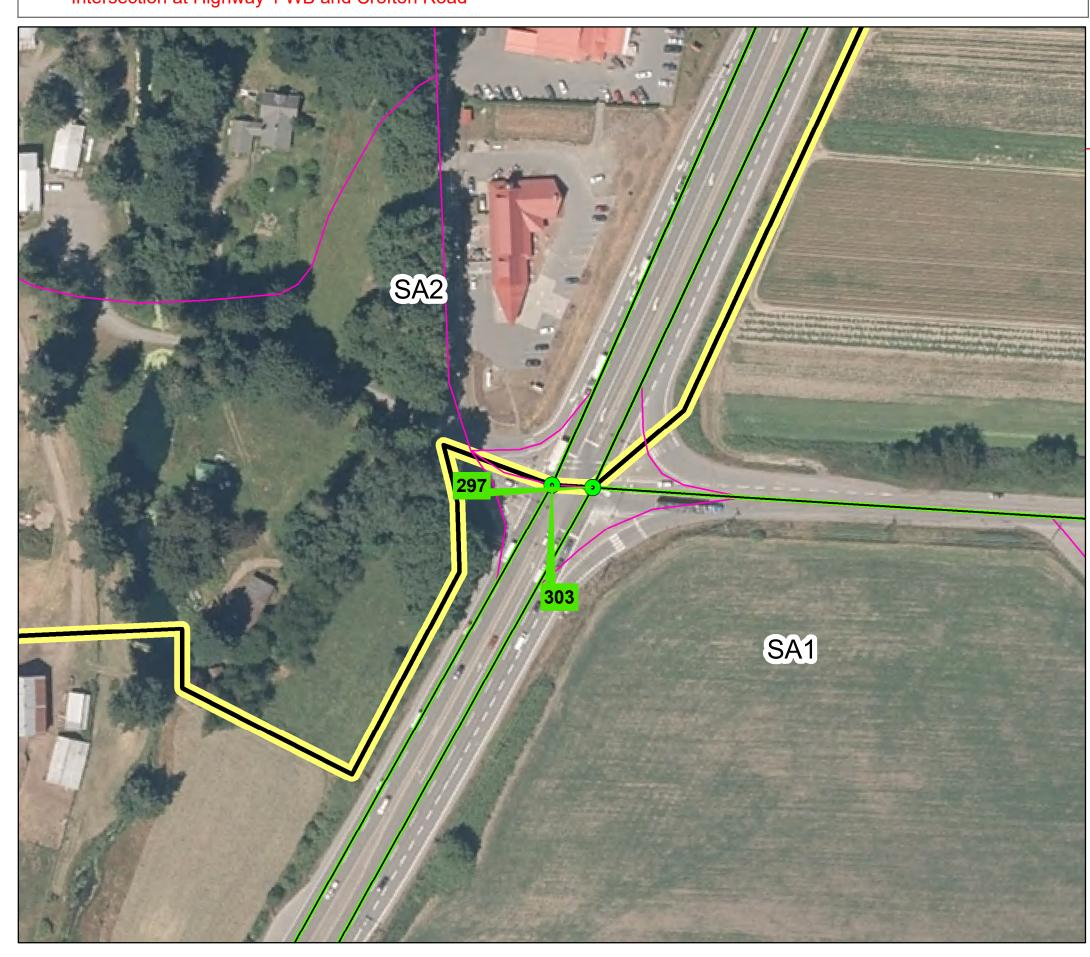


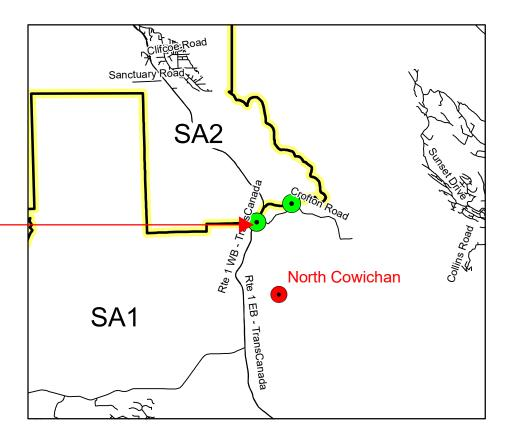


Crossing: 303 MoTI Road/Hwy: 02-A-@-00001W Service Area: Central Island

#### **Crossing Description:**

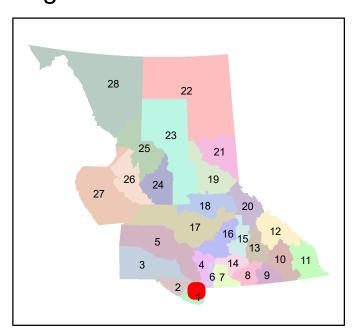
Intersection at Highway 1 WB and Crofton Road





Latitude: 48° 52' 29.22" N

Longitude: 123° 42' 25.60" W





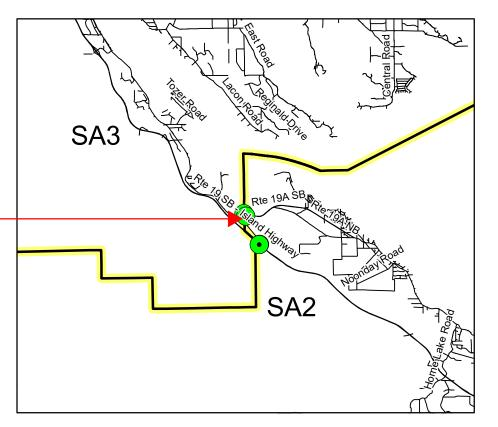


Crossing: 397 MoTI Road/Hwy: 02-B-@-00019A Service Area: Central Island

## **Crossing Description:**

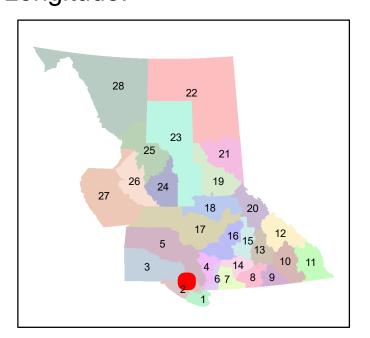
Intersection of Cook Creek Road and Highway 19A NB

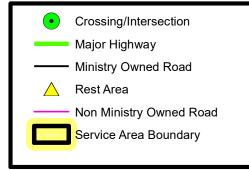




Latitude: 49° 26′ 50.32″ N

Longitude: 124° 45' 21.75" W

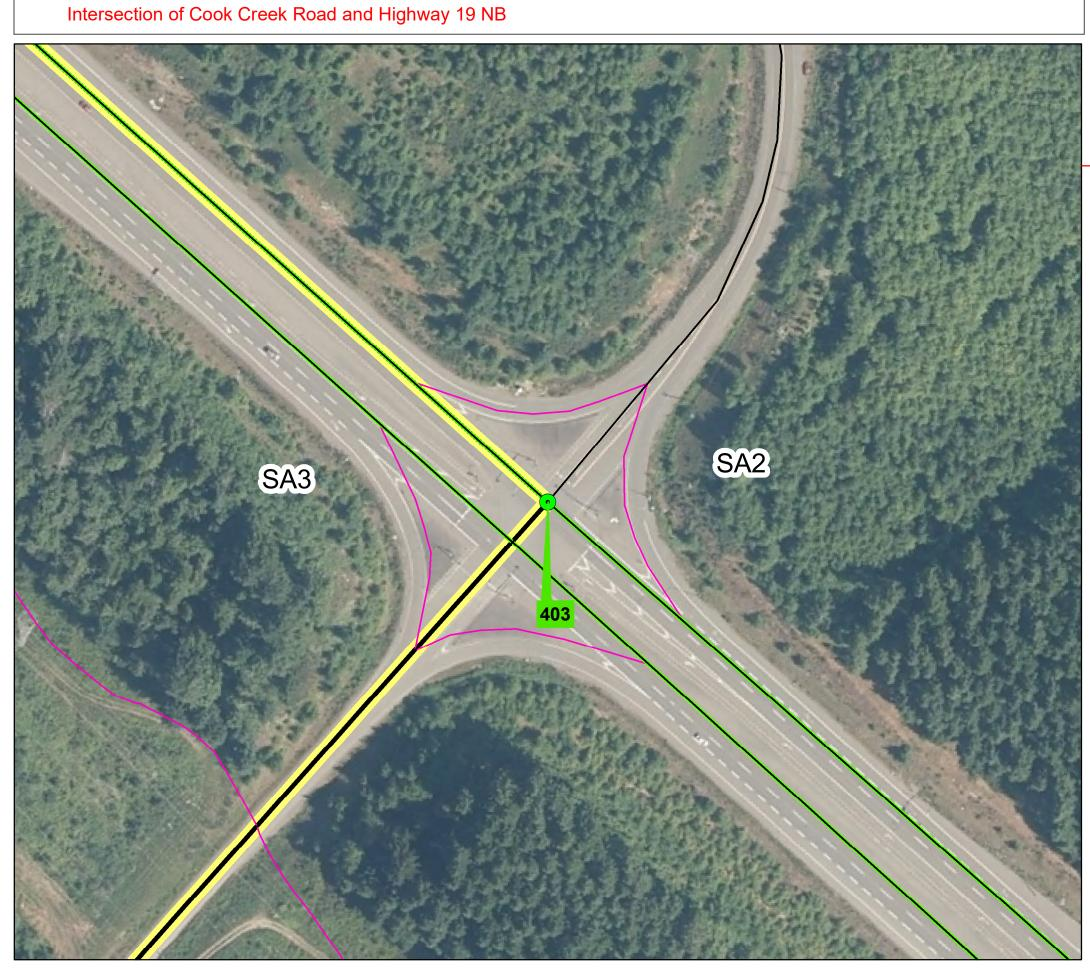


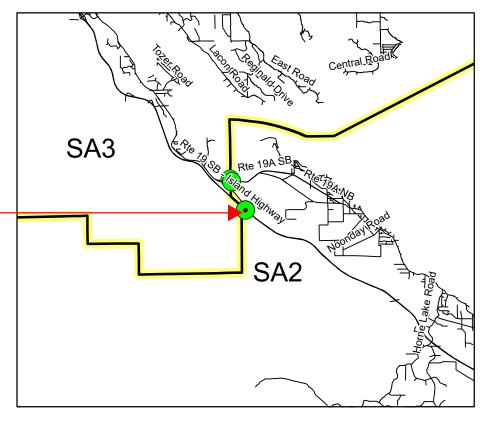




Crossing: 403 MoTI Road/Hwy: 02-B-@-00019 Service Area: Central Island

## **Crossing Description:**





Latitude: 49° 26' 2.61" N

Longitude: 124° 44' 47.64" W

