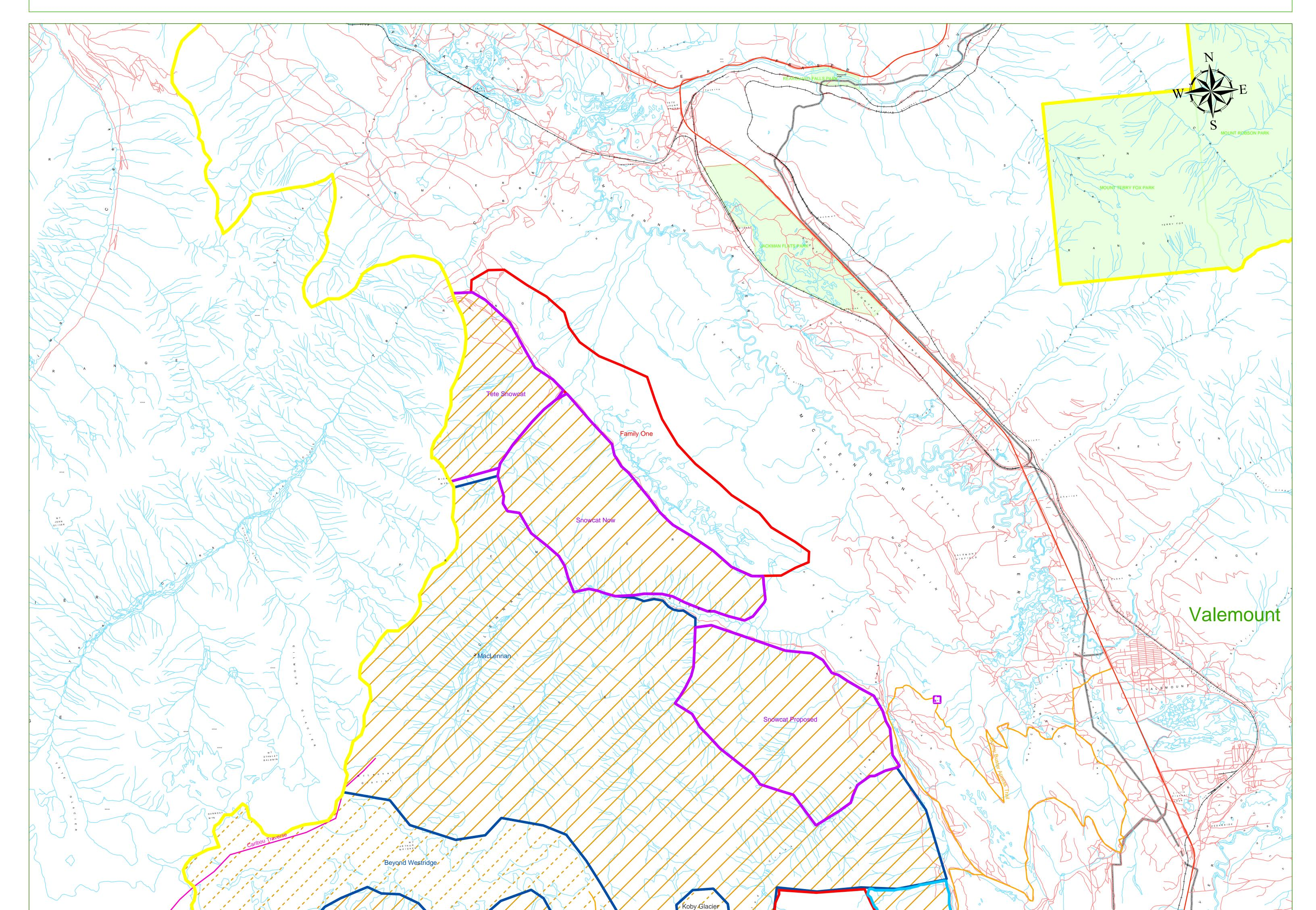
MAP 2 - VALEMOUNT TO BLUE RIVER SRMP PLAN - WESTRIDGE JANUARY 2005



Bunny Buster

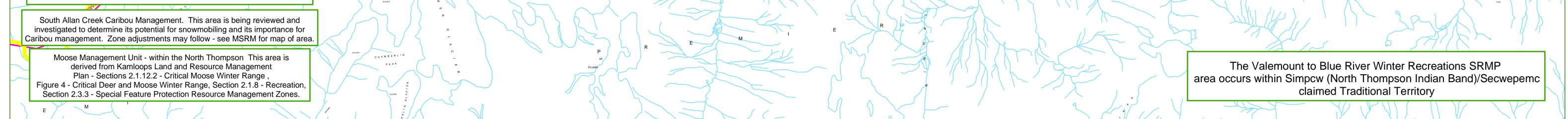
YORA Backcount

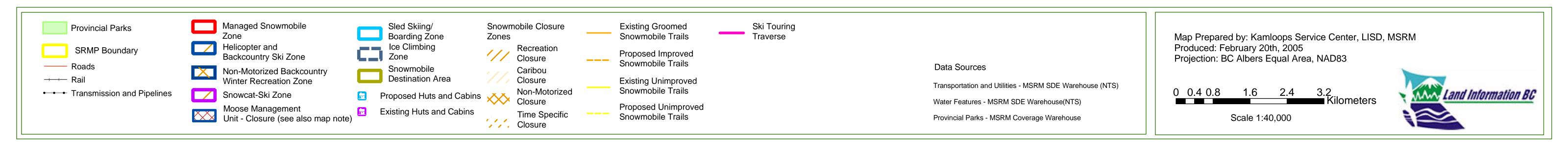
Snowmobile closures do not apply to use of snowmobiles for government resource management activities and associated licensees (e.g. forest companies, trappers and guide outfitters) and emergency situations (e.g. search and rescue). These closures are not intended to impact First Nations traditional use and aboriginal rights where conservation is not an overriding concern.

Mapping: Mapped Zone boundaries and access trails have been located using on a combination of existing local and agency information in conjunction with available air photos and mapping.

Boundaries and Access Amendments: Trail access and zone boundaries may be amended, closed, or modified by the designated SRM official as new and more accurate information comes available, or in response to emergencies, wildlife or other environmental concerns.

Cabins, Huts and other recreation improvements: Proposed cabin or hut sites depicted on maps were some of those suggested during the strategic planning process, and appearance on the SRMP map does not imply operational authorization to locate or construct. Operational review, impact assessment and decisions related to authorization to locate and construct cabins or huts is a function of the agencies responsible for that recreation activity.





Crystal Ridge