

25	*EXTENT OF EMBANKME ON DEPTH OF SOFT / LO SOIL LOGS. ACTUAL EXT CONDITIONS ENCOUNTE	OSE SOILS I ENT WILL BE	NTERPRETE BASED ON	D FROM FIELD			25	70	
-25			806.2	18.029 18.029 5.300 7.050		STRIPPING (TYP.)	25	30	
20						NON NON	20	25	
-15			0	° 0			15	20	
-10							10	-15	
			101-	180			5		
0	-25 -20 -15	-10	-5 Q	+00	10	15 20	25 <u>0</u> 30	-3025	-20 -1
	*EXTENT OF EMBANKME ON DEPTH OF SOFT / LO								
-25	SOIL LOGS. ACTUAL EXT CONDITIONS ENCOUNTE	ENT WILL B	E BASED ON	FIELD			25	30	
20		Row	2.27% 2	008 008 1 1 1 1 1 1 1 1 1 1 1 1 1	12.285	14.952	20	-25	
-15			0	0 0	2:	NOR NOR	15	-20	
10							10	15	
			101-	+60			5	10	
50 0	-25 -20 -15	-10	<u> 5 </u> 0	5	10	15 20	25 <u>0</u> 30	-30 ₅ -25	-20 -1
-25		JOM SO	n999	.026	<u>188</u> ЕХ. ЕОР 856			30	

SCA REV	DATE	2 1:250 12m REVISIONS	CAD FILENAME PLOT DATE	R1-1058-1002 2023-10-06 NAME	BRITISH COLUMBIA	AND INI SOUTH	F TRANSPORTATION FRASTRUCTURE I COAST REGION NEERING AND GEOMATICS	A CONTRACTOR	MISSION TRUCK F	CROSS SECT HWY 7 / HWY REROUTING INTERS	11		ГS
					SENIOR DESIGNER		DESIGNED <u>A. HARRIS</u> DA QUALITY CONTROL <u>I. MACMILLAN</u> DA QUALITY ASSURANCE <u>J. BORCH</u> DA	TE	FILE NUMBER	HWY 7 PROJECT NUMBER	REG	DRAWING NUMBER	REV
					DATE 2023-09-29		DRAWN <u>M. MENEZES</u> DA	TE	1961.0504.03	13216-0001	1	R1-1058-1001	

-25

-20-

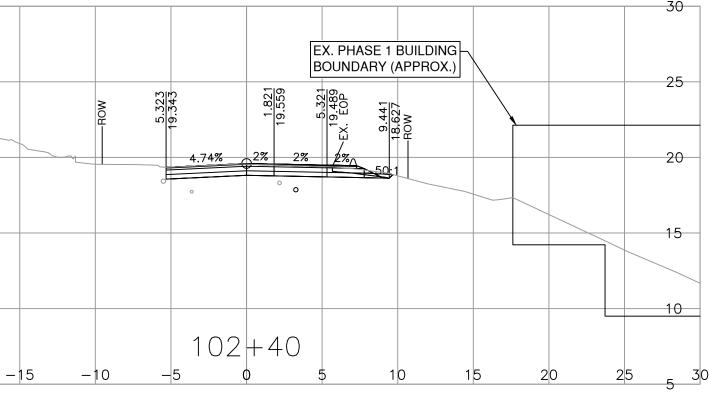
15

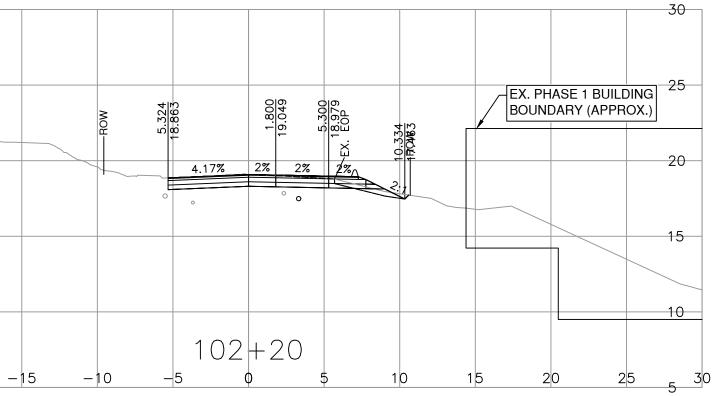
10

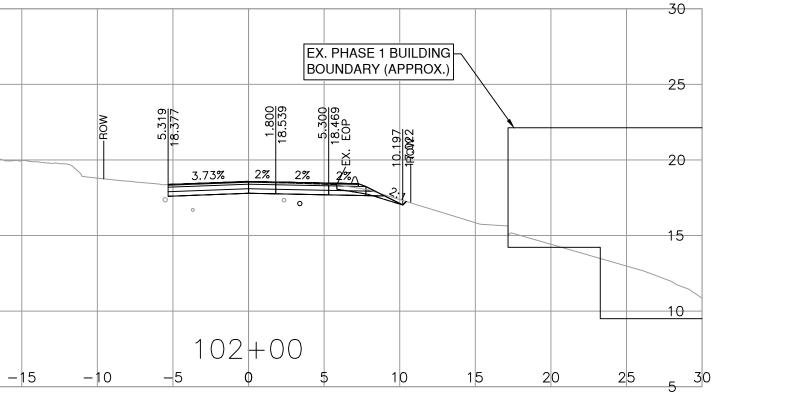
-25

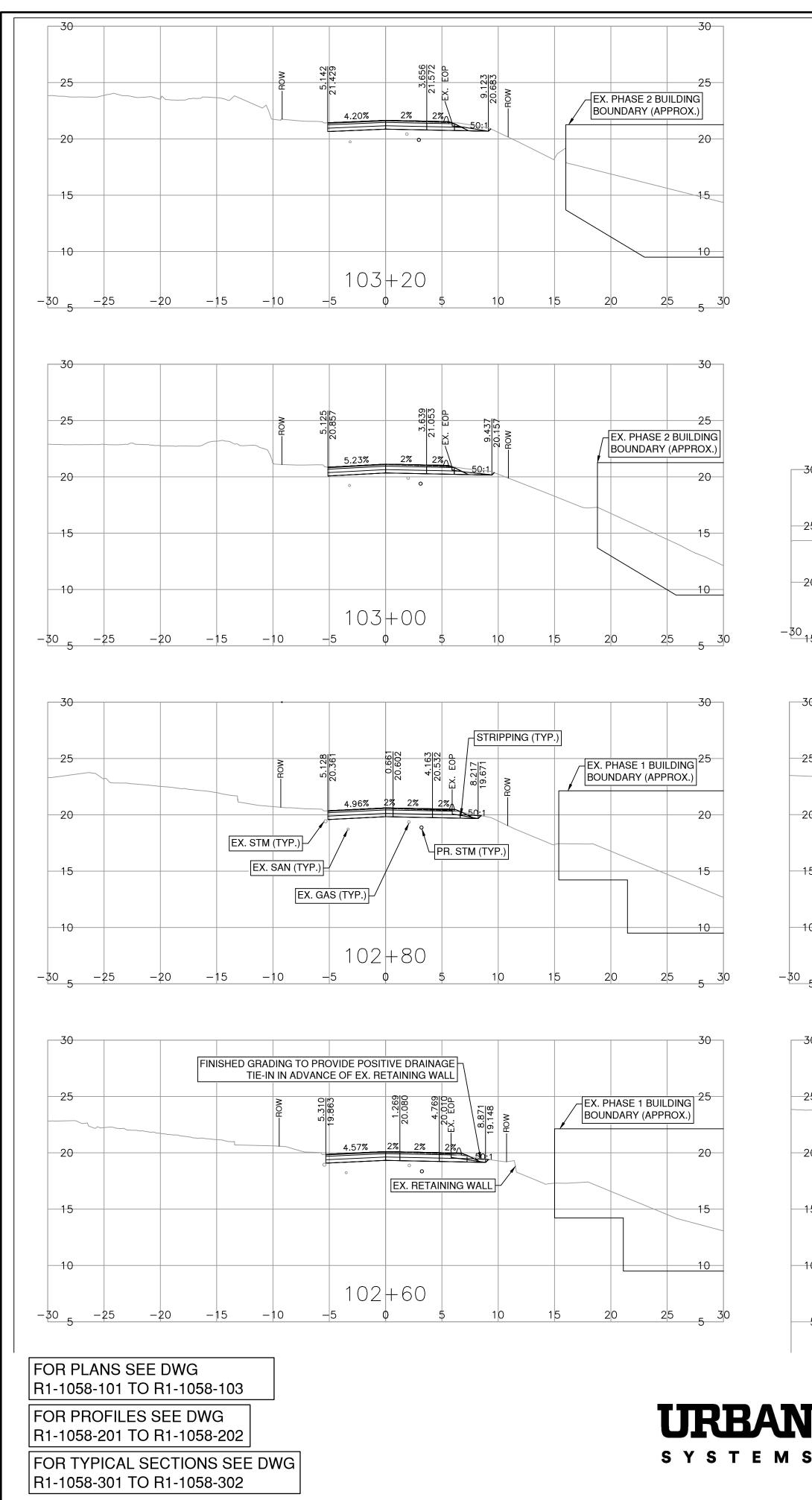
-20

-30 <u>5</u>









-30

	1			1				1	1	1		1	30
		4IN		014	0								
		10.414 22.535	5.607 22.491	3.652 22.664	ЕХ. ЕОР								25
		0.909	4.39%										20
			0	0									
			0		0								20
												<u>42.166</u> 10.707	15
												10	
													10
			103	+60									
-25	5 -20 -15	-10			5 1	0 15	2	20 2	25 3	50 3	35 4	10 4	45 <u>5</u>
		I	I	1	1	<u>I</u> I		1		1		1	<u> </u>
													30
			<u>35</u>	44	ЕОР								
			5.191 21.995	<u>3.654</u> 22.114	EX EX								25
	N		3.70%	2% 2	×								
			0	° 0									20
										833			
										11.183			15
													10
													5
			107	40									
	0 2	1:250	12m		FILENAME	R1-1058-10	02	BE	RITISH		ISTRY O		
	SCALE				PLOT DATE	2023-10	06	COI	RITISH LUMBIA		AND IN	FRASTR 1 COAST F	
	REV DATE		REVISIONS			NAME				HIGHV	VAY ENGI		
													ESIGNED
								DESIGNER				QUALITY C	ESIGNED CONTROL SURANCE

				ROW 5.187	5.U48	<u>3.650</u> 3.100		2			
-25					N 2.1%	1.57% 1.5	57% _A	NON NON		23.945 20.341	
					0	0	 			00	
20				1	07.1		<u></u>				
-30 -	25 –20	0 -15	5 –1		03+7 5 c	ン./80) 5	D 5 1	0 1	5 2	0 2:	5 <u>15</u> 30

TION		CROSS SECTION	ONS	6					
MATICS	HWY 7 / HWY 11 MISSION TRUCK REROUTING INTERSECTION IMPROVEMENTS								
A. HARRIS DATE		HWY 7							
ACMILLAN DATE <u>2023-09-29</u> J. BORCH DATE 2023-09-29	FILE NUMBER	PROJECT NUMBER	REG	DRAWING NUMBER	REV				
MENEZES DATE2023-09-29	1961.0504.03	13216-0001	1	R1-1058-1002					