

Coast Appraisal Manual

Effective January 15, 2009



This manual is intended for the use of individuals or companies when conducting business with the British Columbia Government. Permission is granted to reproduce it for such purposes. This manual and related documentation and publications, are protected under the Federal Copyright Act. They may not be reproduced for sale or for other purposes without the express written permission of the Province of British Columbia.

Table of Contents

1	Definitions and Interpretations	
	1.1 Definitions and Interpretations	1-2
2	Scope and Requirements	
	2.1 Terms of Reference	2-2
	2.1.1 Responsibility for Stumpage Determinations	2-2
	2.2 Numbering System	2-3
	2.2.1 Calculation Conventions	
	2.2.2 Cutblocks within a Cutting Authority Area	
	2.3 Cruise Information	
	2.4 Appraisal Data Submission	
	2.5 Appraisal Map	2-8
	Appraisals, Reappraisals and Quarterly Adjustments 3.1 Types of Determination 3.2 Appraisals 3.3 Reappraisals	3-3
	3.3.1 Changed Circumstances	
	3.3.1.1 Changed Circumstance Reappraisal Procedure	
	3.3.1.2 Effective Date of Changed Circumstance Reappraisal	
	3.3.2 Annual Reappraisal of Salvaca Lagging Styrmaga Potas	
	3.3.3 Annual Reappraisal of Salvage Logging Stumpage Rates	
	3.3.5 Annual Reappraisal of a Cutting Authority in a Controlled	3- /
	Recreation Area	
	3.3.6 Minister's Direction	
	3.3.6.1 Minister's Direction Procedure	
	3.4 Quarterly Adjustments	
	3.5 Fixed Rates and Extensions of Term	
	3.6 Correctable Errors	
	3.7 Redetermination of Stumpage Rate by Agreement	3-14
4	Estimated Winning Bid	
	4.1 Appraisal Methodology	4-2

	4.2 Market Pricing System (MPS) Variables	4-3
	4.2.1 Log Selling Prices	4-5
	4.2.1.1 Coniferous Timber	
	4.2.2 Log Grade Percentages	
	4.2.2.1 Billing History Record	
	4.2.2.2 Log Grade Percentage Criteria	
	4.2.2.3 Source of Log Grade Percentages for Each Cutting Authority	
	Area	4-10
	4.2.2.4 Damaged Timber	
	4.2.3 Stand Selling Price	
	4.2.3.1 Stand Selling Price Calculation	
	4.2.4 Haul Distance	
	4.2.5 Marine Log Transportation	
	4.2.5.1 Point of Appraisal	
	4.2.5.2 Appraisal Log Dump	
	4.2.5.3 Log Towing	
	4.2.5.4 Log Barging	
	4.3 Estimated Winning Bid (EWB) Equation	
	4.4 Specified Operations	
	4.4.1 Skyline	4-21
	4.4.2 Inland Water Transportation	
	4.4.3 Clayoquot Sound Operating Costs	
	4.4.4 Helicopter Single Standing Stem Selection	
	4.4.5 Destumping for Root Disease Control	
	4.4.6 Tree Crown Modification	
	4.4.7 Ecosystem Based Management Operating Costs	4-23
	4.5 Final Estimated Winning Bid	4-24
_		
J	Tenure Obligation Adjustments	
	5.1 Tenure Obligation Adjustment	5-2
	5.2 Forest Planning and Administration Cost	5-3
	5.2.1 Low Volume Cost	5-3
	5.3 Road Development Cost	5-4
	5.3.1 Road Development Cost Proration	5-5
	5.3.1.1 New Road Construction	5-6
	5.3.1.2 Road Reconstruction	
	5.3.1.3 Total Road Development Cost	
	5.3.2 Existing Roads	5-9
	5.3.2.1 Extended Road Amortization	
	5.3.3 Tabular Cost Estimates	
	5.3.3.1 New Road Construction	5-10
	5.3.3.2 Bridges and Culverts	5-11
	5.3.4 Non-tabular Cost Estimates	5-15
	5.3.4.1 Data Requirements	5-17

	5.4 Road Management Cost	5-18
	5.5 Road Use Charges	
	5.5.1 Land Use Charge	5-20
	5.6 Basic Silviculture Cost	5-21
	5.7 Low Grade Number	5-22
	5.8 Market Logger Cost	5-23
	5.8.1 Market Logger Cost	
	5.8.2 BC Timber Sales Infrastructure and Services	5-23
	5.8.3 Competitive Timber Sales Specified Operations Adjustment	5-23
	5.9 Return to Forest Management (RFM)	5-24
	5.10 Tenure Obligation Adjustment	5-25
6	Stumpage Rate Determination	
	6.1 Stumpage Rate Calculation for a Cutting Authority Entered into Under Section 20 of the Act	6.0
	6.1.1 Indicated Upset Stumpage Rate (IUSR)	
	6.1.2 Prescribed Minimum Stumpage Rate	
	6.1.3 Upset Stumpage Rate	
	6.1.4 Stumpage Rate	
	6.2 Stumpage Rate Calculation for a Cutting Authority Other than a Cutting	0-3
	Authority Entered into Under Section 20 of the <i>Act</i> or a Cutting	
	Authority for which a Stumpage Rate is Determined Under Chapter 7	6-4
	6.2.1 Indicated Rate (IR)	
	6.2.2 Prescribed Minimum Stumpage Rate	
	6.2.3 Reserve Stumpage Rate	
	6.2.4 Upset Stumpage Rate	
	6.2.5 Total Stumpage Rate	
	01210 1 otal Stampage Mate	
7	Miscellaneous Timber Pricing Policies	
	7.1 Average Stumpage Rates by District and Species	7-2
	7.2 Community Forest Agreements and Woodlot Licences	7-3
	7.2.1 Woodlot Licences with Cutting Authorities under MPS	
	7.3 Road Permits	7-5
	7.4 Salvage Logging Stumpage Rates	7-7
	7.4.1 Levies for Salvage Forestry Licences to Cut Cutting Authorities	7-8
	7.5 Cutting Authority Area With Less than 2 500 m ³ of Timber Volume	7-9
	7.6 Decked Timber	
	7.7 Linear Tenures	7-11
	7.8 Controlled Recreation Areas	
	7.8.1 CRA Stumpage Rate	
	7.9 Miscellaneous Stumpage Rates	7-13
	7.9.1 Marine Log Salvage	7-13

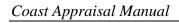
7.9.1.1 Beachcomb	7-13
7.9.1.2 Root Buck	
7.9.1.3 Wahleach Island Catchment Basin	
7.9.1.4 Deadhead Logs	7-13
Appendices	
Appendix I Equipment and Labour Rates	A-2
Appendix II Reconstruction and Replacement	
Appendix III Development Cost Proration	
Appendix IV Rock Mass Classification	A-6
Appendix V Appraisal Map Content	A-8
Appendix VI Appraisal Log Dumps	
Appendix VII Definition of 'Bankheight' Tabular Road Categories	A-28
Appendix VIII Non-Tabular Cost Estimates	
VIII.1 Non-Tabular Cost Estimates	A-29
VIII.2 Subgrade Construction	
VIII.3 Additional Stabilizing Material	
VIII.4 Additional Stabilizing Material Cost Estimate	
VIII.5 Capping	

Index

 \mathbf{v}

Tables

Table 2-1 Coast Timber Merchantability Specifications	2-5
Table 4-1: BC Albers Co-ordinates	
Table 4-2: Average Number of Bidders by Forest District	
Table 4-3: Billing History Record Dates	
Table 4-4: Billing History Record Dates	4-8
Table 4-5 Towing Points of Origin	4-18
Table 4-6 Barging Points of Origin	4-19
Table 5-1: Road Cost Estimates Expressed in Dollars per Kilometre of Road	
Length	5-11
Table 5-2: Log Bridge Cost Estimates Expressed in Thousands of Dollars	5-12
Table 5-3: Permanent/Portable Bridge Cost Estimates Expressed in	
Thousands of Dollars	5-14
Table 5-4: Culvert Cost Estimate	5-15
Table 5-5: Basic Silviculture Cost	5-21
Table 5-6: Forest District Low Grade Fractions by Timber Species	5-22
Table 7-1: Miscellaneous Stumpage Rates	7-14
Table 7-2: Special Forest Products Stumpage Rates	7-14
Table Appendix VIII-1: Construction Categories	A-30
Table Appendix VIII-2: Subgrade Construction Cost Estimates Expressed in	
Thousands of Dollars per Kilometre	A-32
Table Appendix VIII-3: Additional Loose Stabilizing Material Depths	
Expressed in Metres	A-34



This page is intentionally left blank.

Definitions and Interpretations

1

1.1 Definitions and Interpretations

In this manual:

- "Act" means Forest Act:
- "Anniversary date" means the annual recurrence of the month and day when the term of the cutting authority began;
- "Appraisal Data Submission (ADS)" means the information required by the person who determines the stumpage rate to determine the stumpage rate including a forest professional's signed submission in the form required by the director and any other information required by the regional manager or district manager.
- "Billing history record" means a record of log scale data derived from a record kept by the Timber Pricing Branch of log scale data reported on stumpage invoices issued by the Timber Pricing Branch for timber scaled under section 94 of the *Act*;
- "BCTS" means BC Timber Sales;
- **"BCTS licence"** means a timber sale licence entered into under section 20 of the *Act* or section 21 as it was before it was repealed;
- **"Bonus Bid"** means a bonus bid described in section 103(1)(d) of the *Act*;
- **"Bonus Offer"** means a bonus offer described in section 103(2) of the *Act*;
- "Coniferous cruise volume" means that part of the total net cruise volume which is coniferous timber;
- "Controlled Recreation Area" means controlled recreation area as defined in the *Resort Timber Administration Act*;
- "Cruise based" means a cutting authority where under section 106 of the *Act* the stumpage payable is calculated using information provided by a cruise of the timber conducted before the timber is cut;

"Cutting authority" means:

- (a) a cutting permit issued under a forest licence, a timber sale licence, a timber licence, tree farm licence, a community forest agreement, a community salvage licence, a woodlot licence, a master licence to cut, a forestry licence to cut, or woodland licence;
- (b) a timber sale licence that does not provide for the issuance of a cutting permit,

- (c) all other licences to cut, or
- (d) a road permit;
- "Cutting authority area" means the area where timber may be harvested under authority of;
 - (a) a cutting permit,
 - (b) a timber sale licence that does not provide for the issuance of a cutting permit,
 - (c) a licence to cut, or
 - (d) a road permit;
- "Deciduous timber" means timber that is any of the alder, birch, cottonwood and maple species;
- "Detailed engineering" means non-tabular;
- "Director" means director of Timber Pricing Branch of the Ministry of Forests, Lands and Natural Resource Operations;
- "District manager" means:
 - (a) Except as provided in paragraph (b) of this definition, the district manager or district manager's designate.
 - (b) Where the cutting authority area being appraised or reappraised is located in a controlled recreation area designated under the *Resort Timber Administration Act*, then district manager means an employee of the Ministry to whom the minister of Jobs, Tourism and Innovation has delegated the minister's powers and duties under section 2 of the *Resort Timber Administration Act*.
- "Effective Date" means, unless otherwise specified in the manual,
 - i. the date the stumpage rate is determined when required for advertising for competitive award, or
 - ii. the effective date of the cutting authority when the stumpage rate is determined for a cutting permit or a direct award licence;
- **"Executive Director, BCTS"** means Executive Director, BCTS or Executive Director, BCTS' designate;
- **"Forest Professional"** means a Registered Professional Forester (RPF) or a Registered Forest Technologist (RFT) or a special permit holder acting within the scope of their

permit, registered and in good standing with the Association of British Columbia Forest Professionals;

- **"Helicopter Selection"** means the harvesting of single trees within standing residual timber that have been felled and then removed using a helicopter;
- "Hogged Tree Material" means tree residues or by-products that have been shredded into smaller fragments by mechanical action and is made from post-harvest material where a waste assessment has been made. Where the post-harvest material is removed under a different tenure from the original cruise based cutting authority, a waste assessment is not required;
- "Immature coniferous timber" means coniferous timber that is younger than 121 years old:
- "Licensee" means the holder of a cutting authority;
- **"Low grade"** means grades 'X' and 'Y' of all species and 'U' grade hemlock and balsam;
- "Main Access Road" means a long-term (i.e., in use for more than ten years) mainline road that is tributary to the appraised cutting authority area, or is used to transport bulk fuels, supplies, equipment or harvesting crews necessary to carry out day-to-day harvesting activities on that area, and has an average stabilized subgrade width greater than seven metres;
- "Manual" means Coast Appraisal Manual;
- "Mature coniferous timber" means coniferous timber that is 121 years old or older;
- "Minister" means Minister of Forests, Lands and Natural Resource Operations;
- "Ministry" means Ministry of Forests, Lands and Natural Resource Operations;
- "**Net cruise volume**" means the gross volume of all species listed in section 4.2.3(1), plus alder, birch, cottonwood and maple in the cutting authority area minus the volume of decay, waste and breakage in that timber unless otherwise specified in the *Cruising Manual*;
- "Old growth coniferous timber" means coniferous timber that is 141 years old or greater;
- "Regional manager" means regional executive director of the Ministry or except for section 2.1.1(1)(a), regional executive director's designate;
- "**Regulations**" means regulations under the *Act*;

- "Remaining volume" means the total net cruise volume of a cutting authority area minus the total volume of timber in the billing history record of the cutting authority area on the effective date of the reappraisal of the cutting authority area;
- "Revenue Branch" means Timber Pricing Branch of the Ministry of Forests, Lands and Natural Resource Operations;
- "Road Permit" means road permit or the timber mark for a road permit that is associated with the applicable tenure listed in Section 115(1) of the *Act*;
- **"Scale Based"** means a cutting authority where under Part 6 of the *Act*, the stumpage payable is based on a scale of the timber harvested from the cutting authority area;
- "Second growth coniferous timber" means coniferous timber that is less than 141 years old;
- "Selling price zone 51" means the table of coast market pricing system log values for old growth coniferous timber, approved by the director, Timber Pricing Branch;
- "Selling price zone 52" means the table of coast market pricing system log values for second growth coniferous timber, approved by the director, Timber Pricing Branch;
- "Skyline" means any method of yarding where the logs are fully suspended above the ground by a short span, long span, or multi-span system using a carriage with standing or running lines;
- "Timber Pricing Branch" means Timber Pricing Branch of the Ministry of Forests, Lands and Natural Resource Operations;
- "Total net cruise volume" of a cutting authority area (tncv) is the product of the net cruise volume per hectare of the cutting authority area (ncv/ha) multiplied by the total merchantable timbered area to be harvested under the cutting authority (tmta). Expressed as an equation: tncv = $\frac{\text{ncv}}{\text{ha}}$ x tmta;
- "Tributary cutting authority area" means a cutting authority area from which timber must be transported over the road that is developed, or a cutting authority area to which bulk fuels, supplies, equipment and harvesting crews necessary to carry out the day-to-day harvesting activities on that area must be taken on a regular basis over the road that is developed;
- "Unit cost" means cost estimate expressed in dollars per cubic metre;

"Woodchips" means timber that has been cut into small pieces by a chipper and is made from post-harvest material where a waste assessment has been made. Where the post-harvest material is removed under a different tenure from the original cruise based cutting authority, a waste assessment is not required.

Scope and Requirements

2

2.1 Terms of Reference

1. Pursuant to section 105 of the *Act*, the provisions of this manual are the policies and procedures to be used in the determination, redetermination and variance of stumpage rates for Crown timber harvested in the Coast Forest Region (except Manning Park).

2.1.1 Responsibility for Stumpage Determinations

- 1. The following employees are authorized to determine, redetermine and vary rates of stumpage:
 - a. The Director, and employees of the Pricing Branch of the Ministry of Forests, Mines and Lands, and
 - b. Regional Managers, regional appraisal coordinators and employees of the regional revenue sections, of the Ministry of Natural Resource Operations.
- 2. The employees of the Timber Administration Section, Resource Development Branch of the Ministry of Natural Resource Operations are authorized to determine or redeterminem stumpage rates in accordance with section 7.8(1) or (2).

2.2 Numbering System

The following exemplifies the numbering system that is used in this manual.

1. = Chapter
1.1 or 1.1.1.1 = Section
1.1.1.1 (2) = Subsection.
Table 4-2 = Table 2 within chapter 4

2.2.1 Calculation Conventions

- 1. Every calculation required to be performed will be performed to the full capacity of a calculating machine with the results truncated at four places of decimals and rounded to two places.
- 2. A result from 5 to 9 will be rounded upward and a result from 1 to 4 will be rounded downward.
- 3. Each calculation of a tenure obligation adjustment or specified operation adjustment expressed in dollars per cubic metre will be rounded to the nearest cent.
- 4. Where a value is specified as a limit, for example a constraint or a requirement for an equation,
 - a. the value will be treated as an absolute value, and
 - b. an actual measurement or record will not be rounded before use unless otherwise specified in this manual.

2.2.2 Cutblocks within a Cutting Authority Area

- 1. All cutblocks within a cutting authority area must:
 - a. constitute a logical unit,
 - b. be tributary to the same appraised point of origin, and
 - c. be contained within the same timber supply block, or in the case of a cutting authority area under a tree farm licence, be contained within the same forest district.
- 2. Helicopter single standing stem selection as described in section 4.4.4 must not be combined with any other harvest method within the same cutting authority area.

3. Except as provided in subsection (2) of this section, there are no other restrictions on what types of harvest methods may be used in or which types of timber can be contained in a cutting authority area.

2.3 Cruise Information

- 1. A licensee or BCTS must gather and compile cruise data in accordance with the following Ministry of Forests, Mines and Lands publications and the coast timber merchantability specifications in Table 2-1:
 - a. Cruising Manual, (Cruising Manual web site: http://www.for.gov.bc.ca/hva/manuals/cruising.htm,
 - b. Cruise Compilation Manual.

http://www.for.gov.bc.ca/hva/manuals/cruisecompilation.htm

Table 2-1 Coast Timber Merchantability Specifications

Description		
The following coast timber merchantability specifications must be used in $% \left\{ 1,2,\ldots ,n\right\}$	all appraisals.	
Maximum stump height (measured from the top of the stump down to the highest ground level adjacent to the stump)	Mature 30.0 cm	Immature 30.0 cm
2. Minimum slab thickness for cedar only	15.0 cm	10.0 cm
3. Minimum top diameter (inside of the bark)	15.0 cm	10.0 cm
4. Minimum length of a log or slab	3.0 m	3.0 m

- 2. The licensee must provide, when requested by the district manager a photocopy of the tally sheets and an electronic version of the compilation in a format specified by the regional manager.
- 3. a. The cutting authority area will be appraised using the total net cruise volume of timber authorized for harvest in that area.
 - b. The total area of merchantable timber in the cutting authority area is obtained from the appraisal summary of the cruise compilation report.
- 4. If the licensee or BCTS modifies its application for a cutting authority the applicant must recompile the cruise data when any of compiled plots used in the cruise lie outside the boundaries of the proposed cutting authority area.
- 5. a. Where a boundary of a cutting authority area has been changed after the appraisal or reappraisal of the cutting authority area, every reappraisal of the cutting authority area must use the total net cruise volume of the cutting authority area as it is after the boundary has changed.

b. If, after a cruise compilation or recompilation was used for an appraisal or reappraisal, the total of all additions or deletions of areas containing merchantable timber made to the cutting authority area exceeds twenty-five hectares or twenty-five percent of the area containing merchantable timber, whichever is less, the entire cruise must be recompiled.

2.4 Appraisal Data Submission

The form of the appraisal data submission required by the director for the:

a. market pricing system using the Electronic Commerce Appraisal System (ECAS) may be found at;

http://www.for.gov.bc.ca/hva/ECAS/index.htm

b. miscellaneous timber pricing policies using the Miscellaneous Appraisal Data Submission (Misc ADS) may be found at;

http://www.for.gov.bc.ca/rco/revenue

2.5 Appraisal Map

The appraisal map must be completed in accordance with the requirements of Appendix V of this manual.

Appraisals, Reappraisals and Quarterly Adjustments

3

December 1, 2011 **Amendment No. 11** 3-1

3.1 Types of Determination

- 1. A stumpage rate is determined, redetermined or varied by:
 - a. an appraisal, reappraisal or a quarterly adjustment,
 - b. an Order-in-Council under section 105 of the Act, or
 - c. a procedure identified in chapter 7 of this manual.

3.2 Appraisals

- 1. Except where the sawlog stumpage rate or an upset stumpage rate is determined in Chapter 7:
 - a. an appraisal is a process used to determine a stumpage rate for a cutting authority area using the manual in effect on the effective date of the cutting authority.
 - b. the appraisal is effective on the effective date of the cutting authority.
- 2. A licensee or BCTS shall submit an appraisal data submission to the district manager when the licensee or BCTS makes an application for a cutting authority.
- 3. The district manager may require the licensee or BCTS to complete and submit an estimated stumpage rate calculation for both helicopter and cable methods of harvesting when the district manager is not satisfied that the method proposed by the licensee or BCTS is the only method that is suitable for the area intended to be harvested.
- 4. The district manager may review the appraisal data submission of the licensee or BCTS, and may inform the licensee or BCTS of any omissions, errors or provisions of the manual that, in the opinion of the district manager, the signing RPF or RFT may not have considered. The licensee or BCTS signing RPF or RFT may consider the district manager's information and may revise the appraisal data submission.
- 5. The district manager shall give any information supplied by the licensee or BCTS under this section to the person who determines the stumpage rate together with any other information that the district manager considers relevant to the appraisal.
- 6. The person who determines the stumpage rate may review the appraisal data submission of the licensee or BCTS, and information supplied by the district manager and may inform the licensee or BCTS of any omissions, errors or provisions of the manual that, in the opinion of the person who determines the stumpage rate, the signing RPF or RFT may not have considered. The licensee or BCTS signing RPF or RFT may consider the information and may revise the appraisal data submission.
- 7. The person who determines the stumpage rate shall consider:
 - a. the information provided by the licensee or BCTS and the district manager, and
 - b. any information available to the person who determines the stumpage rate that is relevant to the appraisal.
- 8. Regional revenue staff will notify:
 - a. BCTS of the upset stumpage rate determination, or
 - b. except for Section 20 timber sale licensees, all other licensees of the stumpage rate determination.

3.3 Reappraisals

- 1. Where these policies and procedures require a reappraisal to be performed, the stumpage rate must be redetermined in accordance with the relevant policies and procedures that are or were in effect as the case may be on the effective date of the reappraisal.
- 2. Except as provided in subsection (3) of this section or sections 3.3.1(1)(d), 3.3.1(2)(d), 3.3.2, 3.3.3, 3.3.4 or 3.3.5 or otherwise directed by the Minister under section 3.3.6, a reappraisal is a complete reassessment of the cutting authority area at the time of the reappraisal by the person who determines the stumpage rate taking into account:
 - a. A revised appraisal data submission submitted by the licensee in accordance with this manual,
 - b. Information available to the person who determines the stumpage rate.
- 3. At the time of a reappraisal, non-tabular cost estimates made in the appraisal of a cutting authority area may be re-estimated once after works have been constructed in accordance with section 5.3.4.
- 4. Road development costs originally estimated using ministry approved competitive bids may not be re-estimated in a reappraisal.

3.3.1 Changed Circumstances

- 1. A changed circumstance on or in relation to a cutting authority area where the effective date of the most recent appraisal or reappraisal of the cutting authority area prior to the circumstance was prior to June 1, 2006 means a circumstance where:
 - a. (i) The licensee or a contractor working on the licensee's behalf has harvested or will harvest at least twenty-five percent of the volume of timber on the cutting authority area using a harvest method that is different from the harvest method used in the most recent appraisal or reappraisal of the cutting authority area, and
 - (ii) the different harvest method when taken into account in a changed circumstance reappraisal will produce the highest stumpage rate within the meaning of section 4.1.
 - b. There will be a difference of at least twenty-five percent between the total road development unit cost in the changed circumstance reappraisal and the total road development unit cost that was used in the most recent appraisal or reappraisal where this difference results from circumstances other than a change in the manual or a change as a result of a stumpage adjustment.
 - c. land containing merchantable timber has been either added to or deleted from the cutting authority area since the most recent cruise compilation or

recompilation that was used in that most recent appraisal or reappraisal that exceeds either:

- (i) twenty-five hectares or
- (ii) twenty-five percent of the area of the cutting authority area as it was prior to the addition or deletion of the land, or
- d. at least twenty-five percent of the total net cruise volume that was used in the most recent appraisal or reappraisal of the cutting authority area has been suddenly and severely damaged, unless the timber was damaged by a fire for which the licensee was responsible and the licensee failed to comply with the *Wildfire Act and Regulations*.
- 2. A changed circumstance on or in relation to a cutting authority area where the effective date of the most recent appraisal or reappraisal of the cutting authority area prior to the circumstance was on or subsequent to June 1, 2006 means a circumstance where:
 - a. (i) The licensee or a contractor working on the licensee's behalf has harvested or will harvest at least fifteen percent of the volume of timber on the cutting authority area using a harvest method that is different from the harvest method used in the most recent appraisal or reappraisal of the cutting authority area, and
 - (ii) the different harvest method when taken into account in a changed circumstance reappraisal will produce the highest stumpage rate within the meaning of section 4.1.
 - b. There will be a difference of at least fifteen percent between the total road development unit cost in the changed circumstance reappraisal and the total road development unit cost that was used in the most recent appraisal or reappraisal where this difference results from circumstances other than a change in the manual or a change as a result of a stumpage adjustment.
 - c. land containing merchantable timber has been either added to or deleted from the cutting authority area since the most recent cruise compilation or recompilation that was used in that most recent appraisal or reappraisal that exceeds either:
 - (i) fifteen hectares or
 - (ii) fifteen percent of the area of the cutting authority area as it was prior to the addition or deletion of the land, or
 - d. at least fifteen percent of the total net cruise volume that was used in the most recent appraisal or reappraisal of the cutting authority area has been suddenly and severely damaged, unless the timber was damaged by a fire for which the licensee was responsible and the licensee failed to comply with the *Wildfire Act and Regulations*.

- 3. The licensee must notify the district manager immediately of a changed circumstance.
- 4. Where the district manager believes that a changed circumstance has occurred, the district manager will notify the licensee of that belief.
- 5. A cutting authority area other than a cutting authority area that is the subject of a road permit or a cutting authority with fixed rates, must be reappraised when a changed circumstance has occurred.
- 6. Where a cutting authority area is reappraised because of a changed circumstance, any bonus bid in existence prior to the reappraisal does not change and remains in effect.

3.3.1.1 Changed Circumstance Reappraisal Procedure

- 1. Where the cutting authority area must be reappraised because of a changed circumstance, the licensee shall submit to the district manager an appraisal data submission.
- 2. Thereafter, the reappraisal procedure shall be the procedure required by section 3.2(2) through 3.2(8).

3.3.1.2 Effective Date of Changed Circumstance Reappraisal

- 1. Except as provided in subsections (3) and (4) of this section, the effective date of the reappraisal required under section 3.3.1(1) is the first day of the month following the date of the licensee's notification to the district manager or the district manager's notification to the licensee that a changed circumstance has occurred.
- 2. Except as provided in subsections (3) and (4) of this section, a reappraisal because of a changed circumstance under section 3.3.1(2) is effective on the day after the effective date of the most recent appraisal or reappraisal of the cutting authority area prior to the changed circumstance reappraisal.
- 3. Where the changed circumstance is because of an amendment to the cutting authority area referred to in subsection 3.3.1 (1)(c) or 3.3.1(2)(c), the reappraisal is effective on the first day of the month following the date that the district manager approves the amendment.
- 4. Where the changed circumstance is a result of sudden and severe damage referred to in subsection 3.3.1(1)(d) or 3.3.1(2)(d), the effective date of the reappraisal is the first day of the month following the date when the event that caused the sudden and severe damage stopped on the cutting authority area.

3.3.2 Annual Reappraisal of a Road Permit

1. Subject to section 7.3, a cutting authority area that is the subject of a road permit must be reappraised effective February 1st of every year.

2. The stumpage rate determined under subsection (1) of this section will be a fixed stumpage rate until the cutting authority area is reappraised.

3.3.3 Annual Reappraisal of Salvage Logging Stumpage Rates

- 1. Except where a cutting authority requires the payment of a bonus bid or a bonus offer, where the stumpage rate for a cutting authority has been determined under section 7.4, the cutting authority area authorized for harvest under that cutting authority must be reappraised effective March 1st of every year.
- 2. A stumpage rate determined under subsection 1 of this section will be a fixed stumpage rate between the time that the cutting authority area is reappraised and the time that it is subsequently reappraised.

3.3.4 Annual Reappraisal of a Linear Tenure

- 1. Subject to section 7.7, a cutting authority area that is the subject of a linear tenure must be reappraised effective March 1 of every year.
- 2. A stumpage rate determined under subsection (1) of this section will be a fixed stumpage rate until the cutting authority area is reappraised.

3.3.5 Annual Reappraisal of a Cutting Authority in a Controlled Recreation Area

- 1. Subject to section 7.8, a cutting authority area within a controlled recreation area must be reappraised annually on the anniversary date of the cutting authority.
- 2. A stumpage rate determined under subsection (1) of this section will be a fixed stumpage rate until the cutting authority area is reappraised.

3.3.6 Minister's Direction

- 1. The Minister may direct:
 - a. a determination, redetermination or variance of a stumpage rate at any time, and that
 - b. the determined, redetermined or varied stumpage rate will be effective on any future date.

3.3.6.1 Minister's Direction Procedure

- 1. If requested by the person responsible for stumpage determinations, the licensee shall submit to the district manager an appraisal data submission within forty-five days of the request.
- 2. Thereafter, the procedure for determining, redetermining or varying a stumpage rate under section 3.3.6 shall be the same procedure as that required by subsections 3.2 (3) through 3.2 (8) except as may otherwise be directed by the minister.

3.4 Quarterly Adjustments

- 1. Unless a cutting authority, previous manual, or a provision of this manual specifies that the stumpage rates of a cutting authority are fixed, the stumpage rate of a cutting authority is adjusted quarterly on January 1, April 1, July 1, and October 1 of each year.
- 2. a. At the time of the quarterly adjustment referred to in subsection (1) of this section, the stumpage rate will be recalculated in accordance with the equations applicable for the appraisal effective date and the appraisal data submission which was used in the most recent appraisal or reappraisal. The log selling prices and CPI effective for the month of the adjustment will be used in the calculation of the adjustment. All other data, including the estimated number of bidders, will remain unchanged.
 - b. The procedure referred to in this subsection is conducted each quarter until the cutting authority area is reappraised or the cutting authority expires.

3.5 Fixed Rates and Extensions of Term

Timber Sale Licences

- 1. A fixed stumpage rate for a timber sale licence means that the upset stumpage rate and bonus bid will not change during the term of the timber sale licence and all extensions, except where:
 - a. a reappraisal is done under section 3.3.1(d) due to sudden and severe damage, or
 - b. a reappraisal is done under section 3.3.6 due to the Minister's direction.
- 2. Every timber sale licence entered into under section 20 of the *Act* that was advertised on or after November 1, 2003 must have a fixed stumpage rate.
- 3. Notwithstanding anything to the contrary in this manual, a fixed stumpage rate for a timber sale licence may not be corrected where there has been an error in the appraisal.

Woodlots

- 4. a. The stumpage rate for a cutting authority issued under a woodlot licence shall be an adjusting stumpage rate unless:
 - i) the stumpage rate for the cutting authority is changed to a non-adjusting stumpage rate under this section,
 - ii) the cutting authority is a road permit, or
 - iii) the cutting authority stumpage rates were calculated under section 7.2, 7.3 or section 7.4.
 - b. A licensee may choose to have an adjusting stumpage rate changed to a non-adjusting stumpage rate under this subsection by giving written notice of that choice to the regional appraisal coordinator.
 - c. Where the licensee gives notice to the regional appraisal coordinator of that choice, the adjusting stumpage rate shall become a non-adjusting stumpage rate based on the following criteria:
 - i) if the licensee gives written notice to the regional appraisal coordinator within 21 days of receipt of the stumpage advisory notice, the non-adjusting stumpage rate will be the stumpage rate in effect on the effective date of the cutting authority, or

- ii) if the licensee gives written notice to the regional appraisal coordinator later than 21 days following receipt of the stumpage advisory notice, the non-adjusting stumpage rate will be the stumpage rate in effect three weeks after the regional appraisal coordinator receives the notice.
- d. On the date that the stumpage rate becomes a non-adjusting stumpage rate, the stumpage rate for the cutting authority continues to be the stumpage rate of the cutting authority that was in effect on that date.
- e. Where a stumpage rate is changed from an adjusting stumpage rate to a non-adjusting stumpage rate, the stumpage rate for the cutting authority shall not change for the term of the cutting authority and all extensions from the date that the stumpage rate is changed to a non-adjusting stumpage rate, except where the cutting authority area is reappraised under section 3.3.1(d) or under section 3.3.3.

Average Stumpage Rates by District and Species

5. Where the stumpage rate for a cutting authority has been determined under section 7.1, 7.5 or section 7.6 and the term of the cutting authority is extended, the stumpage rate shall not change during the term of the cutting authority and all extensions.

Miscellaneous Stumpage Rates

6. Except where miscellaneous stumpage rates are otherwise specified in a cutting authority the miscellaneous stumpage rates applicable to timber under section 7.7 are the rates that are in effect on the date that the timber is scaled.


3.6 Correctable Errors

- 1. In this section, a correctable error means:
 - a. an error made by a Ministry employee in selecting or transcribing the correct log grade source, or
 - b. a stumpage adjustment calculation that has not been made by using a stumpage appraisal parameter in effect on the effective date of the stumpage adjustment.
- 2. Where a person believes that a correctable error has been made in a stumpage determination, that person shall give written notice of the correctable error as follows:
 - a. in the case of an appraisal or a reappraisal, the notice shall be given to the regional manager, and in the case of a quarterly adjustment, the notice shall be given to the director, and
 - b. the notice shall identify the stumpage determination, the correctable error, and the cause of the correctable error to the extent reasonably possible.
- 3. The regional manager or the director, upon receipt of the notice shall determine whether or not a correctable error was made.
- 4. Where the regional manager or the director determines that a correctable error has not been made, the person who determined the stumpage rate or director shall notify the person who gave the notice of the correctable error.
- 5. Where the regional manager or the director determines that a correctable error has been made, then:
 - a. the regional manager or the director will notify the person who gave the notice of the correctable error.
 - b. the regional manager or the director will take reasonable steps to ensure that all licensees who may have been affected by a similar correctable error are informed of the decision, and
 - c. (i) where the regional manager determines that a correctable error has been made in an appraisal or a reappraisal the cutting authority area shall be reappraised to correct the error by the person who determined the stumpage rate, using the procedure under subsections 3.2(7) to 3.2 (8), and,
 - (ii) the effective date of the reappraisal shall be the first day of the month following the date on which the notice of the correctable error was received by the regional manager.
 - d. (i) where the director has determined that a correctable error has been made in the calculation of a quarterly stumpage adjustment, the adjustment must be

- correctly recalculated unless the cutting authority, the appraisal manual or the application and tender for a timber sale licence specifies that the stumpage rate is fixed, and,
- (ii) the effective date of the redetermined rate shall be the first day of the month following the date on which the notice of the correctable error was received by the director.

3.7 Redetermination of Stumpage Rate by Agreement

- 1. Where, within twenty-one days of the date of a Stumpage Advisory Notice, the person to whom the Notice has been sent and an employee authorized to redetermine a stumpage rate under section 2.1.1 of this manual agree, the stumpage rate set out in the Notice, hereinafter referred to as the original stumpage rate, may be redetermined by the employee, and the redetermined stumpage rate shall be effective on the effective date of the original stumpage rate.
- 2. The twenty-one day period referred to in subsection (1) of this section may be extended by agreement between the person to whom the Notice has been sent and the employee.



Ministry of Forests and Range

This page is intentionally left blank.

Estimated Winning Bid

4

4.1 Appraisal Methodology

- 1. Except as provided in section 6.1 and chapter 7, the licensee must submit an appraisal data submission for the cutting authority area that is capable of being used to produce the highest stumpage rate for the cutting authority area.
- 2. Except as provided in section 6.1 and chapter 7, the person who determines the stumpage rate must estimate the stumpage rate for a cutting authority area in a manner that will produce the highest stumpage rate for the cutting authority area.
- 3. For each part of the cutting authority area, the person who determines the stumpage rate must use the procedures in this manual that must be used for the harvest method that produces the highest stumpage rate other than a method that the district manager states is unsuitable for that part of the cutting authority area.
- 4. Regardless of the harvest method that the holder of a cutting authority uses or intends to use on the cutting authority area or a part of the cutting authority area, or any other fact or law pertaining to the harvest method to be used, the district manager when deciding whether a harvest method is unsuitable may only consider:
 - a. the physical features and terrain stability of the cutting authority area and the areas through which access to the cutting authority area may be gained,
 - b. the physical features of the areas outside of the cutting authority area that may be affected by the harvesting in or the transportation of the timber from the cutting authority area,
 - c. visual quality objectives, and
 - d. public safety.

4.2 Market Pricing System (MPS) Variables

STUMPAGE PRICE The stumpage price for the cutting authority expressed in \$/m³.

ALP Average coniferous log selling price estimate expressed in \$/m³.

This is based upon a consideration of log grades and species for the cutting authority area, and schedules of log market values

collected and published by the Revenue Branch.

DFIR2G If selling price zone in the appraisal data submission is 52, then

DFIR 2G is the fraction of the coniferous cruise volume that is Douglas-fir. If the selling price zone is not 52, then DFIR 2G = 0.

DFIR2G is in decimal form, rounded to 2 decimal places.

HEMBAL The fraction of the coniferous cruise volume that is hemlock and

balsam. HEMBAL is in decimal form, rounded to 2 decimal places.

SLOPE The average side slope percentage for that part of the cutting

authority area that will not be helicopter yarded.

NHSVPH Non-helicopter selection volume per hectare is the cruise volume

of coniferous timber per hectare for that part of the cutting authority area that will not be harvested by a helicopter selection method or helicopter single standing stem selection. NHSVPH is expressed

in m³/ha and is rounded to 2 decimal places.

HS The fraction of the total net cruise volume, including deciduous

volume, of timber in a cutting authority area that will be harvested by a helicopter selection method (excluding helicopter single standing stem selection). HS is in decimal form, rounded to 2

decimal places.

HSSSS The fraction of the total net cruise volume, including deciduous

volume, of timber in a cutting authority area that will be harvested by helicopter single standing stem selection (section 4.4.4). HSSSS is in decimal form, rounded to 2 decimal places.

VPH [1 – (HS + HSSSS)] → NHSVPH + (HS + HSSSS) → 442

VPH is expressed in m³/ha and is rounded to 2 decimal places.

PIECESIZE The cruise coniferous net volume per 10 m log. PIECESIZE is

expressed in m³ and is rounded to 2 decimal places.

HELI The fraction of the total net cruise volume, including deciduous

volume, of timber in a cutting authority area that must be helicopter yarded or yarded by skyline where logs are fully suspended more than 600 m in a straight line to the centre of the closest possible landing. This is calculated by dividing the total volume of timber that must be helicopter yarded or skyline yarded over 600 m by the total net cruise volume of the cutting authority area. HELI is in

decimal form, rounded to 2 decimal places.

VOL That part of the total net cruise volume in the cutting authority area

that is coniferous timber except that where the cutting authority is a timber licence or is issued under a licence with an AAC greater than 10 000 m^3 , then VOL = 22 158. VOL is expressed in m^3 ,

rounded to the nearest whole number.

CPI Monthly BC Consumer Price Index (CANSIM 326-0020, 2002 =

100) multiplied by 1.1787.

CPIF CPI divided by 109.3.

ISOLATED An isolated cutting authority area is one where all parts of the

cutting authority area are not connected, or the service landings used to support the yarding of timber from a cutting authority area by helicopter are not connected, by a road suitable for motor vehicles to the centre of the nearest community. The nearest community must be a city, district municipality, town or village and must have retail food and gasoline services located nearby. This includes all communities serviced by public ferry. ISOLATED = 1 if

cutting authority area is isolated, otherwise ISOLATED = 0.

LOCATION The net cruise volume weighted average straight line distance

based on a BC Albers projection measured in kilometres between the geographic centre of each part of a cutting authority area and the latitude and longitude co-ordinate listed in table 4-1 (which lists the major centres) that is closest to that part of the cutting authority

area.

OG If selling price zone in the appraisal data submission is not 52, then

OG = 1, otherwise OG = 0.

2G If selling price zone in the appraisal data submission is 52, then

2G = 1, otherwise 2G = 0.

Table 4-1: BC Albers Co-ordinates

BC Albers			
Northing	Easting	At or Near	Code
555,923	1,053,751	Campbell River	CARV
471,591	1,297,829	Chilliwack	CHWK
1,042,589	957,885	Houston	HOUS
580,589	1,373,908	Merritt	MERR
463,314	1,149,638	Nanaimo	NANA
1,041,636	719,914	Prince Rupert	PRRU
1,060,362	832,121	Terrace	TERR
476,584	1,211,198	Vancouver	VANC
381,554	1,196,533	Victoria	VICT

GAMBDIST POA distance is the average straight line distance based on a BC

Albers projection, weighted by net cruise volume, between the geographic centre of each cutblock in the cutting authority area and Gambier Island. GAMBDIST is measured and rounded to the

nearest kilometre.

The Gambier Island BC Albers co-ordinate is northing 499,955 and

easting 1,185,166.

DISTAVGNBID The average number of bidders for the forest district within which

the cutting authority area is located is listed in Table 4-2.

AUC2008 2008 Auctions dummy variable.

AUC2008 = 1.

Table 4-2 Average Number of Bidders by Forest District

Forest District	Average Number of Bidders		
Haida Gwaii Forest District	3.42		
Chilliwack Forest District	3.15		
Squamish Forest District	3.52		
Sunshine Coast Forest District	3.44		
South Island Forest District	5.34		
Campbell River Forest District	5.70		
North Island- Central Coast Forest District	4.13		
North Coast Forest District	3.64		

4.2.1 Log Selling Prices

1. The Revenue Branch shall:

- a. Compile invoiced free on board log market values using prime, domestic, arm's-length sales reported to the Revenue Branch prior to sixty days before the stumpage rate adjustment date that have occurred in areas adjacent to:
 - i. the Strait of Georgia;
 - ii. the Strait of Juan de Fuca;
 - iii. Alberni Inlet east of a line drawn south from Amphitrite Point;

- iv. Johnstone Strait:
- v. the Queen Charlotte Strait south of a line drawn west from Cape Caution; and
- vi. Fraser River west of the bridge at the confluence of the Pitt River.
- b. Subject to subsection 2 of this section compile schedules of average log market values by species and log grade using sales data for each one-month reporting period. The data shall be summarized into a three-month schedule of average log market values by species and log grade for old growth timber stumpage rate determinations. A three-month schedule of average log market values by species and log grade for second growth stumpage determinations shall also be produced. These schedules can be found at:

http://www.for.gov.bc.ca/hva/parameters.htm

- 2. The volumes and prices of alder, birch, cottonwood and maple shall not be included in the schedules of average log market values.
- 3. The director shall approve schedules of average log market values for use in stumpage appraisals, reappraisals and quarterly adjustments.

4.2.1.1 Coniferous Timber

- 1. The volume of old growth coniferous timber and the volume of second growth coniferous timber in a cutting authority area will each be compiled from the timber cruise of the cutting authority area on a tree by tree basis.
- 2. Where the volume of second growth coniferous timber in a cutting authority area is at least eighty percent of the volume of all of the coniferous timber in that cutting authority area, the cutting authority area will be appraised and reappraised as if all of the coniferous timber in that cutting authority area were second growth coniferous timber.

4.2.2 Log Grade Percentages

Log grade percentages are obtained for each species of timber in each cutting authority area being appraised or reappraised as described in section 4.2.2.1, 4.2.2.2, 4.2.2.3, 4.2.2.3.1, 4.2.2.3.2 and 4.2.2.4.

4.2.2.1 Billing History Record

1. Except as provided in sections 4.2.2.2, and 4.2.2.4, the billing history record that will be used in an appraisal or reappraisal of a cutting authority area will be determined using either Table 4-3 or Table 4-4 as may be required by this manual.

- 2. The date of issue of a stumpage invoice shall determine the period for which the log scale data in that invoice will be included in a billing history record.
- 3. Except as provided in sections 4.2.2.3.1(6) and 4.2.2.3.2(8), the billing history record shall be for a period of two years.

Table 4-3: Billing History Record Dates

Column 1 Date of Appraisal or Reappraisal	Column 2 Billing History Record Ends on the Preceding
January 1 to March 31	November 30
April 1 to June 30	February 28/29
July 1 to September 30	May 31
October 1 to December 31	August 31

- 4. Except as provided in subsection (6) of this section, where the effective date of the appraisal or reappraisal falls within the period of the year listed in Column 1 of Table 4-3, the two-year billing history record shall be for the two-year period ending on the corresponding date in Column 2 of Table 4-3 which immediately precedes the effective date of the appraisal or reappraisal.
- 5. Where the log grade percentages must be determined in accordance with section 4.2.2.3.1(6) or 4.2.2.3.2(8) and the effective date of an appraisal or reappraisal falls within the period of the year listed in Column 1 of Table 4-3, the five-year billing history record shall be for the five-year period ending on the corresponding date in Column 2 of Table 4-3 which immediately precedes the effective date of the appraisal or reappraisal.
- 6. Where the log grade percentages must be determined in accordance with section 4.2.2.2(6) and where the effective date of the appraisal or reappraisal falls within the period of the year listed in Column 1 of Table 4-4, the two-year billing history record shall be for the two-year period ending on the corresponding date in Column 2 of Table 4-4 which immediately precedes the effective date of the appraisal or reappraisal.

Table 4-4: Billing History Record Dates

Column 1 Date of Appraisal or Reappraisal	Column 2 Billing History Record Ends on the Preceding	
January 1 to 31	November 30	
February 1 to 28/29	December 31	
March 1 to 31	January 31	
April 1 to 30	February 28/29	
May 1 to 31	March 31	
June 1 to 30	April 30	
July 1 to 31	May 31	
August 1 to 31	June 30	
September 1 to 30	July 31	
October 1 to 31	August 31	
November 1 to 30	September 30	
December 1 to 31	October 31	

4.2.2.2 Log Grade Percentage Criteria

The person who determines the stumpage rate will apply the following criteria when determining the log grade percentages to be used for the cutting authority area being appraised or reappraised:

- 1. The log grade percentage is the percentage by volume that a log grade is of the total net cruise volume for the species of timber being considered.
- 2. Except as provided in subsections (5) and (6) of this section and section 4.2.2.4, the log grade percentages for a species of timber are derived from the billing history record.
- 3. The source of log grade percentages may vary by species of timber.
- 4. (a) Except as provided in paragraph (b) of this subsection, before a two year billing history record for a species of timber can be used in an appraisal or reappraisal, the volume of that species of timber in that two year billing history record must be at least 25 percent of the net cruise volume of that species in

- the cutting authority area being appraised or reappraised, or 2 000 m³, whichever is greater.
- (b) Where the cutting authority area being appraised or reappraised is outside of a tree farm licence area and has been authorized for harvest under a cutting authority issued under a timber licence, then before a two-year billing history record for a species of timber can be used in an appraisal or reappraisal the volume of that species of timber in the two-year billing history record must be at least 25 percent or 2 000 m³ for each species of timber that comprises at least 20 percent of the cutting authority area's total net cruise volume.
- 5. The log grade percentages for each species of timber will be derived from the cruise compilation algorithm predictions when:
 - (a) the cutting authority area being appraised or reappraised is authorized for harvesting under a cutting authority that has been issued under a woodlot licence, or
 - (b) The entire net cruise volume of the cutting authority area being appraised or reappraised will be harvested using helicopter single standing stem selection.

6. Where:

- (a) at least eighty percent of the timber in a cutting authority area being appraised or reappraised is second growth coniferous timber, or
- (b) the cutting authority area is not a cutting authority area referred to in subsection (5) of this section and the timber in the cutting authority area has been authorized for harvest under:
 - i. a cutting permit entered into with a timber sales manager,
 - ii. a licence that is entered into with a timber sales manager,
 - iii. a cutting permit issued under a replaceable timber sale licence, or
 - iv. a cutting authority issued under a licence awarded under section 47.3 of the *Forest Act*.

the log grade percentages for each species of timber will be derived from,

- (c) the two year billing history record, if the two-year billing history record for that cutting authority includes at least 25 percent of the cutting authorities' net cruise volume of that species or 2 000 m³, whichever is greater, or
- (d) the cruise compilation algorithm predictions, where the two year billing history record for that cutting authority does not include at least 25 percent of the cutting authorities' net cruise volume of that species or 2 000 m³, whichever is greater.

- 7. Where a forest licence is subdivided or forest licences are consolidated into one or more forest licences under section 19 of the *Act*, then for a period of two years after the date of the subdivision or consolidation the log grade percentages for a cutting authority area being appraised or reappraised that are determined under section 4.2.2.3.2 will be the combined billing history record of the licence or licences that existed before the subdivision or consolidation and that exist after the subdivision or consolidation.
- 8. Where a tree farm licence is subdivided or tree farm licences are consolidated into one or more tree farm licences under section 39 of the *Act*, then for a period of two years after the date of the subdivision or consolidation the log grade percentages for a cutting authority area being appraised or reappraised that are determined under section 4.2.2.3.1 will be the combined billing history record of the licence or licences that existed before the subdivision or consolidation and that exist after the subdivision or consolidation.

4.2.2.3 Source of Log Grade Percentages for Each Cutting Authority Area

- 1. Except for those harvest methods, cutting authorities or cutting authority areas referred to in subsection 4.2.2.2(5), 4.2.2.2(6), and 4.2.2.2(7) the log grade percentages for each species of timber for the cutting authority area being appraised or reappraised will be determined in accordance with:
 - a. Section 4.2.2.3.1, where the cutting authority area is entirely within the geographic boundaries of one tree farm licence, or
 - b. section 4.2.2.3.2, where the cutting authority area is entirely within the geographic boundaries of one timber supply area.

4.2.2.3.1 Log Grade Percentages for a Cutting Authority Area Within the Geographic Boundaries of a Tree Farm Licence

Where the cutting authority area being appraised or reappraised is entirely within the geographic boundaries of a single tree farm licence area, the log grade percentages for the cutting authority area will be determined in the following manner:

- 1. a. Where at least eighty percent of the timber in the cutting authority area is second growth coniferous timber, the log grade percentages for that cutting authority area will be determined in accordance with the requirements of subsection 4.2.2.2(6).
 - b. Where at least eighty percent of the timber in the cutting authority area is not comprised of second growth coniferous timber, the person determining the stumpage rate will proceed to subsection 2 of this section.
- 2. a. Where the cutting authority area is the only cutting authority area in the

- cutting authority and is entirely within the geographic boundaries of a single timber licence, the person determining the stumpage rate will proceed to subsection 3 of this section.
- b. Where subsection 2 (a) of this section is not applicable, the person determining the stumpage rate will proceed to subsection 4 of this section.
- 3. a. Where the species being considered has a billing history record for cutting permits issued under the timber licence under which the cutting permit that authorizes harvesting on the cutting authority area being appraised or reappraised has been issued that meets the criteria of subsection 4.2.2.2(4), then that billing history record will be the source of the log grade percentages for that species.
 - b. Where there is no such billing history record, the person determining the stumpage rate will proceed to subsection 4 of this section.
- 4. a. Where the species being considered has a billing history record derived from cutting permits issued under the tree farm licence or licence to cut and their associated road permits authorizing harvest in that part of the tree farm licence area that lies within the geographic boundaries of the forest district that contains the cutting authority area being appraised or reappraised and that billing history record meets the criteria of subsection 4.2.2.2(4), then that billing history record will be the source of the log grade percentages for that species.
 - b. Where there is no such billing history record, the person determining the stumpage rate will proceed to subsection (5) of this section.
- 5. a. Where the species being considered has a billing history record derived from cutting permits issued under the tree farm licence or licence to cut and their associated road permits authorizing harvest and that billing history meets the criteria of subsection 4.2.2.2(4), then that billing history record will be the source of the log grade percentages for that species.
 - b. Where there is no such billing history record, the person determining the stumpage rate will proceed to subsection (6) of this section.
- 6. a. Where the species being considered has a billing history record for cutting authority areas in that part of the tree farm licence area that lies within the geographic boundaries of the forest district that contains the cutting authority area being appraised or reappraised that meets the criteria of subsection 4.2.2.2(4), then that billing history record will be the source of the log grade percentages for that species.
 - b. Where there is no such billing history record, the person determining the stumpage rate will proceed to subsection (7) of this section.

- 7. a. Where the species being considered has a billing history record for cutting authority areas in a tree farm licence area that contains the cutting authority area being appraised or reappraised that meets the criteria of subsection 4.2.2.2(4), then that billing history record will be the source of the log grade percentages for that species.
 - b. Where there is no such billing history record, the person determining the stumpage rate will proceed to subsection (8) of this section.
- 8. Where the species being considered has a five-year billing history for cutting authority areas in a tree farm licence area that contains the cutting authority area being appraised or reappraised that meets the criteria of subsection 4.2.2.2(4), then that billing history record will be the source of the log grade percentages for that species.

4.2.2.3.2 Log Grade Percentages for a Cutting Authority Area Within a Timber Supply Area

Where the cutting authority area being appraised or reappraised is entirely within the geographic boundaries of a single timber supply area, the log grade percentages for the cutting authority area will be determined in the following manner:

- 1. a. Where at least eighty percent of the timber in the cutting authority area is second growth coniferous timber, the log grade percentages for that cutting authority area will be determined in accordance with the requirements of subsection 4.2.2.2(6).
 - b. Where at least eighty percent of the timber in the cutting authority area is not second growth coniferous timber the person determining the stumpage rate will proceed to subsection 2 of this section.
- 2. a. Where the cutting authority area is entirely within the geographic boundaries of one or more timber licences, the person determining the stumpage rate will proceed to subsection 3 of this section.
 - b. Where the cutting authority area is not entirely within the geographic boundaries of one or more timber licences, the person determining the stumpage rate will then proceed to subsection 4 of this section.
- 3. a. Where the cutting authority area being appraised or reappraised is authorized for harvest under a cutting permit issued under a timber licence, and the species being considered has a billing history record for cutting permits issued under that timber licence and any other timber licence with which that licence has been amalgamated and approved by the district manager that meets the criteria of subsection 4.2.2.2(4), then that billing history record will be the source of the log grade percentages for that species.

- b. Where there is no such billing history record, the person determining the stumpage rate will proceed to subsection 6 of this section.
- 4. a. Where the cutting authority area in a timber supply block being appraised or reappraised is authorized for harvest under a cutting permit issued under either a forest licence or licence to cut, and the species being considered has a billing history record for cutting permits issued under the licence authorizing harvest in that same timber supply block and associated road permits, and that billing history record meets the criteria of subsection 4.2.2.2(4), then that billing history record will be the source of the log grade percentages for that species.
 - b. Where there is no such billing history record, the person determining the stumpage rate will proceed to subsection 5 of this section.
- 5. a. Where the cutting authority area in a timber supply area being appraised or reappraised is authorized for harvest under a cutting permit issued under either a forest licence or licence to cut, and the species being considered has a billing history record for the cutting permits issued under the licence authorizing harvest in that same timber supply area and associated road permits and that billing history record meets the criteria of subsection 4.2.2.2(4), then that billing history record will be the source of the log grade percentages for that species.
 - b. Where there is no such billing history record, the person determining the stumpage rate will proceed to subsection 6 of this section.
- 6. a. Where the cutting authority area being appraised or reappraised is authorized for harvest under a licence to cut or under a cutting permit issued under either a forest licence, timber licence or licence to cut, and the species being considered has a billing history record for all cutting authority areas that have been authorized for harvest in that timber supply block that meets the criteria of subsection 4.2.2.2(4), then that billing history record will be the source of the log grade percentages for that species.
 - b. Where there is no such billing history record, the person determining the stumpage rate will proceed to subsection 7 of this section.
- 7. a. Where the cutting authority area being appraised or reappraised is authorized for harvest under a licence to cut or under a cutting permit issued under either a forest licence, timber licence or licence to cut, and the species being considered has a billing history record for all cutting authority areas that have been authorized for harvest in that timber supply area that meets the criteria of subsection 4.2.2.2(4), then that billing history record will be the source of the log grade percentages for that species.
 - b. Where there is no such billing history record, the person determining the

stumpage rate will proceed to subsection 8 of this section.

8. a. Where the cutting authority area being appraised or reappraised is authorized for harvest under a licence to cut or under a cutting permit issued under either a forest licence, timber licence or a licence to cut, and the species being considered has a five-year billing history for cutting authority areas in a timber supply area that contains the cutting authority area being appraised or reappraised that meets the criteria of subsection 4.2.2.2(4), then that billing history record will be the source of the log grade percentages for that species.

4.2.2.4 Damaged Timber

Where the regional manager determines that timber in a cutting authority area is suddenly and severely damaged, then notwithstanding section 4.2.2.1, 4.2.2.2, 4.2.2.3, 4.2.2.3.1 and 4.2.2.3.2 the log grade percentages for the cutting authority area being appraised or reappraised may be estimated from available site-specific information.

4.2.3 Stand Selling Price

1. The stand selling price shall be calculated in an appraisal or reappraisal by using the net cruise volumes and species selling prices of the following species of timber:

Balsam Lodgepole Pine
Cedar White Pine
Cypress Sitka Spruce
Fir Engelmann Spruce

Hemlock

4.2.3.1 Stand Selling Price Calculation

- 1. Subject to subsection 2 of this section:
 - a species grade value for a species of timber in a cutting authority area is the product of the percentage of that grade of that species as derived from section
 4.2.2 multiplied by the average log market value for that grade of that species of timber,
 - b. a species selling price for a species of timber in a cutting authority area is the sum of all of the species grade values for that species of timber in the cutting authority area.
 - c. the rounded species selling price is the species selling price for a species of timber in a cutting authority area rounded to the nearest cent,

- d. a species value is the product of the rounded species selling price multiplied by the species net cruise volume in the cutting authority area, and
- e. the stand selling price is the quotient of the sum of all of the species values in a cutting authority area divided by the total net cruise volume of all of the species in the cutting authority area.
- 2. For the purposes of determining a stand selling price:
 - a. in the Pemberton, Yale and Nahatlatch timber supply blocks:
 - i. all spruce is deemed to be Engelmann spruce, and
 - ii. the hemlock and balsam species grade average log market values will be used to determine the species grade values for all spruce in the cutting authority area,
 - b. where outside the Pemberton, Yale and Nahatlatch timber supply blocks:
 - i. Engelmann spruce is identified as the predominant spruce species in the cruise of the cutting authority area, or
 - ii. the district manager determines that Engelmann spruce is the predominant spruce species in the cutting authority area,
 - the hemlock and balsam species grade average log market values will be used to determine the species grade values of all spruce in the cutting authority area,
 - c. where a cutting authority area is located on Cortes Island or on an Island between Vancouver Island and the British Columbia mainland west of a line drawn between Grief Point near Powell River and the Tsawwassen ferry terminal, and south of 50 degrees north latitude, the second growth Douglas-fir species grade average log market values will be used to calculate the species selling price for all Douglas-fir timber.

4.2.4 Haul Distance

- 1. Haul distance does not contribute to the calculation of a stumpage rate but must be determined and reported on the appraisal data submission.
- 2. The haul distance for a cutting authority area being appraised or reappraised shall be determined as follows:
 - a. For each cutblock in the cutting authority area from which any timber may be removed by road from that cutblock:

- i. determine for that cutblock the point that is the closest point on a road to the geographical centre of the cutblock,
- ii. determine the shortest distance by road from the point on the road determined in subparagraph (i) of this paragraph to the appraisal log dump for that cutblock, measured in kilometres (km) and rounded to the nearest 0.1 km,
- iii. weight for that cutblock the distance determined in subparagraph (ii) of this paragraph by the net cruise volume of timber on the cutblock.
- b. Determine the average weighted distance of all the cutblocks for which a weighted distance was determined in subparagraph (iii) of paragraph (a), rounded to the nearest 0.1 km.
- c. Haul distance is the average weighted distance calculated in paragraph (b) of this subsection plus the rehaul distance in the case of inland water transportation as described in section 4.4.2.
- d. Where a rehaul is required for inland water transportation, the appraisal log dump is the final log dump at the end of the rehaul.

4.2.5 Marine Log Transportation

4.2.5.1 Point of Appraisal

1. The Points of Appraisal are:

Points of Appraisal Location

Alberni At the head of Alberni Inlet.

Chemainus At Chemainus Bay.

Gambier Island At Gambier Harbour on Gambier Island.

Pitt River Bridge At the confluence of the Fraser and Pitt Rivers.

4.2.5.2 Appraisal Log Dump

- 1. Except as provided in subsection 2 of this section, where any timber may be removed from any part of a cutblock by road, the appraisal log dump for that cutblock that must be used in the appraisal or reappraisal of the cutting authority area is the closest location by road listed in Appendix VI to that cutblock,
- 2. Where any timber may be removed from any part of a cutblock by road, and a log dump exists or will exist during the removal of the timber from the cutblock at a location that is closer to the cutblock than any location listed in Appendix VI, then that log dump location is the appraisal log dump for that cutblock that must be

used in the appraisal or reappraisal of the cutting authority area.

- 3. a. When no timber may be removed from any part of a cutblock by road, and except as provided in paragraph (b) of this subsection, the appraisal log dump for that cutblock that must be used in the appraisal or reappraisal of a cutting authority area is the closest location to that cutblock listed in Appendix VI to which logs may be yarded by helicopter or A-frame and placed in water.
 - b. If a location to which timber will be yarded by helicopter or A-frame from the cutblock and placed in water is closer to the cutblock than any location listed in Appendix VI, then that location must be used as the appraisal log dump for that cutblock in the appraisal or reappraisal of the cutting authority area.

4.2.5.3 Log Towing

- 1. a. The information in Table 4-5 is not used in the calculation of a stumpage rate but must be used by the licensee when completing the appraisal data submission.
 - b. Where the appraisal log dump is at a towing point of origin listed in Table 4-5, that towing point of origin must be reported in the appraisal data submission.
 - c. Where the appraisal log dump lies between two towing points of origin, both towing points of origin must be reported in the appraisal data submission.

4.2.5.4 Log Barging

- 1. a. The information in Table 4-6 is not used in the calculation of a stumpage rate but must be used by the licensee when completing the appraisal data submission.
 - b. Where the appraisal log dump is at a barging point of origin listed in Table 4-6, that barging point of origin must be reported in the appraisal data submission.
 - c. Where the appraisal log dump lies between two barging points of origin, both barging points of origin must be reported in the appraisal data submission.

Table 4-5 Towing Points of Origin

Code	Point of Origin	P/A	Code	Point of Origin	P/A
ALBE CHCK SARV SPCK TOBY UCLU CHEM COBY LADY ASOOK VICT AGAM BECV COUR DRIN EVRV FOHA FRAR BUIH KNIH KNIH LOUH SEIH TOIH INAR KLBY MNCK	ALBERNI CHINA CREEK COLEMAN CREEK SARITA RIVER SPENCER CREEK TOQUART BAY UCHUCKLESIT UCLUELET CHEMAINUS COWICHAN BAY JORDAN RIVER LADYSMITH NANAIMO SOOKE VICTORIA AGAMEMNON BEAVER COVE COURTENAY DRURY INLET EVE RIVER FORWARD HARBOUR FREDERICK ARM H. OF BUTE INLET H. OF KINGCOME INLET H. OF KNIGHT INLET H. OF KNIGHT INLET H. OF SECHELT INLET H. OF TOBA INLET INDIAN ARM KELSEY BAY McNAB CREEK	A A A A A A A A C C C C C C C C C G G G G	BUIM KIIM KNIM LOUM TOIM NACK NOBY PHAR PTEB PTHV PTMN PTNE PORV SENA SYIN SEBY SQUA STIL TEAR THIN THSO WASA GAMB CHWK HALF PILF HABY HATZ HALH PILH HALM	M. OF BUTE INLET M. OF KINGCOME INLET M. OF KNIGHT INLET M. OF LOUGHBOROUGH M. OF TOBA NAKA CREEK NORTHWEST BAY PHILLIPS ARM PORT ELIZABETH PORT HARDY PORT HARVEY PORT MCNEILL PORT NEVILLE POWELL RIVER SECOND NARROWS SEYMOUR INLET SOUTHEAST BAY SQUAMISH STILLWATER TEAKERNE ARM THEODOSIA INLET THOMPSON SOUND WAKEMAN SOUND WAKEMAN SOUND GAMBIER ISLAND CHILLIWACK FOOT HARRISON LAKE FOOT OF PITT LAKE HARRISON BAY HATZIC HEAD HARRISON LAKE	GGGGGGGGGGGGGGGGGGGGG
MEBY MESD JEIM	MENZIES BAY MEREWORTH SOUND MOUTH JERVIS INLET	G G G	PIRV SICK WHON	PITT RIVER BRIDGE SILVERHOPE CREEK WHONNOCK	P P P

P/A = Point of Appraisal as follows:

Table 4-6 Barging Points of Origin

Code	Point of Origin	P/A	Code	Point of Origin	P/A
BACK	BARR CREEK	Α	BOIN	BOSWELL INLET /SECURITY BAY	G
BLBY	BLOWHOLE BAY	Α	CAIS	CAMPBELL ISLAND	G
CLCK	CLEAGH CREEK	Α	DIBY	DINAN BAY	G
COHA	COAL HARBOUR	Α	ELHA	ELCHO HARBOUR	G
CYRV	CYPRE RIVER	A	FEBY	FERGUSON BAY	G
EAIN	EASY INLET	A	RIIH	HEAD OF RIVERS INLET	G
ESIN	ESPINOSA INLET	Α	SBEH	HEAD OF SOUTH BENTINCK ARM	G
GORV	GOLD RIVER	Α	HNRV	HONNA RIVER	G
HEBY	HEAD BAY	A	KMBY	KEMANO BAY	Ğ
BESH	HEAD OF BEDWELL SOUND	Α	KHIN	KHUTZEYMATEEN INLET	G
HENO	HECATE CHANNEL - NOOTKA	Α			
HOLB	HOLBERG	Α	KIMS	KIMSQUIT	G
HORV	HOUSTON RIVER	Α	KLEM	KLEMTU	G
HUCK	HUSHAMU	Α	KUIN	KUMEALON INLET	G
INGE	INGERSOLL	Α	KWBY	KWATNA BAY/MINERVA CREEK	G
JELA	JEUNE LANDING	Α	KWRV	KWINAMASS RIVER	G
KEIN	KENDRICK INLET	Α	MCBY	McCLINTON BAY	G
KOHA	KOPRINO HARBOUR	A	MOIN	MOSES INLET/INRIG BAY	G
KUCV	KULTUS COVE	A	NAHA	NADEN HARBOUR	G
MCCK	McCURDY CREEK	A	NABY	NASS BAY	G G
MORV OUIN	MOOYAH RIVER OUOUKINSH INLET	A A	NORV OCFA	NOOTUM RIVER OCEAN FALLS	G
PLHA	PLUMPER HARBOUR	A	POIS	PORCHER ISLAND	G
PTEL	PORT ELIZA	A	PRRU	PRINCE RUPERT	G
RACV	RANKIN COVE	A	RESO	RENNELL SOUND	G
STCV	STEAMER COVE	A	REPA	RENNERS PASSAGE	G
TLRV	TLUPANA RIVER	A	SCRV	SCOTIA RIVER	Ğ
TSRV	TSOWWIN	A	SWIN	SEWELL INLET	Ğ
WIHA	WINTER HARBOUR	A	SKIN	SKIDEGATE INLET	G
ZEBA	ZEBALLOS	Α	SOBY	SOUTH BAY	G
ALAR	ALICE ARM	G	STEW	STEWART	G
ALBY	ALLIFORD BAY	G	TASU	TASU SOUND	G
BEAN	BEATTIE ANCHORAGE		TUIN	TUCK INLET	G
BECO	BELLA COOLA	G	WECK	WEEWANIE CREEK	G
BIBY	BISHOP BAY	G	WOCH	WORK CHANNEL	G

P/A = Point of Appraisal as follows:

ALBE Alberni

A G GAMB = Gambier Island

4.3 Estimated Winning Bid (EWB) Equation

1. The equation used in the calculation of the estimated winning bid (EWB) is:

```
EWB = [-14.50 + 0.968(ALP/CPIF) - 11.92(HEMBAL) - 1.34(DFIR2G)

- 0.220(SLOPE(1-HELI)) - 40.84 (HELI) + 12.73(Ln(VPH/1000))

+ 5.38(Ln(PIECESIZE)(OG)) - 0.0711(LOCATION)

- 0.00701(GAMBDIST) + 1.74(Ln(VOL/1000))

+ 1.98 (DISTAVGNBID) - 0.861(ISOLATED) + 7.51(2G)

- 10.59 (AUC2008)] CPIF
```

- 2. The EWB shall be rounded to 2 decimal places.
- 3. Where the calculated EWB is less than \$0.25, the EWB shall be \$0.25.

4.4 Specified Operations

1. The specified operations in sections 4.4.1 to 4.4.7 may be considered in an appraisal or a reappraisal.

4.4.1 Skyline

- 1. A skyline adjustment expressed in \$/m³ may be calculated for those areas within a cutblock that:
 - a. are 600 metres or greater measured in a straight line horizontal distance from the centre of the closest possible landing or place where a landing may be located, and
 - b. are yarded by skyline.
- 2. The skyline adjustment may be calculated by adding the volume of timber to which the skyline may apply to the volume of timber to be helicopter yarded as prescribed in section 4.2.

4.4.2 Inland Water Transportation

- 1. An inland water transportation adjustment will be determined for that part of the cutting authority area where timber must be towed on Great Central, Owikeno or Powell Lake or any other inland water authorized by the person that determines the stumpage rate in order for the timber to be transported to the point of appraisal.
- 2. The adjustment shall be \$4.41 per cubic metre.

4.4.3 Clayoquot Sound Operating Costs

- 1. For the purposes of this section the Clayoquot Sound area is:
 - That part of the Hesquiat Peninsula, Esowista Peninsula, and the islands, sea and all lands and waters draining into the Pacific Ocean from the height of land between Escalante Point and Quisitis Point.
- 2. An adjustment of \$6.11/m³ will be included in an appraisal or a reappraisal of a cutting authority area that is located entirely within the Clayoquot Sound area.

4.4.4 Helicopter Single Standing Stem Selection

- 1. In this manual helicopter single standing stem selection means the harvesting of standing single trees that have been marked, limbed, undercut and wedged and then broken from the stump and removed using a helicopter.
- 2. This adjustment may only be included in the appraisal or reappraisal of a cutting authority area if:
 - a. helicopter single standing stem selection is the only harvest method that has been permitted by the district manager to harvest timber in the cutting authority area, and
 - b. helicopter single standing stem selection is also, the only harvest method used to harvest all of the timber in the cutting authority area.
- 3. The adjustment for helicopter single standing stem selection includes the cost of marking, climbing, limbing, undercutting, wedging, breaking and removal of the tree by helicopter.
- 4. The adjustment for helicopter single standing stem selection is \$37.78/m³.

4.4.5 Destumping for Root Disease Control

- 1. Destumping is the activity of:
 - a. lifting and rolling of stumps out of the ground to lessen soil disturbance and root breakage,
 - b. destumping may also include the shaking of stumps to remove soil, and
 - c. raking the area immediately around the hole to remove any large root pieces.
- 2. A destumping adjustment will be determined for that part of the cutting authority area where destumping for root disease control is required. The treatment area must be accurately delineated and shown on the appraisal map and be included in the site plan.
- 3. The adjustment shall be \$1,114.00 per hectare of area that will be destumped.

4.4.6 Tree Crown Modification

- 1. Where the protection of trees is deemed necessary by a forest professional to achieve forest management objectives, a tree crown modification adjustment may be considered in the appraisal or reappraisal.
- 2. The adjustment is the sum of the costs for all of the trees that are modified divided by the total net cruise volume of the cutting authority area.

- 3. Where tree crown modification is approved:
 - a. the rate for each old growth coniferous tree that is modified is \$53.50, and
 - b. the rate for each second growth coniferous tree that is modified is \$36.38.

4.4.7 Ecosystem Based Management Operating Costs

- 1. Except as provided in subsection (2) of this section, the ecosystem based management adjustment may be considered in the appraisal of a cutting authority area that lies wholly within that part of the Coast Forest Region when the licensee has an approved forest stewardship plan which conforms with the objectives listed under the Land Use Order to which land use objectives have been made applicable by orders made by the Minister of Natural Resource Operations pursuant to Section 93.4 of the *Land Act* entitled:
 - a. South Central Coast Order, dated July 27, 2007,
 - b. Central and North Coast Order, dated December 19, 2007, and
 - c. Haida Gwaii Land Use Objectives Order, dated December 16, 2010.
- 2. The ecosystem based management adjustment shall not be considered in the appraisal or reappraisal of a cutting authority area that is authorized for harvest under:
 - a. a woodlot licence referred to in section 1(3) of the South Central or Central and North Coast orders,
 - b. a community forest agreement referred to in section 1(4) of the South Central or Central and North Coast orders, or
 - c. the tree farm licence or non-replaceable forest licences that are referred to in section 1(4) of the South Central Coast Order.
- 3. The adjustment shall be \$2.75 per cubic metre.

4.5 Final Estimated Winning Bid

- 1. Subject to subsection 3 of this section the Final Estimated Winning Bid (FEWB) is the difference between the estimated winning bid and the total of the specified operations adjustments that are applicable to the appraisal or reappraisal of the cutting authority.
- 2. Expressed as an equation:

$$FEWB = EWB - SOA$$

Where:

EWB = The Estimated Winning Bid determined under section 4.3.

SOA = The sum of specified operations adjustments in an appraisal or a reappraisal of a cutting authority area as may be calculated under sections 4.4.1 through 4.4.7 and expressed in \$/m³.

3. Where the FEWB calculated is less than $0.25/\text{m}^3$, then the FEWB shall be $0.25/\text{m}^3$.

Tenure Obligation Adjustments

5

5.1 Tenure Obligation Adjustment

- 1. Except where a cutting authority area is the area authorized for harvest under a timber sale licence entered into under section 20 of the *Act* and subject to subsection 2 of this section, the kinds of costs that may be used in the calulation of a tenure obligation adjustment in the appraisal or reappraisal of a cutting authority area are:
 - a. the forest planning and administration costs,
 - b. the road development costs,
 - c. the road management costs,
 - d. the road use charges,
 - e. the basic silviculture costs, and
 - f. the low volume cost.
- 2. A cost may only be used in the appraisal or reappraisal of a cutting authority area if:
 - a. except for the low volume cost, the holder of the cutting authority authorizing harvesting on the cutting authority area will incur that kind of cost:
 - i. when exercising an authority or carrying out an obligation under the cutting authority, or
 - ii. subject to section 5.3, when carrying out an activity on a road when acting under the authority of the Crown, a road permit holder, a road use permit holder, or a private road owner, or
 - b. in the case of a low volume cost, where that cost may be calculated under section 5.2.1 of this manual.
- 3. The tenure obligation adjustment is calculated under section 5.10.

5.2 Forest Planning and Administration Cost

1. Forest planning and administration costs are those costs directly related to supervision and administration required to manage the public forest on behalf of the province. They are the costs that the long-term licensee bears, but that a market logger does not.

The forest planning and administration costs do not include business related or discretionary costs such as certain legal fees, corporate aircraft, stumpage, directors fees and expenses, sales expenses, restructuring costs, etc., unless portions of these costs are directly attributable to the management of the forest.

2. The total forest planning and administration cost is \$10.63/m³.

5.2.1 Low Volume Cost

- 1. A low volume cost of \$7.51/m³ may be included in the tenure obligation adjustment where:
 - a. the cutting authority area being appraised or reappraised is the subject of cutting authority issued under either a licence or its parent licence prior to subdivision that provides for an allowable annual cut of not more than 10 000 m³ of Crown timber, and
 - b. the total net cruise volume of the cutting authority area is not more than 10 000 m³.

5.3 Road Development Cost

- 1. Except as provided in section 5.3.2, where a road development provides access to Crown timber a road development cost may be estimated for new road construction, and road reconstruction.
- 2. a. except as provided in subsections (2)(b) and (2)(c) of this section the total net cruise volume is used to calculate the unit cost for new road construction and road reconstruction in an appraisal or reappraisal of a cutting authority area.
 - b. where a road development project was not taken into consideration in a prior appraisal or reappraisal of the cutting authority area, the remaining volume shall be used to calculate the road development unit cost for that project in the reappraisal of the cutting authority area.
 - c. where the reappraisal is because of sudden and severe damage the road development cost is calculated as follows:
 - i) the road construction project costs prior to the sudden and severe damage reappraisal are totalled,
 - ii) the sum of those project costs is the total project cost,
 - iii) from the total project cost calculated in subsection 2(c)(i) of this section is subtracted the product of the total project cost multiplied by the total volume of timber in the billing history record of the cutting authority area on the effective date of the reappraisal, divided by the total net cruise volume of the cutting authority area,
 - iv) the difference calculated in subsection (2)(c)(iii) of this section is then divided by the sum of the remaining volume plus the volume of timber that was suddenly and severely damaged,
 - v) the calculation of the road development cost expressed as an algorithm is:

Road Development Cost = $\frac{\text{total project cost} - (\text{total project costs x volume in the billing history record}) / \text{total net cruise volume}}{\text{remaining volume} + \text{volume suddenly and severely damaged}}$

- 3. Except as further provided for in this manual the road development cost for a road development may only be used in the appraisal or reappraisal of a tributary cutting authority area.
- 4. A road development cost may be amortized in accordance with section 5.3.2.1.

5.3.1 Road Development Cost Proration

- 1. The provisions of this section apply to each of the road development categories described in sections 5.3.1.2 and 5.3.1.3.
- 2. Where a road development cost estimate must be prorated under this section, only the Crown share of the road development cost estimate may be used in the appraisal or reappraisal of the cutting authority area.
- 3. a. where road development on Crown land provides access to both Crown timber and timber that is not Crown timber held by the licensee, or a company legally associated with the licensee then the development cost is prorated between Crown timber and timber that is not Crown timber in accordance with subsection (6) of this section.
 - b. where road development on private land provides access to both Crown timber and timber that is not Crown timber, then the development cost is prorated between Crown timber and timber that is not Crown timber in accordance with subsection (6) of this section.
- 4. Where a proration is required under subsections (3)(a) or (3)(b) of this section:

Crown share of total estimated cost = Total Estimated Cost $\times \frac{\text{Crown Timber Volume}}{\text{Total Timber Volume}}$

Where:

Crown share of total estimated cost	means the dollar amount to be used to determine a cost estimate for the appraisal or reappraisal of the cutting authority being appraised.
Total Estimated Cost	means the total road development cost estimate expressed in \$.
Crown Timber Volume	means the volume of Crown timber that is under the control of the licensee or a company legally associated with the licensee that may be transported over that road.
Total Timber Volume	means the total volume of Crown and privately owned timber that is under the control of the licensee or a company legally associated with the licensee and that may be transported over that road.

- 5. In all cases, volumes are estimated from the latest approved operational or inventory cruise data and maps of the area within the drainage to the height of land.
- 6. Appendix III illustrates the proration process.

5.3.1.1 New Road Construction

- New Road Construction includes only subgrade construction, placement of additional stabilizing material, bridges, the construction and installation of drainage structures, and other necessary types of structures pertaining to the road that the regional manager authorizes to be used in the appraisal or reappraisal of a cutting authority area.
- 2. New road construction costs may only be used in the appraisal or reappraisal of the first tributary cutting authority excluding cutting authorities subject to sections 7.3 or 7.4.

3. Tabular road cost estimates:

- a. where the physical dimensions and conditions of the new road construction fall within the tabular limits set out in section 5.3.3, a tabular cost estimate will be made using the applicable tables and formulas in this section of the manual.
- b. each road section cost estimate is determined using the appropriate tables in section 5.3.3.
- c. the tabular road unit cost is the sum of the unit cost estimates of all of the road sections.

4. Non-tabular road cost estimates

- a. non-tabular cost estimates may be calculated in accordance with section 5.3.4 for the following kinds of new road construction:
 - i. construction and upgrading of main access roads,
 - ii. road construction on uphill side slopes that are over 150 percent,
 - iii. road construction on terrain with two or more gullies over 10 m deep at centreline in a 300 m section,
 - iv. end haul construction requiring removal of excavated material to a spoil area,
 - v. overland construction to provide a roadbed by trucking in material for extensive fill sections,

- vi. switchbacks with over 10 000 m³ excavation volume to complete the designed grade percent and horizontal alignment,
- vii. bank height road sections with rock faces exceeding 7.50 metres in vertical height, and
- viii. projects approved by the regional manager.
- b. the non-tabular road unit cost is the sum of the non-tabular road unit cost estimates.

5. Bridge Cost Estimates

- a. except where a bridge cost estimate cannot be calculated using table 5-2 or 5-3 each bridge cost estimate must be determined using the appropriate table.
- b. where the bridge cost estimate cannot be made using one of the appropriate tables, a non-tabular bridge cost estimate may be calculated under section 5.3.4.
- c. where bridge materials are reused by the original purchaser at a different site, the bridge cost estimate may include the cost of dismantling the materials at the site where they were previously used, and transportation to and installation at the different site, but may not include the initial materials cost and delivery costs.
- d. where used bridge materials are purchased by the licensee from a legally non-associated party, only the lowest possible cost of purchasing and shipping those materials may be included in the bridge cost estimate.
- e. the bridge unit cost is the sum of the bridge unit cost estimates for all of the bridges.

6. Culvert Cost Estimates

- a. except where a culvert cost estimate cannot be calculated using table 5-4, each culvert cost estimate must be determined using that table.
- b. where the culvert cost estimate cannot be made using table 5-4 the non-tabular culvert cost estimate may be calculated under section 5.3.4.
- c. the culvert unit cost is the sum of the culvert unit cost estimates for all of the culverts.
- 7. The total of the unit costs for tabular roads, non-tabular roads, bridges and culverts is the total new road construction unit cost.

5.3.1.2 Road Reconstruction

- 1. road reconstruction is the:
 - a. replacement of a bridge,
 - b. major structural repair of a bridge,
 - c. redecking of an entire bridge,
 - d. reconstruction of a road,
 - e. resurfacing of a road required because of extensive wear and tear, with a minimum loose depth of 0.1 m over a continuous length of 0.5 km or greater, or
 - f. replacement of a pipe culvert 1.0 m or larger in diameter,
 - g. additional resurfacing, required because the road having been permanently deactivated, or a water or slope failure event.
- 2. A road reconstruction cost estimate may only be used in an appraisal or reappraisal of a cutting authority area when the district manager authorizes the use of that estimate in that appraisal or reappraisal.
- 3. A road reconstruction cost estimate must be made in accordance with section 5.3.4.
- 4. Where road reconstruction projects are associated because of one natural event the reconstruction projects should be grouped into one project cost estimate using a non-tabular cost form.
- 5. That part of the cost to replace or repair a bridge on a forest service road that is paid for by the Crown, may not be considered in any appraisal or reappraisal.
- 6. The reconstruction cost estimate of a project may be used in the appraisal or reappraisal of one existing or proposed tributary cutting authority area. The licensee must identify that cutting authority area when the reconstruction cost estimate is submitted in the appraisal data submission.
- 7. Where bridge materials are reused by the original purchaser at a different site, the bridge reconstruction cost estimate may include the cost of dismantling the materials at the site where they were previously used, and transportation to and installation at the different site, but may not include the initial materials cost and delivery costs.
- 8. Where used bridge materials are purchased by the licensee from a legally non-associated party, only the lowest possible cost of purchasing and shipping those materials may be included in the bridge reconstruction cost estimate.

9. The total road reconstruction unit cost is the sum of all of the road reconstruction unit cost estimates for all of the reconstruction projects.

5.3.1.3 Total Road Development Cost

1. The total road development cost is the sum of the total new road construction unit cost plus the total road reconstruction unit cost.

5.3.2 Existing Roads

- 1. The following roads may not be considered in the appraisal or reappraisal of a cutting authority area:
 - a. a constructed road that has been previously included in an appraisal or reappraisal of another cutting authority area,
 - b. a road previously constructed to access private timber, and
 - c. a road previously constructed in whole or in part for a purpose unrelated to the harvesting of timber on the cutting authority area being appraised or reappraised.

5.3.2.1 Extended Road Amortization

- 1. Notwithstanding subsection (3) and subject to subsection (2) of this section for new appraisals where the total road development cost calculated in an appraisal or reappraisal is greater than \$14.00/m³, the licensee and regional manager may agree that only a portion of an estimated road development cost will be used in the appraisal or reappraisal of the cutting authority area and that the balance of the estimated road development cost will be used in the appraisal or reappraisal of one or more tributary cutting authority areas.
- 2. Future tributary timber included in the extended road amortization agreement must be within a woodlot licence area, or in an approved cutting permit or cutblocks shown in the licence's forest development plan or forest stewardship plan in effect on the appraisal effective date.
- 3. No new extended road amortization agreements will be approved for cutting authorities issued under a woodlot licence with an effective date after November 30, 2008.
- 4. The agreement must provide that:
 - a. it may not be changed unless by mutual agreement, and
 - b. it is entered into only for the purposes of calculating a stumpage rate and confers no obligation on the Crown to compensate the licensee for any unamortized costs.

5.3.3 Tabular Cost Estimates

1. A tabular cost estimate must be calculated on the basis that the construction project will be completed using commonly used logging road construction practices and that the roads will have single lane width roads, turnouts and landings.

5.3.3.1 New Road Construction

- 1. New road construction cost estimate includes the cost of clearing and grubbing, stripping, stump removal, incidental log decking, ditch construction, landing and turnout construction.
- 2. The estimated cost per kilometre for new road construction is provided for each combination of rock hardness and bank height category.
- 3. New road section data is recorded using appendix VII and the following criteria:
 - a. road section lengths are measured along the road centreline and recorded to the nearest 0.001 km, and
 - b. the bank height is measured at right angles to the road centreline from the road surface to the top of the rock face.
 - c. road sections are measured over culverts (including wood culverts with a span length less than 4 m).
 - d. total bridge deck length for permanent and portable bridges, and span length on log bridges, is excluded from a road section length.
 - e. rock face height measurement on a through-cut section is taken from the highest side of the two road cuts.
- 4. If a tabular road section requires the trucking in of additional stabilizing material greater than 3.2 kilometres, use the non-tabular method to estimate the additional cost of trucking this distance.
- 5. Rock mass classification (RMC) is based on the physical characteristics of rock encountered in forest road development and is the subject of a report commissioned by the Forest Engineering Research Institute of Canada in 1978 and prepared by Piteau & Associates/Geotechnical Consultants. The text and tables in Appendix IV are based on this report and are used to determine the RMC-based factors required for road cost estimates.
- 6. Rock can be classified into five types referred to as rock mass classification (RMC) values and identified as RMC 1, 2, 3, 4 and 5. For the purpose of determining rock hardness, 'soft/medium' rock hardness category includes RMCs 1, 2, 3 and 4; 'hard' rock hardness category is equivalent to RMC 5.

- 7. The steps taken to determine RMC values and apply these to road development cost estimates are:
 - a. examine and record surface hardness, weathering, and block diameter in the field,
 - b. determine subsurface hardness from the table in Appendix IV with this title,
 - c. determine RMC value from the table Appendix IV with this title, and
 - d. apply selected RMC values to applicable tables and formulas for road cost estimates.
- 8. In all circumstances where a complete interpretation of the rock mass classification system is required, the Piteau & Associates report is to be consulted directly.

Table 5-1: Road Cost Estimates Expressed in Dollars per Kilometre of Road Length

		Cost Estimate per Kilometre (\$/km)		
Bank Height Category	Rock Face Height (m)	Soft/Medium	Hard	
OMLB	n/a	57 140	57 140	
OMPR	n/a	67 880	67 880	
OMRB	n/a	90 650	102 810	
TOE	(up to 1.50)	90 650	102 810	
MRK	(1.51 – 3.00)	106 950	120 710	
HRK	(3.01 – 4.50)	125 210	153 760	
XRK	(4.51 – 6.00)	141 060	173 320	
XXRK	(6.01 – 7.50)	221 740	221 740	

5.3.3.2 Bridges and Culverts

- 1. A cost estimate for a bridge or a culvert may only be made and used in the appraisal or reappraisal of a cutting authority area where its necessity is substantiated by field data.
- 2. Crib back-fills and all site preparation and bridge protection features are included, as well as material supply and erection. Except where noted below, no adjustment of table values is permitted.
- 3. Input data within table boundaries is rounded to fit; no interpolation of values is permitted.

5.3.3.2.1 Log Bridges

- 1. Cost estimates for log bridges are based on span lengths (distance between the centres of the top sill logs) and average crib height (distance from the bottom of the bottom sill log to the point where the stringer rests on the top sill log as measured along the centre line of the bridge) from Table 5-2. The average crib height is the numerical average of the crib heights on both banks of the water course.
- 2. Table 5-2 is used for estimating costs of all timber-decked and gravel surfaced log bridges with span lengths from 3.5 to 20.4 m and crib heights from single log to 5.4 m.

Table 5-2: Log Bridge Cost Estimates Expressed in Thousands of Dollars

Span Length	Single Log		Multi-I	og Crih		
(m)	Sill	Multi-Log Crib Average Crib Height (m)				
	1	2 3 4 5				
4	4.9	4.9	4.9	4.9	4.9	
5	6.1	6.1	6.1	6.1	6.1	
6	7.3	7.3	7.3	7.3	7.3	
7	8.5	8.5	8.5	8.5	8.5	
8	9.7	9.7	9.7	9.7	9.7	
9	10.9	10.9	10.9	10.9	10.9	
10	12.1	12.1	12.1	12.1	12.1	
11	13.4	13.4	13.4	13.4	13.4	
12	14.6	14.6	14.6	14.6	14.6	
13	15.8	15.8	15.8	15.8	15.8	
14	17.0	17.0	17.0	17.0	17.0	
15	18.2	18.2	18.2	18.2	18.2	
16	19.4	19.4	19.4	19.4	19.4	
17	20.6	20.6	20.6	20.6	20.6	
18	21.9	21.9	21.9	21.9	21.9	
19	23.1	23.1	23.1	23.1	23.1	
20	24.3	24.3	24.3	24.3	24.3	

5.3.3.2.2 Permanent or Portable Bridges

1. Cost estimates for permanent or portable bridges, built of any material except logs, are based on total span length and average abutment height (distance from the ground surface interface to the bottom contact point with the girders) from Table 5-3. Each bridge abutment must be measured at the mid-point, from the ground surface interface to the bottom contact point with the girders. Each measured abutment height is then added together and averaged to get a resultant abutment height.

- 2. Table 5-3 is used for estimating costs of permanent or portable bridges with span lengths from 2.0 to 30.4 m and abutment heights from 0 to 6.4 m.
- 3. Table 5-3 includes costs for supervision, design, site preparation, supply and installation, freight and haulage (excluding barging), and rip-rap to flood design. Barging costs are allowed as an add-on to the tabular cost estimate. If the barging of bridge materials is done in conjunction with other equipment/materials, then the cost of barging the bridge material should be prorated by the licensee. This table covers any bridge with L60 to L165 load rating.
- 4. Table 5-3 does not apply to:
 - a. multi-span bridges: A construction estimate form must be completed.
 - b. pile driving: Where piles may be driven to depths of 13 m or more, a construction estimate form must be completed for the bridge construction.
 - c. portable bridges that are reused (see section 5.3.1).
 - d. cost estimates for bridge sizes outside the table limits and pipe culverts greater than the aforementioned sizes require non-tabular cost estimates completed in accordance with section 5.3.4.
 - e. extra width bridges with one or more additional stringers and/or deck panels installed (i.e., exceeding 4.9 metres in total width between guardrails measured at mid-span).

Table 5-3: Permanent/Portable Bridge Cost Estimates Expressed in Thousands of Dollars

Span Length (metres)	Abutment Height (metres)						
	0	1	2	3	4	5	6
2	10.1	25.8	41.4	57.0	72.7	88.3	103.9
3	15.2	30.8	46.5	62.1	77.7	93.4	109.0
4	20.3	35.9	51.5	67.2	82.8	98.4	114.1
5	25.3	41.0	56.6	72.2	87.9	103.5	119.1
6	30.4	46.0	61.7	77.3	92.9	108.6	124.2
7	35.5	51.1	66.7	82.4	98.0	113.6	129.3
8	40.5	56.2	71.8	87.4	103.1	118.7	134.3
9	45.6	61.2	76.9	92.5	108.1	123.8	139.4
10	50.7	66.3	81.9	97.6	113.2	128.8	144.5
11	55.7	71.4	87.0	102.6	118.3	133.9	149.5
12	60.8	76.4	92.1	107.7	123.3	139.0	154.6
13	65.9	81.5	97.1	112.8	128.4	144.0	159.7
14	70.9	86.6	102.2	117.8	133.5	149.1	164.7
15	76.0	91.6	107.3	122.9	138.5	154.2	169.8
16	81.1	96.7	112.3	128.0	143.6	159.2	174.9
17	86.1	101.8	117.4	133.0	148.7	164.3	179.9
18	91.2	106.8	122.5	138.1	153.7	169.4	185.0
19	96.3	111.9	127.5	143.2	158.8	174.4	190.1
20	101.3	117.0	132.6	148.2	163.9	179.5	195.1
21	106.4	122.0	137.7	153.3	168.9	184.6	200.2
22	111.5	127.1	142.7	158.4	174.0	189.6	205.3
23	116.5	132.2	147.8	163.4	179.1	194.7	210.3
24	121.6	137.2	152.9	168.5	184.1	199.8	215.4
25	126.7	142.3	157.9	173.6	189.2	204.8	220.5
26	131.7	147.4	163.0	178.6	194.3	209.9	225.5
27	136.8	152.4	168.1	183.7	199.3	215.0	230.6
28	141.9	157.5	173.1	188.8	204.4	220.0	235.7
29	146.9	162.6	178.2	193.8	209.5	225.1	240.7
30	152.0	167.6	183.3	198.9	214.5	230.2	245.8

5.3.3.2.3 Culverts

- 1. All pipe culverts 0.3 m diameter to 1.8 m diameter are estimated using Table 5-4.
- 2. All wood culverts up to 3.4 m span length are estimated at \$1000.00 each.

Table 5-4 Culvert Cost Estimate

Diameter (m)	Cost per lineal metre	Diameter (m)	Cost per lineal metre
0.3	\$49.00	0.9	\$150.00
0.4	\$59.00	1.0	\$162.00
0.5	\$84.00	1.2	\$304.00
0.6	\$102.00	1.4	\$365.00
0.7	\$118.00	1.6	\$502.00
0.8	\$133.00	1.8	\$569.00

5.3.4 Non-tabular Cost Estimates

- 1. The cost for any of the non-tabular projects identified in section 5.3.1.1(4)(a) will be estimated by preparing a non-tabular cost estimate. The regional manager may approve a standardized methodology to estimate the cost for the following projects:
 - a. end hauling,
 - b. road reconstruction and replacement,
 - c. stabilizing material, including:
 - i. capping,
 - ii. surfacing,
 - iii. material hauls (greater than 3.2 km),
 - iv. bridge approaches,
 - v. fords,
 - vi. culverts,
 - vii. keyed-in fills,

- d. overlanding, including:
 - i. trucked in fills,
 - ii. large fills,
 - iii. stored fills,
- e. permanent bridge construction,
- f. bridge structural repair.
- g. regional manager approved tributary development projects.
- 2. The cost information contained in Appendix VIII is to be used in conjunction with the *Detailed Engineering Estimates for Coast Stumpage Appaisal* February 1, 2001 and as amended to September 1, 2002.
- 3. The following non-tabular cost estimate projects require notification by the licensee to the district manager prior to commencement of construction:
 - a. road reconstruction,
 - b. re-surfacing, or
 - c. permanent bridge construction.

Notification must allow a minimum of fifteen (15) work days, or such other time as may be mutually agreed to between the district manager and the licensee. Such notification is needed to provide time for a field review of pre-construction site conditions.

- Regional manager approved development projects require notification by the licensee to the regional manager. Sufficient lead time will be determined on a project by project basis.
- 5. The road development project cost estimate will be based on the data that is required by the regional manager and the equipment and labour rates as specified in Appendix I. Where a piece of equipment required to complete the project is not included in Appendix I then the equipment rate may be obtained from the 2007 2008 Equipment Rental Rate Guide 'The Blue Book'. Where a required piece of equipment is in neither Appendix I nor the 'Blue Book', approval for any other rate must be obtained from the regional manager for use in the project cost estimate. All equipment rates are assumed to be for a 3 year old machine using the July 1, 2007 cost base.
- 6. Where the cost of a project is the subject of a contract entered into after arms-length competitive bids have been made for the contract, the cost of completing that project

may be used as the development project cost estimate where that is authorized by the regional manager.

5.3.4.1 Data Requirements

- 1. A project requiring a non-tabular cost estimate must be designed so as to require only the amount of materials and labour that are necessary to build a safe and functional structure.
- 2. The data that may be required by the district manager for non-tabular "excavation and fill" cost estimates are:
 - a. plans, profiles, cross-sections showing the ground and design grade lines,
 - b. volume summary sheets giving quantities by various soil types,
 - c. time and materials, equipment and labour, repairs, drainage structures and surfacing where required, and
 - d. a cost estimate for the project.
- 3. The data that may be required by the district manager for non-tabular reconstruction cost estimates are:
 - a. a map showing details of the project including stations, drainages, and other information important to the project,
 - b. time and materials, equipment and labour, estimate for excavation, repairs, drainage structures, reditching, and resurfacing where required, and
 - c. a cost estimate for the project.
- 4. The data that may be required by the district manager for non-tabular bridge and culvert construction cost estimates are:
 - a. for permanent structures of 30.4 m span or greater: plans, specifications and design for the proposed structure, detailed materials cost estimate, equipment and labour, amount of timber accessed by the structure, and usage in years for harvesting all the timber,
 - b. for permanent structures of 20.4 m span or less: an economic comparison between a log structure and the permanent structure, and
 - c. for pipe culverts greater than 1.8 m in diameter: the same information as required for permanent structures of 30.4 span or greater.

5.4 Road Management Cost

- 1. A road management cost may be used in the calculation of a tenure obligation adjustment to take into account the licensee's performance of the following activities:
 - a. grading,
 - b. brush control,
 - c. minor surfacing repairs,
 - d. sanding,
 - e. snowplowing,
 - f. ditch maintenance and repair,
 - g. replacement of culverts ≤ 0.9 m on active roads,
 - h. slough removal (confined to ditchline),
 - i. deactivation,
 - j. minor repairs to roads due to slides, erosion and flood damage,
 - k. road use charges except those described in section 5.5.
- 2. A road management cost may only be included in the calculation of a tenure obligation adjustment for those parts of a cutting authority area where the logs will be transported over a road by truck.
- 3. The road management cost is $2.13/\text{m}^3$.

5.5 Road Use Charges

- 1. A road use charge may be used in the calculation of a tenure obligation adjustment, if:
 - a. the road to which the road use charge applies is required to transport logs from the cutting authority area to the appraisal log dump,
 - b. the road use charge is not referred to in subsection 2(a), or 2(b) or 2(c) of this section,
 - c. the licensee submits to the district manager with the appraisal data submission:
 - i. a completed Request for Approval of a Road Use Charge Form,
 - ii. a map showing the location of the road and a copy of the written road use agreement, and
 - iii. written confirmation by the regional manager that the road use charge specified in the application, or an amount specified by the regional manager is approved, and
 - d. the term of the road use agreement is completely within the period for which the appraisal or reappraisal shall apply, and
 - e. the licensee promises in writing to submit a copy of every auditable monetary transaction evidencing payment by the licensee for road use when that is requested by the regional manager.
- 2. A road use charge may not be used in the calculation of a tenure obligation adjustment, if it is:
 - a. a share of road maintenance charge,
 - b. a charge with respect to a road that is declared, determined, built, maintained or modified by the provincial government,
 - c. a charge with respect to a road on Crown land.
 - d. a charge for a road on an Indian reserve or on private land owned by a third party at arm's length from the licensee and not subject to a lease held by the licensee, its affiliate or agent of either the licensee or the third party, unless
 - i. there is no route capable of being used to build a road at a lower cost through Crown land, and
 - ii. the charge is:

- aa. reasonable,
- bb. does not exceed compensation that could be determined under the forestry legislation, and
- cc. is established to the satisfaction of the district manager by the licensee by way of auditable documents.

5.5.1 Land Use Charge

A land use charge may not be considered in an appraisal or a reappraisal.

5.6 Basic Silviculture Cost

- 1. Except where basic silviculture performed or to be performed on a cutting authority area is or will be funded by the Crown or an agent of the Crown a basic silviculture cost may be used in the calculation of a tenure obligation adjustment where the licensee is required to perform basic silviculture on the cutting authority area being appraised or reappraised.
- 2. The basic silviculture cost depends on the geographic location of the cutting authority area being appraised or reappraised as described in table 5-5.

Table 5-5: Basic Silviculture Cost

Where the cutting authority area is located in:	The basic silviculture cost expressed in \$/m³ is:
Haida Gwaii Forest District	4.31
Chilliwack Forest District	5.50
Squamish Forest District	8.79
Sunshine Coast Forest District	4.17
South Island Forest District	4.07
Campbell River Forest District	2.52
North Island - Central Coast Forest District	2.50
North Coast Forest District	5.39

5.7 Low Grade Number

- 1. The forest district low grade fractions by timber species as shown in Table 5-6 shall be used in the calculation of the tenure obligation adjustment to account for the low grade timber that is not subject to the appraised stumpage rate.
- 2. The low grade fraction for each timber species to be used in the appraisal or reappraisal of the cutting authority area shall be the fraction by timber species by the forest district in which the cutting authority area is located (refer to Table 5-6).
- 3. The low grade number to be used in the calculation of the tenure obligation adjustment for a cutting authority area being appraised or reappraised is the sum of the products of the net cruise volume of each timber species in the cutting authority area multiplied by the low grade fraction for that species, divided by the total net cruise volume in the cutting authority area.

Table 5-6: Forest District Low Grade Fractions by Timber Species

Forest District	ВА	CE	CY	FI	HE	LO	SP	WH	Decid.
Chilliwack	0. 1894	0.0499	0.0747	0.0416	0.2604	0.2373	0.1137	0.1224	0.0365
Campbell River	0.1991	0.0310	0.1137	0.0392	0.2450	0.1077	0.1500	0.1130	0.1795
North Coast	0.0711	0.0250	0.0446	0.0303	0.1039	0.0303	0.0342	0.0303	0.0303
North Island Central Coast	0.1970	0.0439	0.2155	0.0441	0.2298	0.1917	0.0829	0.1420	0.0143
Haida Gwaii	0.1263	0.0430	0.1053	0.1263	0.3271	0.0732	0.0663	0.2156	0.3034
Sunshine Coast	0.1907	0.0421	0.0848	0.0423	0.2433	0.0479	0.0981	0.1452	0.0521
South Island	0.1683	0.0324	0.0700	0.0332	0.2015	0.1405	0.0546	0.1846	0.0333
Squamish	0.4227	0.0653	0.2138	0.0912	0.4718	0.3560	0.3764	0.5550	0.1471

5.8 Market Logger Cost

5.8.1 Market Logger Cost

- 1. The market logger cost (MLC) is used in the calculation of the tenure obligation adjustment in an appraisal or reappraisal of a cutting authority area. MLC is expressed in \$/m³.
- 2. Where the volume of second growth coniferous timber in a cutting authority area is less than eighty percent of the volume of all of the coniferous timber in that cutting authority area, the MLC is calculated as follow:

$$MLC = \left[\frac{6.68(1 - HW) - BCTS}{1 - LG}\right] + TCMSO$$

3. Where the volume of second growth coniferous timber in a cutting authority area is at least eighty percent of the volume of all of the coniferous timber in that cutting authority area, the MLC is calculated as follows:

$$MLC = \left[\frac{7.65(1 - HW) - BCTS}{1 - LG}\right] + TCMSO$$

4. For the purpose of subsection 5.8.1(2) and 5.8.1(3):

HW = Is the fraction of the cutting authority area's volume harvested by helicopter to a water drop

LG = Low grade number calculated under section 5.7

BCTS = BCTS cost from section 5.8.2

TCMSO Tree crown modification specified operation cost from section 5.8.3

5.8.2 BC Timber Sales Infrastructure and Services

The cost of infrastructure and services provided by BC Timber Sales for competitive timber sale licences (minus specified operations in the MPS data set) is \$0.57/m³.

5.8.3 Competitive Timber Sales Specified Operations Adjustment

The cost of the tree crown modification specified operation (TCMSO) already included in the competitive timber sale licences that are in the MPS dataset is \$0.20/m³.

5.9 Return to Forest Management (RFM)

The return to forest management factor is 1.073.

5.10 Tenure Obligation Adjustment

- 1. The tenure obligation adjustment is used to calculate the stumpage rate for a cutting authority other than a timber sale licence entered into under section 20 of the *Act*.
- 2. The tenure obligation adjustment (TOA) is calculated as follows:

$$TOA = \left[\frac{FPA + LVC + RD + RM + RU + BS}{1 - LG} \right] * RFM - MLC$$

Where:

FPA = forest planning and administration cost

LVC = low volume cost

RD = total road development cost

RM = road management cost

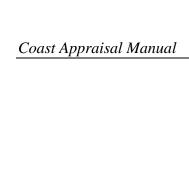
RU = road use charges cost

BS = basic silviculture cost

LG = low grade number

RFM = return to forest management

MLC = market logger cost



Ministry of Forests and Range

This page is intentionally left blank.

Stumpage Rate Determination

6

6.1 Stumpage Rate Calculation for a Cutting Authority Entered into Under Section 20 of the Act

Sections 6.1.1 through 6.1.4 are the policies and procedures for calculating a stumpage rate for a cutting authority that is entered into under section 20 of the *Act*.

6.1.1 Indicated Upset Stumpage Rate (IUSR)

- 1. Notwithstanding 6.1.1(2) the IUSR for a timber sale licence shall be equal to the upset stumpage rate determined by the person who determines the stumpage rate and shall be the greater of:
 - a. Seventy percent of the final estimated winning bid (FEWB) for that timber sale licence calculated according to section 4.5, or
 - b. The variable cost to prepare the timber for sale.
- 2. Where applications for a timber sale licence with an upset stumpage rate determined under section 6.1.1(1) have been invited but no applications have been received, the upset stumpage rate determined by the person who determines the stumpage rate for the re-advertised timber sale shall not be less than the variable cost to prepare the timber for sale when that rate is requested by the timber sales manager.
- 3. Where the executive director, BCTS, does not anticipate that applications for a timber sale licence with an upset stumpage rate determined under section 6.1.1(1) or 6.1.1(4) will be received due to market conditions or timber profile, the upset stumpage rate shall be equal to the rate approved by the executive director, BCTS when that rate is requested by the timber sales manager.
- 4. Where the invitation to tender for timber authorized for harvest under a timber sale licence requires a bonus offer, and the amount of stumpage payable will be based on a cruise of the timber as authorized under section 106 of the *Act*, the upset stumpage value shall be equal to the upset stumpage rate determined by the person who determines the stumpage rate and shall be the greater of:
 - a. Seventy percent of the final estimated winning bid (FEWB) for that timber sale licence calculated according to section 4.5, or
 - b. The variable cost to prepare the timber for sale.

- 5. a. The upset stumpage rate for decked timber that is administered by BCTS shall be the upset stumpage rate requested by the timber sales manager.
 - b. If the timber sales manager intends to sell the decked timber competitively as a lump sum amount then the upset is the upset from (a) of this subsection multiplied by the volume determined by an authorized licenced scaler using a method approved by the minister.
- 6. The variable cost to prepare the timber for sale shall be calculated by the timber sales manager.

6.1.2 Prescribed Minimum Stumpage Rate

The minimum stumpage rate is prescribed by the minimum stumpage rate regulation (BC Regulation 354/87). The current minimum stumpage rate is \$0.25 per cubic metre.

6.1.3 Upset Stumpage Rate

The upset stumpage rate for a timber sale licence is the greater of:

- 1. The indicated upset stumpage rate, or
- 2. the prescribed minimum stumpage rate.

6.1.4 Stumpage Rate

- 1. The stumpage rate is the total of the upset stumpage rate plus the bonus bid, if any, that must be paid by the licensee.
- 2. Where the upset stumpage rate is determined under section 6.1.1(5) the stumpage rate applies to the timber species and volumes specified by the executive director, BCTS.

6.2 Stumpage Rate Calculation for a Cutting Authority Other than a Cutting Authority Entered into Under Section 20 of the *Act* or a Cutting Authority for which a Stumpage Rate is Determined Under Chapter 7

Sections 6.2.1 through 6.2.5 are the policies and procedures for determining a stumpage rate for a cutting authority other than timber sale licence entered into under section 20 of the *Act* or a cutting authority for which a stumpage rate is determined under chapter 7.

6.2.1 Indicated Rate (IR)

- 1. The IR is the difference between the final estimated winning bid (FEWB) determined for the cutting authority under section 4.5 and the tenure obligation adjustment (TOA) determined under section 5.10.
- 2. Expressed as an equation:

IR = FEWB - TOA

6.2.2 Prescribed Minimum Stumpage Rate

The minimum stumpage rate is prescribed by the Minimum Stumpage Rate Regulation (BC Regulation 354/87). The current minimum stumpage rate is \$0.25 per cubic metre.

6.2.3 Reserve Stumpage Rate

The reserve stumpage rate for a cutting authority is determined by selecting the greater of:

- 1. the indicated rate, or
- 2. the prescribed minimum stumpage rate.

6.2.4 Upset Stumpage Rate

The upset stumpage rate is the total of the reserve stumpage rate plus any administration and silviculture levies which may be charged under section 7.4.1.

6.2.5 Total Stumpage Rate

The total stumpage rate is the upset stumpage rate plus the bonus bid, if any, that must be paid by the licensee.

Miscellaneous Timber Pricing

Policies

December 1, 2011 **Amendment No. 11** 7-1

7.1 Average Stumpage Rates by District and Species

1. Revenue Branch shall produce a schedule of average sawlog stumpage rates for each species of timber in each forest district of the coast forest region. Those rates are effective on the date they are approved by the Director.

7.2 Community Forest Agreements and Woodlot Licences

1. a. Except as provided for under section 7.2.1, the sawlog stumpage rate (\$/m³) for each species of coniferous timber and zone harvested under a cutting authority issued under a community forest agreement or woodlot licence and their associated road permits will be:

	Zone				
Species	Northern Coast	Southern Coast			
Balsam	0.25	0.34			
Hemlock	0.35	0.29			
Cedar	0.53	0.75			
Cypress	0.69	0.65			
Fir	0.25	0.53			
Spruce	0.25	0.25			
Other	0.46	0.46			

- b. The Northern Coast Zone is the Haida Gwaii Forest District, North Coast Forest District and that part of the North Island-Central Coast Forest District within TFL 25 and all Crown land within the Mid-Coast Timber Supply Area boundaries.
- c. The Southern Coast Zone is the Coast Forest Region except the Northern Coast Zone as defined in 1(b).
- d. The stumpage rate determined under paragraph (a) of this subsection shall be redetermined on March 1st of each year in accordance with this subsection.
- 2. The sawlog stumpage rate for each species of coniferous timber harvested under a salvage permit issued under a woodlot licence is the rate prescribed in the table in section 7.2(1)(a) for the zone in which the salvage permit applies.
- 3. Section 7.3, 7.4, 7.4.1, 7.5 and 7.6 do not apply to community forest agreements, woodlot licences and associated road permits.

7.2.1 Woodlot Licences with Cutting Authorities under MPS

- 1. Where a cutting authority has been issued under a woodlot licence with an effective date after November 30, 2008, with an extended road amortization agreement that has been entered into under section 5.3.2.1, the stumpage rate will be calculated using the market pricing system.
- 2. The sawlog stumpage rate for a road permit is calculated using the procedures in section 7.3.

7.3 Road Permits

- 1. Except as provided in subsection (2) of this section, the stumpage rate for a road permit will be determined using Ministry stumpage billing records.
- 2. The stumpage rate for a road permit issued in conjunction with a timber sale licence entered into under section 20 of the *Act* will be the stumpage rate applicable to the cutting authority that authorizes harvesting in the cutting authority area to which the road permit provides access.
- 3. For the purposes of this section, a stumpage billing history record of timber harvested under a timber licence, where the timber licence area is within a tree farm licence area will be included with and be considered the stumpage billing history record of timber harvested under the tree farm licence.
- 4. a. Where the Ministry has a stumpage billing history record of 500 cubic metres or greater of timber harvested under a licence within the same district as the area to which the road permit applies, the stumpage rate for a road permit is the weighted average sawlog stumpage rate of cutting authorities, other than a road permit, for cutting authority areas that are located in the same forest district as the area to which the road permit applies, and that are issued under the licence that entitles the licensee to apply for the road permit.
 - b. The weighted average stumpage rate is the sum of the stumpage billed for all coniferous sawlogs during the billing period referred to in paragraph (c) of this subsection, divided by the sum of the volume of those species and grades.
 - c. The billing period referred to in paragraph (b) of this subsection for a road permit appraisal or reappraisal, will be updated annually effective February 1st and will be the twelve month period ending November 30th.
- 5. Where there is less than 500 cubic metres in the stumpage billing history records from which the stumpage rate may be determined under subsection (4), and the licence that the cutting authority is issued under does not provide for an allowable annual cut or has an allowable annual cut of Crown timber equal to or greater than 7 000 m³, the stumpage rate for a road permit is the weighted average sawlog stumpage rate of:
 - all cutting authorities, other than road permits, that are issued under the licence to which the road permit applies that entitles the licensee to apply for the road permit.
 - b. where there is less than 500 cubic metres in the stumpage billing history record from which the stumpage rate may be determined under paragraph (a) of this

- subsection, the person determining the stumpage rate will proceed to subsection (c) of this section.
- c. all the cutting authorities that do not provide for an allowable annual cut or have an allowable annual cut of Crown timber equal to or greater than 7 000 m³, other than road permits and timber sale licences entered into under Section 20 of the *Act*, that are for areas located in the same forest district as the area to which the road permit applies.
- 6. Where there is less than 500 cubic metres in the stumpage billing history records from which the stumpage rate may be determined under subsection (4), and the licence that the cutting authority is issued under has an allowable annual cut of Crown timber less than 7 000 m³ per year, the stumpage rate for a road permit is the weighted average sawlog stumpage rate of:
 - a. All cutting authorities, other than road permits and timber sale licences entered into under Section 20 of the *Act*, that are for licences that have an allowable annual cut of less than 7 000 m³ in the same forest district as the area to which the road permit applies.
 - b. Where there is less than 500 cubic metres in the stumpage billing history record from which the stumpage rate may be determined under paragraph (a) of this subsection, the person determining the stumpage rate will proceed to subsection (c) of this section.
 - c. All cutting authorities, other than road permits and timber sale licences entered into under Section 20 of the *Act*, that are for licences that have an allowable annual cut of less than 7 000 m³ in the same timber supply area as the area to which the road permit applies.
 - d. Where there is less than 500 cubic metres in the stumpage billing history record from which the stumpage rate may be determined under paragraph (c) of this subsection, the person determining the stumpage rate will proceed to subsection (e) of this section.
 - e. All cutting authorities, other than road permits and timber sale licences entered into under Section 20 of the *Act*, in the same forest district as the area to which the road permit applies.
- 7. The cost of a road constructed under a road permit may be eligible for inclusion as a tenure obligation adjustment under chapter 5 in the appraisal of the first tributary cutting authority.
- 8. All road permits will be reappraised in accordance with section 3.3.2.

7.4 Salvage Logging Stumpage Rates

- 1. The source of salvaged timber is:
 - a. Post-Harvest Material:
 - i. wooden culverts and bridges, and
 - ii. post-logging residue, and
 - b. Damaged Timber:
 - i. blowdown green and aged timber, and
 - ii. fire, disease, insect or physically damaged timber.
- 2. The qualifying criteria and methodology for calculating salvage logging stumpage rates for round logs is specified below:
 - a. post-harvest material must not be combined in the same cutting authority area with timber damaged through natural events.
 - b. except where damage to adjacent or contiguous timber occurs after harvesting is completed on the adjacent primary logging cutting permit area and the harvesting equipment has been demobilized from the area, damaged timber salvage cutting authority areas must be scattered, and not adjacent or contiguous to an existing cutting authority area.
 - c. the total cutting authority area for damaged salvage harvesting may vary in size but individual clearcut openings within the cutting authority area shall not exceed three hectares.
 - d. only damaged trees and hazard trees as approved by the Ministry may be removed on a damaged timber salvage cutting permit.
 - e. post-harvest salvage may only occur after primary logging has been satisfactorily completed and residue and waste assessments have been submitted to and accepted by the Ministry.
 - f. salvage cannot occur on a road right-of-way which has an active timber mark associated with it.
 - g. the stumpage rate will be fixed for a period not exceeding one year.
- 3. Where the source of the salvaged timber is damaged timber, the stumpage rate for each species of the salvaged timber in a forest district will be determined using

- schedule of average sawlog stumpage rates for damaged timber approved by the Director.
- 4. Where the source of the salvaged timber is post-harvest material, the stumpage rate for each species of timber in a forest district will be determined using the schedule of average sawlog stumpage rates for post-harvest material approved by the Director.

7.4.1 Levies for Salvage Forestry Licences to Cut Cutting Authorities

- 1. An administration levy may be added to the reserve stumpage rate. The administration levy is equal to the district manager's cost estimate of administration provided by the Crown for preparing a Forestry Licence to Cut for salvage timber. An administration cost estimate is made for every cutting authority where the district office has to prepare all details of a Forestry Licence to Cut for salvage. No levy is applicable to professional applications.
- 2. A basic silviculture levy may be added to the reserve stumpage rate. The levy is equal to the district manager's cost estimate of silviculture liability to be incurred by the Crown.

7.5 Cutting Authority Area With Less than 2 500 m³ of Timber Volume

- 1. Where a cutting authority area has less than 2 500 m³ of timber the stumpage rate may, at the discretion of the regional appraisal coordinator, be determined by using the stumpage rates that the Revenue Branch determines under section 7.1 for each of those species in the forest district in which the cutting authority area is located.
- 2. The stumpage rate calculated under this section is not adjusted quarterly.

7.6 Decked Timber

- 1. The stumpage rates for decked timber to be sold non-competitively shall be obtained from the schedule of average sawlog stumpage rates approved by the director under section 7.1 for the forest district in which the decked timber is located.
- 2. Where the stumpage rate(s) have been calculated under 1 of this section, the total stumpage rate(s) shall be fixed for a period not exceeding twelve months. If stumpage rates are required beyond twelve months, new rates are to be re-calculated using the applicable average sawlog stumpage rate table approved by the director.

7.7 Linear Tenures

- 1. For this section:
 - "Linear tenure" means a licence to cut issued for a:
 - a. right-of-way issued under an authority other than the Forest Act, or
 - b. a pipeline right-of-way, or
 - c. a highway right-of-way for a road administered by the *Ministry of Transportation and Infrastructure*, or
 - d. transmission line, penstock, or powerhouse, or
 - e. a forestry licence to cut issued under section 47.6(3) of the Act in conjunction with a BC Timber Sales road development contract.
 - "Licensee" means the licensee who has been issued a linear tenure.
- 2. The stumpage rate for a linear tenure shall be obtained from the schedule of average sawlog stumpage rates approved by the director under section 7.1, for the forest district in which the cutting authority area for the linear tenure is located.
- 3. A stumpage rate determined under this section shall be redetermined in accordance with section 3.3.4.
- 4. Notwithstanding any other paragraph in this section, if the total volume exceeds 2 500 m³ the stumpage rate for a linear tenure may be determined through a full appraisal. Where a stumpage rate has been determined under this subsection, the procedures in chapter 3 shall apply.

7.8 Controlled Recreation Areas

- 1. The stumpage rate for a cutting authority area located within a Controlled Recreation Area (CRA) shall be the stumpage rate approved by the director under section 7.8.1, for the forest region in which the cutting authority area in the CRA is located.
- 2. A stumpage rate determined under this section shall be redetermined in accordance with section 3.3.5.
- 3. Notwithstanding any other paragraph in this section, the stumpage rate for a cutting authority area in a CRA may be determined through a full appraisal. Where a stumpage rate has been determined under this subsection, the procedures in chapter 3 shall apply.

7.8.1 CRA Stumpage Rate

1. Pricing Branch shall produce the average appraised sawlog stumpage rate for the coast forest region. This rate is approved by the director for each quarter (January 1, April 1, July 1 and October 1).

7.9 Miscellaneous Stumpage Rates

Miscellaneous Stumpage Rates

1. Unless otherwise specified in a cutting authority, Table 7-1 in effect on the date of scale shall be used to determine the stumpage rates for deciduous species, low grade logs and timber in specified areas.

Special Forest Products

2. Unless otherwise specified in a cutting authority, Table 7-2 in effect on the date of scale shall be used to determine the stumpage rates for the specified products from all sources of Crown timber.

7.9.1 Marine Log Salvage

7.9.1.1 Beachcomb

A beachcomb rate may apply to logs salvaged in the Vancouver log salvage district under Part 9 of the *Act*, and stray logs salvaged elsewhere in coastal waters.

The stumpage rate for beachcomb is listed in table 7-1.

7.9.1.2 Root Buck

A root buck rate may apply to any species where the roots are attached at the time stray logs are salvaged in coastal waters. Excludes logs salvaged from coastal waters within the boundaries of the North Coast and Kalum Forest Districts.

The rate for root buck is listed in table 7-1.

7.9.1.3 Wahleach Island Catchment Basin

The stumpage rate for logs salvaged at Wahleach Island catchment basin operated by B.C. Debris Control Board is listed in table 7-1.

7.9.1.4 Deadhead Logs

A deadhead rate may apply to deadhead logs as defined in the log salvage regulation, salvaged in coastal waters and subject to scaling requirements under part 6 of the *Act*.

The stumpage rate for deadhead logs is listed in table 7-1.

Table 7-1: Miscellaneous Stumpage Rates

Species	Product Code	Logs	Stumpage Rate (\$/m³)
Deciduous	N/A	All (except grades 'Y', 'Z')	\$1.00
Yew, Arbutus, Aspen, Willow	N/A	All	\$0.25
Hemlock & Balsam	N/A	Grade 'U'	\$0.25
Coniferous	N/A	Grade 'X'	\$0.25
All Species	N/A	Grade 'Y'	\$0.25
All Species	RB	Root buck	\$7.80
All Species	N/A	Beachcomb (BC)	\$0.70
All Species	N/A	Wahleach Island catchment basin (DH)	\$0.25
All Species	N/A	Deadhead logs (DH)	\$0.25

Table 7-2: Special Forest Products Stumpage Rates

Species	Product Code	Product	Stumpage Rate
All Species	CA	Cants (produced from dead and down post-logging residue)	\$9.60/m ³
All Species	FW	Firewood (round or split) - maximum length 1.2 m	\$1.00/m ³
All Species	MT	Mining Timbers - maximum length 2.4 m	\$3.00/m ³
All Species (except Cedar)	PR	Posts and Rails (split and round)	\$1.20/m ³
Cedar	PR	Posts and Rails (split and round)	\$3.00/m ³
All Species	SB	Shake and Shingle Bolts, Blocks and Blanks	\$5.30/m ³
All Species	SK	Shakes	\$6.00/m ³
All Species	SS	Stakes and Sticks (Car Stakes, Grape Stakes, Hop Poles, Lagging (split, Orchard Props, Pickets and Palings, Stakes and Stocks (sticks))	\$1.20/m ³
All Species	СН	Woodchips	\$0.50/m ³
All Species	HF	Hogged tree material	\$0.25/m ³
All Species	XM	Christmas Trees Less than 3 m 3 m to 5 m greater than 5 m	\$1.00 each

Cants are produced from dead and down post-logging material that would not make a sawlog as determined by the regional manager.

Appendices

Appendix I Equipment and Labour Rates

(Cost Base July 1, 2007)

Crawler Tractor Cat D9N (years: 1994 thru 1998) 261.85 Crawler Tractor Cat D8T, Komatsu D155AX-5B 219.55 Crawler Tractor Cat D7R, Deere 950C, Komatsu D65/85/87 187.90 Crawler Tractor Cat D6, Dresser TD15H, Komatsu D61 149.20 Crawler Tractor Cat D6, Case 850, Komatsu D37/39/41 125.15 Rock Drill (includes labour) Compressor: 750 cfm on tank chassis + 5%for Tank Drill 226.07 Grader Cat 140H, Deere 772, Case 885 135.75 Front End Loader (Gavel) Cat 966G, Komatsu WA450, Case 921C 155.30 Front End Loader (Logs) Cat 972G, Komatsu WA450, Case 921C 155.30 Hydraulic Excavator incl. Brush Guard & Thumb Hitachi ZX3450LC, Komatsu PC400LC-7 265.10 Hydraulic Excavator incl. Brush Guard & Thumb Hitachi ZX270LC, Wantsu PC300/308 192.28 Hydraulic Excavator incl. Brush Guard & Thumb Cat 325CL, Komatsu PC300/308 192.28 Hydraulic Excavator incl. Brush Guard & Thumb Cat 325CL, Komatsu PC20LC-6, JD 230CLC 162.75 Hydraulic Excavator incl. Brush Guard & Thumb Cat 325CL, Wantsu PC20LC-6, JD 200C-LC 162.75 Hydraulic Excavator incl. Brush Guard & Thumb <th>MACHINE DESCRIPTION</th> <th>TYPICAL MODEL</th> <th>\$/HOUR</th>	MACHINE DESCRIPTION	TYPICAL MODEL	\$/HOUR
Crawler Tractor Cat D8T, Komatsu D155AX-5B 219.55 Crawler Tractor Cat D7R, Deere 950C, Komatsu D65/85/87 187.90 Crawler Tractor Cat D6, Dresser TD15H, Komatsu D61 149.20 Crawler Tractor Cat D6, Case 850, Komatsu D37/39/41 125.15 Rock Drill (includes labour) Compressor: 750 cfm on tank chassis + 5%for Tank Drill 226.07 Grader Cat 140H, Deere 772, Case 885 135.75 Front End Loader (Gravel) Cat 96G, Komatsu WA450, Case 921C 155.30 Front End Loader (Logs) Cat 996G, Komatsu WA450, Volvo L180E 180.10 Hydraulic Excavator incl. Brush Guard & Thumb Hitachi ZX450LC, Komatsu PC400LC-7 265.10 Hydraulic Excavator incl. Brush Guard & Thumb Komatsu PC300/400 218.13 Hydraulic Excavator incl. Brush Guard & Thumb Cat 325CL, Hitachi ZX270LC, D2 200CL 192.28 Hydraulic Excavator incl. Brush Guard & Thumb Cat 322CL, Komatsu PC220LC-6, JD 230CLC 162.75 Hydraulic Excavator incl. Brush Guard & Thumb Cat 322CL, Hitachi ZX270LC, JD 200C-LC 152.02 Gradall (Wheel Excavator 70,0000 lbs +) Cat 322CL, Hitachi ZX200L-6, JD 230CLC 152.02 Gradall (Wheel Excavator	Crawler Tractor	Cat D9R/T, Komatsu D275	288.05
Crawler Tractor Cat D7R, Deere 950C, Komatsu D65/85/87 187.90 Crawler Tractor Cat D6, Dresser TD15H, Komatsu D61 149.20 Crawler Tractor Cat D5, Case 850, Komatsu D37/39/41 125.15 Rock Drill (includes labour) Cat D6, Dresser TD15H, Komatsu D37/39/41 125.15 Grader Cat J6, Deser 772, Case 885 135.75 Front End Loader (Gravel) Cat 966G, Komatsu WA450, Case 921C 155.30 Front End Loader (Logs) Cat 972G, Komatsu WA500, Volvo L180E 180.10 Hydraulic Excavator incl. Brush Guard & Thumb Hitachi ZX450LC, Komatsu PC400LC-7 265.10 Hydraulic Excavator incl. Brush Guard & Thumb Komatsu PC300/400 218.13 Hydraulic Excavator incl. Brush Guard & Thumb Hitachi ZX350LC, Komatsu PC300/308 192.28 Hydraulic Excavator incl. Brush Guard & Thumb Cat 325CL, Hitachi ZX270LC, JD 230CLC 176.17 Hydraulic Excavator incl. Brush Guard & Thumb Cat 322CL, Komatsu PC300/308 192.28 Gradall (Wheel Excavator 70,0000 lbs +) Cat 322CL, Hitachi ZX270LC, JD 200C-LC 162.75 Hydraulic Excavator incl. Brush Guard & Thumb Cat 320CL, Hitachi ZX200LC-6, JD 200C-LC 152.02 Gravel Tr	Crawler Tractor	Cat D9N (years: 1994 thru 1998)	261.85
Crawler Tractor Cat D6, Dresser TD15H, Komatsu D61 149.20 Crawler Tractor Cat D5, Case 850, Komatsu D37/39/41 125.15 Rock Drill (includes labour) Cart D5, Case 850, Komatsu D37/39/41 125.15 Rock Drill (includes labour) Compressor: 750 cfm on tank chassis + 5%for Tank Drill 226.07 Grader Cat 140H, Deere 772, Case 885 135.75 Front End Loader (Gravel) Cat 9666, Komatsu WA450, Case 921C 155.30 Front End Loader (Logs) Cat 972G, Komatsu WA450, Case 921C 155.30 Hydraulic Excavator incl. Brush Guard & Thumb Hittachi ZX450LC, Komatsu PC400LC-7 265.10 Hydraulic Excavator incl. Brush Guard & Thumb Hittachi ZX350LC, Komatsu PC400LC-7 265.10 Hydraulic Excavator incl. Brush Guard & Thumb Cat 325CL, Hitachi ZX270LC, JD 270CL 176.17 Hydraulic Excavator incl. Brush Guard & Thumb Cat 325CL, Komatsu PC220LC-6, JD 230CLC 162.75 Hydraulic Excavator incl. Brush Guard & Thumb Cat 325CL, Hitachi ZX270LC, JD 270CL 176.17 Hydraulic Excavator incl. Brush Guard & Thumb Cat 325CL, Hitachi ZX270LC-6, JD 230CLC 162.75 Hydraulic Excavator incl. Brush Guard & Thumb Cat 325CL, Hitachi ZX270LC-JD 200C-LC	Crawler Tractor	Cat D8T, Komatsu D155AX-5B	219.55
Crawler Tractor Cat D5, Case 850, Komatsu D37/39/41 125.15 Rock Drill (includes labour) Compressor: 750 cfm on tank chassis + 5%for Tank Drill 226.07 Grader Cat 140H, Deere 772, Case 885 135.75 Front End Loader (Gravel) Cat 966G, Komatsu WA450, Case 921C 155.30 Front End Loader (Logs) Cat 972G, Komatsu WA500, Volvo L180E 180.10 Hydraulic Excavator incl. Brush Guard & Thumb Hitachi ZX450LC, Komatsu PC400LC-7 265.10 Hydraulic Excavator incl. Brush Guard & Thumb Komatsu PC300/400 218.13 Hydraulic Excavator incl. Brush Guard & Thumb Komatsu PC300/400 218.13 Hydraulic Excavator incl. Brush Guard & Thumb Cat 325CL, Hitachi ZX270LC, JD 270CL 176.17 Hydraulic Excavator incl. Brush Guard & Thumb Cat 325CL, Komatsu PC300/308 192.28 Hydraulic Excavator incl. Brush Guard & Thumb Cat 325CL, Komatsu PC20LC-6, JD 230CLC 162.75 Hydraulic Excavator incl. Brush Guard & Thumb Cat 325CL, Hitachi ZX270LC, JD 270CL 176.17 Hydraulic Excavator incl. Brush Guard & Thumb Cat 325CL, Hitachi ZX270LC-6, JD 230CLC 152.02 Gradel (Wheel Excavator incl. Brush Guard & Thumb Cat 325CL, Hitachi ZX450LC, Komatsu PC3	Crawler Tractor	Cat D7R, Deere 950C, Komatsu D65/85/87	187.90
Compressor: 750 cfm on tank chassis + 5%for Tank Drill	Crawler Tractor	Cat D6, Dresser TD15H, Komatsu D61	149.20
Tank Drill	Crawler Tractor	Cat D5, Case 850, Komatsu D37/39/41	125.15
Front End Loader (Gravel) Cat 966G, Komatsu WA450, Case 921C 155.30 Front End Loader (Logs) Cat 972G, Komatsu WA500, Volvo L180E 180.10 Hydraulic Excavator inc. Brush Guard & Thumb Hitachi ZX450LC, Komatsu PC400LC-7 265.10 Hydraulic Excavator incl. Brush Guard & Thumb Komatsu PC300/400 218.13 Hydraulic Excavator incl. Brush Guard & Thumb Hitachi ZX350LC, Komatsu PC300/308 192.28 Hydraulic Excavator incl. Brush Guard & Thumb Cat 325CL, Hitachi ZX270LC, JD 270CL 176.17 Hydraulic Excavator incl. Brush Guard & Thumb Cat 322CL, Komatsu PC220LC-6, JD 230CLC 162.75 Hydraulic Excavator incl. Brush Guard & Thumb Cat 320CL, Hitachi ZX200LC-6, JD 200C-LC 162.75 Hydraulic Excavator incl. Brush Guard & Thumb Cat 320CL, Hitachi ZX200LC-6, JD 200C-LC 162.02 Gradall (Wheel Excavator 70,0000 lbs +) Cat M325D L MH 176.00 Logging Truck (Highway) 6 Axle tandern tractor & lowbed w/booster 109.10 Self Loading Log Truck Highway log truck + 5 tonne deck crane 121.65 Gravel Truck 10.7 m³ (14 c u yd) \$93.83 Gravel Truck Articulated (labour included) 25 - 29 tonne: Cat 725, Terex TA25 150.	Rock Drill (includes labour)		226.07
Front End Loader (Logs)	Grader	Cat 140H, Deere 772, Case 885	135.75
Hydraulic Excavator inc. Brush Guard & Thumb Hitachi ZX450LC, Komatsu PC400LC-7 265.10 Hydraulic Excavator incl. Brush Guard & Thumb Hitachi ZX450LC, Komatsu PC300/308 192.28 Hydraulic Excavator incl. Brush Guard & Thumb Hitachi ZX350LC, Komatsu PC300/308 192.28 Hydraulic Excavator incl. Brush Guard & Thumb Cat 325CL, Hitachi ZX270LC, JD 270CL 176.17 Hydraulic Excavator incl. Brush Guard & Thumb Cat 322CL, Komatsu PC220LC-6, JD 230CLC 162.75 Hydraulic Excavator incl. Brush Guard & Thumb Cat 322CL, Hitachi ZX200LC-6, JD 200C-LC 152.02 Gradall (Wheel Excavator 70,0000 lbs +) Logging Truck (Highway) 6 Axle tandem tractor & lowbed w/booster 109.10 Logging Truck (Highway) 6 Axle tandem tractor & lowbed w/booster 121.65 Gravel Truck 10.7 m³ (14 cu yd) Sp3.83 Gravel Truck Articulated (labour included) 25 - 29 tonne: Cat 730, Deere 300D 167.60 Gravel Truck Articulated (labour included) 20 - 24 tonne: Cat 725, Terex TA25 150.80 Lowbed 5 axle unit: tandem tractor and lowbed 98.60 Concrete Mix Truck 6.1 m³ (8 cu. yd.) 96.20 Concrete Wixer (labour not included) 0.17 m³ (6 cu.ft.) 7.40 Crane - Truck Mounted 18 tonnes 107.30 Soft Track Skidder KMC/FMC 2100/2400 (out of date model) 17.30 Soft Track Skidder Cat 515 plus 2.7t to 3.6t roller 17.40 Tractor and Grid Roller 18.00 Labourer Group I: Includes 40% payroll loading 3.3.58 Crib/Culvert Maker, Powderman Group VIII: Includes 40% payroll loading 3.5.71 Rockdriller & Powderman (fer-load & blast only) Group VIII & XI:Includes 40% payroll loading 76.78 Bridgeman 7radesman: Includes 40% payroll loading 76.78	Front End Loader (Gravel)	Cat 966G, Komatsu WA450, Case 921C	155.30
Hydraulic Excavator incl. Brush Guard & Thumb Hydraulic Excavator incl. Brush Guard & Thumb Hitachi ZX350LC, Komatsu PC300/308 Hydraulic Excavator incl. Brush Guard & Thumb Hitachi ZX350LC, Komatsu PC300/308 Hydraulic Excavator incl. Brush Guard & Thumb Cat 325CL, Hitachi ZX270LC, JD 270CL Hydraulic Excavator incl. Brush Guard & Thumb Cat 322CL, Komatsu PC220LC-6, JD 230CLC Hydraulic Excavator incl. Brush Guard & Thumb Cat 322CL, Komatsu PC220LC-6, JD 230CLC Hydraulic Excavator 70,0000 lbs +) Cat M325D L MH Logging Truck (Highway) Gaxle tandem tractor & lowbed w/booster Logging Truck (Highway) Gaxle tandem tractor & lowbed w/booster Highway log truck + 5 tonne deck crane 121.65 Gravel Truck 10.7 m³ (14 cu yd) S93.83 Gravel Truck Articulated (labour included) 25 - 29 tonne: Cat 730, Deere 300D 167.60 Gravel Truck Articulated (labour included) 20 - 24 tonne: Cat 725, Terex TA25 150.80 Concrete Mix Truck Goncrete Mix Truck Goncrete Wixer (labour not included) 3.65 m - 6.10 m (12' to 21') 4.88 Concrete Wixer (labour not included) 0.17 m³ (6 cu.ft.) 7.30 Concrete Mixer (labour not included) 18 tonnes 107.30 Soft Track Skidder KMC/FMC 2100/2400 (out of date model) 143.60 Rubber Tired Skidder Cat 515 plus grid roller 114.40 Labourer Group I: Includes 40% payroll loading 3.3.58 Crib/Culvert Maker, Powderman Group VII: Includes 40% payroll loading 3.5.71 Rockdriller & Powderman (fer-load & blast only) Group VII & XI:Includes 40% payroll loading 76.78 Bridgeman Fradesman: Includes 40% payroll loading 76.78 Bridgeman Fradesman: Includes 40% payroll loading 76.78	Front End Loader (Logs)	Cat 972G, Komatsu WA500, Volvo L180E	180.10
Hydraulic Excavator incl. Brush Guard & Thumb Hitachi ZX350LC, Komatsu PC300/308 Hydraulic Excavator incl. Brush Guard & Thumb Cat 325CL, Hitachi ZX270LC, JD 270CL Hydraulic Excavator incl. Brush Guard & Thumb Cat 325CL, Hitachi ZX270LC, JD 230CLC Hydraulic Excavator incl. Brush Guard & Thumb Cat 322CL, Komatsu PC220LC-€, JD 230CLC Hydraulic Excavator 70,0000 lbs +) Cat 322CL, Hitachi ZX200LC-€, JD 200C-LC Gradall (Wheel Excavator 70,0000 lbs +) Cat M325D L MH 176.00 Logging Truck (Highway) 6 Axle tandem tractor & lowbed w/booster 109.10 Self Loading Log Truck Highway log truck + 5 tonne deck crane 121.65 Gravel Truck Gravel Truck Articulated (labour included) 25 - 29 tonne: Cat 730, Deere 300D 167.60 Gravel Truck Articulated (labour included) 20 - 24 tonne: Cat 725, Terex TA25 150.80 Concrete Mix Truck 6.1 m³ (8 cu. yd.) 96.20 Concrete Wixer (labour not included) 3.65 m - 6.10 m (12' to 21') 4.88 Concrete Wixer (labour not included) 0.17 m³ (6 cu.ft.) 7.40 Crane - Truck Mounted 18 tonnes Soft Track Skidder KMC/FMC 2100/2400 (out of date model) 199.55 Vibrator Compactor Cat 515 plus 2.7t to 3.6t roller 113.60 Tractor and Grid Roller Cat 515 plus grid roller 114.40 Labourer Group I: Includes 40% payroll loading 3.5.87 Crib/Culvert Maker, Powderman Group VII:Includes 40% payroll loading 3.5.87 Rockdriller & Powderman (fe⊢load & blast only) Group VII & XI:Includes 40% payroll loading 76.78 Bridgeman Fowersaw (labour not included) All: one man, over 20" blade 3.50	Hydraulic Excavator inc. Brush Guard & Thumb	Hitachi ZX450LC, Komatsu PC400LC-7	265.10
Hydraulic Excavator incl. Brush Guard & Thumb Cat 325CL, Hitachi ZX270LC, JD 270CL Hydraulic Excavator incl. Brush Guard & Thumb Cat 322CL, Komatsu PC220LC-6, JD 230CLC Hydraulic Excavator incl. Brush Guard & Thumb Cat 322CL, Hitachi ZX200LC-6, JD 200C-LC Hydraulic Excavator 70,0000 lbs +) Cat M325D L MH 176.00 Logging Truck (Highway) 6 Axle tandem tractor & lowbed w/booster 109.10 Self Loading Log Truck Highway log truck + 5 tonne deck crane 121.65 Gravel Truck Articulated (labour included) 25 - 29 tonne: Cat 730, Deere 300D 167.60 Gravel Truck Articulated (labour included) 20 - 24 tonne: Cat 725, Terex TA25 150.80 Lowbed 5 axle unit: tandem tractor and lowbed 98.60 Concrete Mix Truck 6.1 m³ (8 cu. yd.) 96.20 Concrete Wixer (labour not included) 0.17 m³ (6 cu.ft.) 7.40 Crane - Truck Mounted 18 tonnes 107.30 Soft Track Skidder KMC/FMC 2100/2400 (out of date model) Fubrator Compactor Cat 515 plus 2.7t to 3.6t roller Tractor and Grid Roller Cat 515 plus grid roller Cat 515 plus grid roller 113.60 Crib/Culvert Maker, Powderman Group VII:Includes 40% payroll loading 3.5.71 Rockdriller & Powderman (fer-load & blast only) Bridgeman Fradesman: Includes 40% payroll loading Tradesman: Includes 40% payroll loading All: one man, over 20" blade 3.50	Hydraulic Excavator incl. Brush Guard & Thumb	Komatsu PC300/400	218.13
Hydraulic Excavator incl. Brush Guard & Thumb Cat 322CL, Komatsu PC220LC-6, JD 230CLC Hydraulic Excavator incl. Brush Guard & Thumb Cat 320CL, Hitachi ZX200LC-6, JD 200C-LC 152.02 Gradall (Wheel Excavator 70,0000 lbs +) Cat M325D L MH 176.00 Logging Truck (Highway) 6 Axle tandem tractor & lowbed w/booster 109.10 Self Loading Log Truck Highway log truck + 5 tonne deck crane 121.65 Gravel Truck 10.7 m³ (14 cu yd) \$93.83 Gravel Truck Articulated (labour included) 25 - 29 tonne: Cat 730, Deere 300D 167.60 Gravel Truck Articulated (labour included) 20 - 24 tonne: Cat 725, Terex TA25 150.80 Lowbed 5 axle unit: tandem tractor and lowbed 98.60 Concrete Mix Truck 6.1 m³ (8 cu. yd.) 96.20 Concrete Vibrator (labour not included) 3.65 m - 6.10 m (12' to 21') 4.88 Concrete Mixer (labour not included) 0.17 m³ (6 cu.ft.) 7.40 Crane - Truck Mounted 18 tonnes 107.30 Soft Track Skidder KMC/FMC 2100/2400 (out of date model) 143.60 Rubber Tired Skidder Clark F/H-67,TJ 360-D (out of date model) 99.55 Vibrator Compactor Cat 515 plus 2.7t to 3.6t roller 113.60 Tractor and Grid Roller Cat 515 plus grid roller 114.40 Labourer Group I: Includes 40% payroll loading 3.3.30 Roadman Group VII: Includes 40% payroll loading 3.3.58 Crib/Culvert Maker, Powderman Group VII: Includes 40% payroll loading 76.78 Bridgeman Tradesman: Includes 40% payroll loading 76.78 Bridgeman Fowersaw (labour not included) All: one man, over 20" blade	Hydraulic Excavator incl. Brush Guard & Thumb	Hitachi ZX350LC, Komatsu PC300/308	192.28
Hydraulic Excavator incl. Brush Guard & Thumb Cat 320CL, Hitachi ZX200LC-5, JD 200C-LC Gradall (Wheel Excavator 70,0000 lbs +) Cat M325D L MH 176.00 Logging Truck (Highway) 6 Axle tandem tractor & lowbed w/booster 109.10 Self Loading Log Truck Highway log truck + 5 tonne deck crane 121.65 Gravel Truck Gravel Truck Articulated (labour included) 25 - 29 tonne: Cat 730, Deere 300D 167.60 Gravel Truck Articulated (labour included) 20 - 24 tonne: Cat 725, Terex TA25 150.80 Lowbed 5 axle unit: tandem tractor and lowbed 98.60 Concrete Mix Truck 6.1 m³ (8 cu. yd.) Concrete Wixer (labour not included) 7.40 Concrete Mixer (labour not included) 18 tonnes 107.30 Soft Track Skidder KMC/FMC 2100/2400 (out of date model) Rubber Tired Skidder Clark F/H-67,TJ 360-D (out of date model) 99.55 Vibrator Compactor Cat 515 plus 2.7t to 3.6t roller 113.60 Tractor and Grid Roller Cat 515 plus grid roller 124.40 Labourer Group 1: Includes 40% payroll loading 3.58 Crib/Culvert Maker, Powderman Group VII: Includes 40% payroll loading 3.58 Group VIII: Includes 40% payroll loading 76.78 Bridgeman Tradesman: Includes 40% payroll loading 76.78 Bridgeman All: one man, over 20" blade	Hydraulic Excavator incl. Brush Guard & Thumb	Cat 325CL, Hitachi ZX270LC, JD 270CL	176.17
Gradall (Wheel Excavator 70,0000 lbs +) Logging Truck (Highway) 6 Axle tandem tractor & lowbed w/booster 109.10 Self Loading Log Truck Highway log truck + 5 tonne deck crane 121.65 Gravel Truck Gravel Truck Articulated (labour included) 25 - 29 tonne: Cat 730, Deere 300D 167.60 Gravel Truck Articulated (labour included) 20 - 24 tonne: Cat 725, Terex TA25 150.80 Lowbed 5 axle unit: tandem tractor and lowbed 98.60 Concrete Mix Truck 6.1 m³ (8 cu. yd.) Concrete Vibrator (labour not included) 0.17 m³ (6 cu.ft.) 7.40 Crane - Truck Mounted 18 tonnes Soft Track Skidder KMC/FMC 2100/2400 (out of date model) Rubber Tired Skidder Clark F/H-67,TJ 360-D (out of date model) 7ractor and Grid Roller Cat 515 plus 2.7t to 3.6t roller 114.40 Labourer Group I: Includes 40% payroll loading 3.58 Crib/Culvert Maker, Powderman Group VII: Includes 40% payroll loading 3.571 Rockdriller & Powderman (fer-load & blast only) Bridgeman Tradesman: Includes 40% payroll loading 7radesman Tradesman: Includes 40% payroll loading 7radesman:	Hydraulic Excavator incl. Brush Guard & Thumb	Cat 322CL, Komatsu PC220LC-6, JD 230CLC	162.75
Logging Truck (Highway) 6 Axle tandem tractor & lowbed w/booster 109.10 Self Loading Log Truck Highway log truck + 5 tonne deck crane 121.65 Gravel Truck 10.7 m³ (14 cu yd) \$93.83 Gravel Truck Articulated (labour included) 25 - 29 tonne: Cat 730, Deere 300D 167.60 Gravel Truck Articulated (labour included) 20 - 24 tonne: Cat 725, Terex TA25 150.80 Lowbed 5 axle unit: tandem tractor and lowbed 98.60 Concrete Mix Truck 6.1 m³ (8 cu. yd.) 96.20 Concrete Vibrator (labour not included) 3.65 m - 6.10 m (12' to 21') 4.88 Concrete Mixer (labour not included) 0.17 m³ (6 cu.ft.) 7.40 Crane - Truck Mounted 18 tonnes 107.30 Soft Track Skidder KMC/FMC 2100/2400 (out of date model) Vibrator Compactor Cat 515 plus 2.7t to 3.6t roller 113.60 Tractor and Grid Roller Cat 515 plus grid roller 114.40 Labourer Group I: Includes 40% payroll loading 33.38 Roadman Group VII:Includes 40% payroll loading 35.26 Crib/Culvert Maker, Powderman Group VIII: Includes 40% payroll loading 35.71 Rockdriller & Powderman (fer-load & blast only) Bridgeman Tradesman: Includes 40% payroll loading 76.78 Bridgeman Fowersaw (labour not included) All: one man, over 20" blade	Hydraulic Excavator incl. Brush Guard & Thumb	Cat 320CL, Hitachi ZX200LC-5, JD 200C-LC	152.02
Self Loading Log Truck Gravel Truck Gravel Truck Articulated (labour included) Description of the process of th	Gradall (Wheel Excavator 70,0000 lbs +)	Cat M325D L MH	176.00
Gravel Truck 10.7 m³ (14 cu yd) \$93.83 Gravel Truck Articulated (labour included) 25 - 29 tonne: Cat 730, Deere 300D 167.60 Gravel Truck Articulated (labour included) 20 - 24 tonne: Cat 725, Terex TA25 150.80 Lowbed 5 axle unit: tandem tractor and lowbed 98.60 Concrete Mix Truck 6.1 m³ (8 cu. yd.) 96.20 Concrete Vibrator (labour not included) 3.65 m - 6.10 m (12' to 21') 4.88 Concrete Mixer (labour not included) 0.17 m³ (6 cu.ft.) 7.40 Crane - Truck Mounted 18 tonnes 107.30 Soft Track Skidder KMC/FMC 2100/2400 (out of date model) 143.60 Rubber Tired Skidder Clark F/H-67,TJ 360-D (out of date model) 99.55 Vibrator Compactor Cat 515 plus 2.7t to 3.6t roller 113.60 Tractor and Grid Roller Cat 515 plus grid roller 114.40 Labourer Group I: Includes 40% payroll loading 33.30 Roadman Group VII: Includes 40% payroll loading 35.71 Rockdriller & Powderman (fer-load & blast only) Group VII & XI:Includes 40% payroll loading 76.78 Bridgeman Tradesman: Includes 40% payroll loading 42.34 Powersaw (labour not included) All: one man, over 20" blade 3.50	Logging Truck (Highway)	6 Axle tandem tractor & lowbed w/booster	109.10
Gravel Truck Articulated (labour included) 25 - 29 tonne: Cat 730, Deere 300D 167.60 Gravel Truck Articulated (labour included) 20 - 24 tonne: Cat 725, Terex TA25 150.80 Lowbed 5 axle unit: tandem tractor and lowbed 98.60 Concrete Mix Truck 6.1 m³ (8 cu. yd.) 96.20 Concrete Vibrator (labour not included) 3.65 m - 6.10 m (12' to 21') 4.88 Concrete Mixer (labour not included) 0.17 m³ (6 cu.ft.) 7.40 Crane - Truck Mounted 18 tonnes 107.30 Soft Track Skidder KMC/FMC 2100/2400 (out of date model) 143.60 Rubber Tired Skidder Clark F/H-67,TJ 360-D (out of date model) 99.55 Vibrator Compactor Cat 515 plus 2.7t to 3.6t roller 113.60 Tractor and Grid Roller Cat 515 plus grid roller 114.40 Labourer Group I: Includes 40% payroll loading 33.30 Roadman Group VII:Includes 40% payroll loading 35.26 Crib/Culvert Maker, Powderman Group VIII: Includes 40% payroll loading 35.26 Landingman Group VIII: Includes 40% payroll loading 35.71 Rockdriller & Powderman (for-load & blast only) Group VII & XI:Includes 40% payroll loading 76.78 Bridgeman Tradesman: Includes 40% payroll loading 76.78 All: one man, over 20" blade	Self Loading Log Truck	Highway log truck + 5 tonne deck crane	121.65
Gravel Truck Articulated (labour included) 20 - 24 tonne: Cat 725, Terex TA25 150.80 Lowbed 5 axle unit: tandem tractor and lowbed 98.60 Concrete Mix Truck 6.1 m³ (8 cu. yd.) Concrete Vibrator (labour not included) 3.65 m - 6.10 m (12' to 21') 4.88 Concrete Mixer (labour not included) 0.17 m³ (6 cu.ft.) 7.40 Crane - Truck Mounted 18 tonnes 107.30 Soft Track Skidder KMC/FMC 2100/2400 (out of date model) Vibrator Compactor Cat 515 plus 2.7t to 3.6t roller 113.60 Tractor and Grid Roller Cat 515 plus grid roller 114.40 Labourer Group I: Includes 40% payroll loading 33.30 Roadman Group VII:Includes 40% payroll loading 35.26 Landingman Group VIII: Includes 40% payroll loading 35.71 Rockdriller & Powderman (fer-load & blast only) Bridgeman Tradesman: Includes 40% payroll loading 76.78 Powersaw (labour not included) All: one man, over 20" blade	Gravel Truck	10.7 m ³ (14 cu yd)	\$93.83
Lowbed 5 axle unit: tandem tractor and lowbed 98.60 Concrete Mix Truck 6.1 m³ (8 cu. yd.) 96.20 Concrete Vibrator (labour not included) 3.65 m - 6.10 m (12' to 21') 4.88 Concrete Mixer (labour not included) 0.17 m³ (6 cu.ft.) 7.40 Crane - Truck Mounted 18 tonnes 107.30 Soft Track Skidder KMC/FMC 2100/2400 (out of date model) 143.60 Rubber Tired Skidder Clark F/H-67,TJ 360-D (out of date model) 99.55 Vibrator Compactor Cat 515 plus 2.7t to 3.6t roller 113.60 Tractor and Grid Roller Cat 515 plus grid roller 114.40 Labourer Group II: Includes 40% payroll loading 33.30 Roadman Group VII:Includes 40% payroll loading 35.26 Landingman Group VIII: Includes 40% payroll loading 35.71 Rockdriller & Powderman (fer-load & blast only) Group VII & XI:Includes 40% payroll loading 76.78 Bridgeman Tradesman: Includes 40% payroll loading 42.34 Powersaw (labour not included) All: one man, over 20" blade 3.50	Gravel Truck Articulated (labour included)	25 - 29 tonne: Cat 730, Deere 300D	167.60
Concrete Mix Truck Concrete Vibrator (labour not included) 3.65 m - 6.10 m (12' to 21') 4.88 Concrete Mixer (labour not included) 0.17 m³ (6 cu.ft.) 7.40 Crane - Truck Mounted 18 tonnes 107.30 Soft Track Skidder KMC/FMC 2100/2400 (out of date model) 143.60 Rubber Tired Skidder Clark F/H-67,TJ 360-D (out of date model) 99.55 Vibrator Compactor Cat 515 plus 2.7t to 3.6t roller 113.60 Tractor and Grid Roller Cat 515 plus grid roller 114.40 Labourer Group I: Includes 40% payroll loading 33.30 Roadman Group VII:Includes 40% payroll loading 35.26 Crib/Culvert Maker, Powderman Group VIII: Includes 40% payroll loading 35.71 Rockdriller & Powderman (for-load & blast only) Group VII & XI:Includes 40% payroll loading 76.78 Bridgeman Tradesman: Includes 40% payroll loading 76.78 Powersaw (labour not included) All: one man, over 20" blade	Gravel Truck Articulated (labour included)	20 - 24 tonne: Cat 725, Terex TA25	150.80
Concrete Vibrator (labour not included) 3.65 m - 6.10 m (12' to 21') 4.88 Concrete Mixer (labour not included) 0.17 m³ (6 cu.ft.) 7.40 Crane - Truck Mounted 18 tonnes 107.30 Soft Track Skidder KMC/FMC 2100/2400 (out of date model) Rubber Tired Skidder Clark F/H-67,TJ 360-D (out of date model) Vibrator Compactor Cat 515 plus 2.7t to 3.6t roller 113.60 Tractor and Grid Roller Cat 515 plus grid roller 114.40 Labourer Group I: Includes 40% payroll loading 33.30 Roadman Group VII:Includes 40% payroll loading 33.58 Crib/Culvert Maker, Powderman Group VIII: Includes 40% payroll loading 35.26 Landingman Group VIII: Includes 40% payroll loading 76.78 Rockdriller & Powderman (for-load & blast only) Group VII & XI:Includes 40% payroll loading 76.78 Bridgeman Tradesman: Includes 40% payroll loading 76.78 All: one man, over 20" blade	Lowbed	5 axle unit: tandem tractor and lowbed	98.60
Concrete Mixer (labour not included) Crane - Truck Mounted 18 tonnes 107.30 Soft Track Skidder KMC/FMC 2100/2400 (out of date model) Rubber Tired Skidder Clark F/H-67,TJ 360-D (out of date model) 99.55 Vibrator Compactor Cat 515 plus 2.7t to 3.6t roller 113.60 Tractor and Grid Roller Cat 515 plus grid roller 114.40 Labourer Group I: Includes 40% payroll loading 33.30 Roadman Group VII:Includes 40% payroll loading 33.58 Crib/Culvert Maker, Powderman Group VIII: Includes 40% payroll loading 35.26 Landingman Group VIII: Includes 40% payroll loading 35.71 Rockdriller & Powderman (for-load & blast only) Group VII & XI:Includes 40% payroll loading 76.78 Bridgeman Tradesman: Includes 40% payroll loading 42.34 Powersaw (labour not included) All: one man, over 20" blade	Concrete Mix Truck	6.1 m ³ (8 cu. yd.)	96.20
Crane - Truck Mounted 18 tonnes 107.30 Soft Track Skidder KMC/FMC 2100/2400 (out of date model) 143.60 Rubber Tired Skidder Clark F/H-67,TJ 360-D (out of date model) 99.55 Vibrator Compactor Cat 515 plus 2.7t to 3.6t roller 113.60 Tractor and Grid Roller Cat 515 plus grid roller 114.40 Labourer Group I: Includes 40% payroll loading 33.30 Roadman Group VII:Includes 40% payroll loading 33.58 Crib/Culvert Maker, Powderman Group VIII:Includes 40% payroll loading 35.26 Landingman Group VIII: Includes 40% payroll loading 35.71 Rockdriller & Powderman (for-load & blast only) Group VII & XI:Includes 40% payroll loading 76.78 Bridgeman Tradesman: Includes 40% payroll loading 42.34 Powersaw (labour not included) All: one man, over 20" blade	Concrete Vibrator (labour not included)	3.65 m - 6.10 m (12' to 21')	4.88
Soft Track Skidder KMC/FMC 2100/2400 (out of date model) Rubber Tired Skidder Clark F/H-67,TJ 360-D (out of date model) 99.55 Vibrator Compactor Cat 515 plus 2.7t to 3.6t roller 113.60 Tractor and Grid Roller Cat 515 plus grid roller 114.40 Labourer Group I: Includes 40% payroll loading 33.30 Roadman Group VII:Includes 40% payroll loading 33.58 Crib/Culvert Maker, Powderman Group VIII: Includes 40% payroll loading 35.26 Landingman Group VIII: Includes 40% payroll loading 35.71 Rockdriller & Powderman (for-load & blast only) Group VII & XI:Includes 40% payroll loading 76.78 Bridgeman Tradesman: Includes 40% payroll loading 42.34 Powersaw (labour not included) All: one man, over 20" blade	Concrete Mixer (labour not included)	0.17 m ³ (6 cu.ft.)	7.40
Rubber Tired Skidder Clark F/H-67,TJ 360-D (out of date model) 99.55 Vibrator Compactor Cat 515 plus 2.7t to 3.6t roller 113.60 Tractor and Grid Roller Cat 515 plus grid roller 114.40 Labourer Group I: Includes 40% payroll loading 33.30 Roadman Group VII:Includes 40% payroll loading 33.58 Crib/Culvert Maker, Powderman Group VIII:Includes 40% payroll loading 35.26 Landingman Group VIII: Includes 40% payroll loading 35.71 Rockdriller & Powderman (for-load & blast only) Group VII & XI:Includes 40% payroll loading 76.78 Bridgeman Tradesman: Includes 40% payroll loading 42.34 Powersaw (labour not included) All: one man, over 20" blade 3.50	Crane - Truck Mounted	18 tonnes	107.30
Vibrator Compactor Cat 515 plus 2.7t to 3.6t roller 113.60 Tractor and Grid Roller Cat 515 plus grid roller 114.40 Labourer Group I: Includes 40% payroll loading 33.30 Roadman Group II:Includes 40% payroll loading 33.58 Crib/Culvert Maker, Powderman Group VII:Includes 40% payroll loading 35.26 Landingman Group VIII: Includes 40% payroll loading 35.71 Rockdriller & Powderman (for-load & blast only) Group VII & XI:Includes 40% payroll loading 76.78 Bridgeman Tradesman: Includes 40% payroll loading 42.34 Powersaw (labour not included) All: one man, over 20" blade 3.50	Soft Track Skidder	KMC/FMC 2100/2400 (out of date model)	143.60
Tractor and Grid Roller Cat 515 plus grid roller 114.40 Labourer Group I: Includes 40% payroll loading 33.30 Roadman Group II:Includes 40% payroll loading 33.58 Crib/Culvert Maker, Powderman Group VII:Includes 40% payroll loading 35.26 Landingman Group VIII: Includes 40% payroll loading 35.71 Rockdriller & Powderman (for-load & blast only) Group VII & XI:Includes 40% payroll loading 76.78 Bridgeman Tradesman: Includes 40% payroll loading 42.34 Powersaw (labour not included) All: one man, over 20" blade 3.50	Rubber Tired Skidder	Clark F/H-67,TJ 360-D (out of date model)	99.55
Labourer Group I: Includes 40% payroll loading 33.30 Roadman Group II:Includes 40% payroll loading 33.58 Crib/Culvert Maker, Powderman Group VII:Includes 40% payroll loading 35.26 Landingman Group VIII: Includes 40% payroll loading 35.71 Rockdriller & Powderman (for-load & blast only) Group VII & XI:Includes 40% payroll loading 76.78 Bridgeman Tradesman: Includes 40% payroll loading 42.34 Powersaw (labour not included) All: one man, over 20" blade 3.50	Vibrator Compactor	Cat 515 plus 2.7t to 3.6t roller	113.60
Roadman Group II:Includes 40% payroll loading 33.58 Crib/Culvert Maker, Powderman Group VII:Includes 40% payroll loading 35.26 Landingman Group VIII: Includes 40% payroll loading 35.71 Rockdriller & Powderman (fer-load & blast only) Group VII & XI:Includes 40% payroll loading 76.78 Bridgeman Tradesman: Includes 40% payroll loading 42.34 Powersaw (labour not included) All: one man, over 20" blade 3.50	Tractor and Grid Roller	Cat 515 plus grid roller	114.40
Crib/Culvert Maker, Powderman Group VII:Includes 40% payroll loading 35.26 Landingman Group VIII: Includes 40% payroll loading 35.71 Rockdriller & Powderman (for-load & blast only) Group VII & XI:Includes 40% payroll loading 76.78 Bridgeman Tradesman: Includes 40% payroll loading 42.34 Powersaw (labour not included) All: one man, over 20" blade 3.50	Labourer	Group I: Includes 40% payroll loading	33.30
Landingman Group VIII: Includes 40% payroll loading 35.71 Rockdriller & Powderman (for load & blast only) Group VII & XI:Includes 40% payroll loading 76.78 Bridgeman Tradesman: Includes 40% payroll loading 42.34 Powersaw (labour not included) All: one man, over 20" blade 3.50	Roadman	Group II:Includes 40% payroll loading	33.58
Rockdriller & Powderman (for-load & blast only) Group VII & XI:Includes 40% payroll loading 76.78 Bridgeman Tradesman: Includes 40% payroll loading 42.34 Powersaw (labour not included) All: one man, over 20" blade 3.50	Crib/Culvert Maker, Powderman	Group VII:Includes 40% payroll loading	35.26
Bridgeman Tradesman: Includes 40% payroll loading 42.34 Powersaw (labour not included) All: one man, over 20" blade 3.50	Landingman	Group VIII: Includes 40% payroll loading	35.71
Powersaw (labour not included) All: one man, over 20" blade 3.50	Rockdriller & Powderman (for-load & blast only)	Group VII & XI:Includes 40% payroll loading	76.78
	Bridgeman	Tradesman: Includes 40% payroll loading	42.34
Faller (including powersaw cost) Includes 40% payroll loading 62.99	Powersaw (labour not included)	All: one man, over 20" blade	3.50
	Faller (including powersaw cost)	Includes 40% payroll loading	62.99

Sources:

B.C. Road Builders & Heavy Construction Association, Equipment Rental Rate Guide (rates applicable to three (3) year old machines), and USW agreement rates including payroll loading.

Revenue Branch Appendices

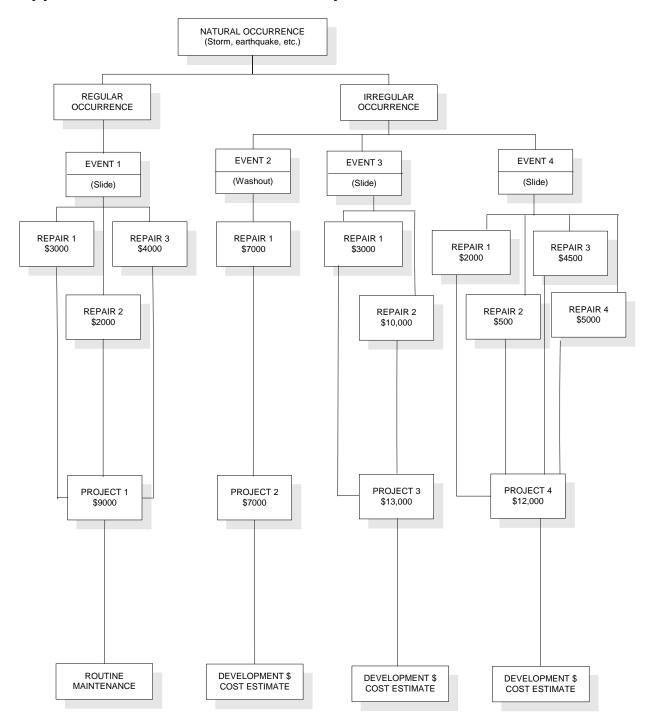
Notes:

1. All equipment rates include labour for operators and swampers unless otherwise noted,

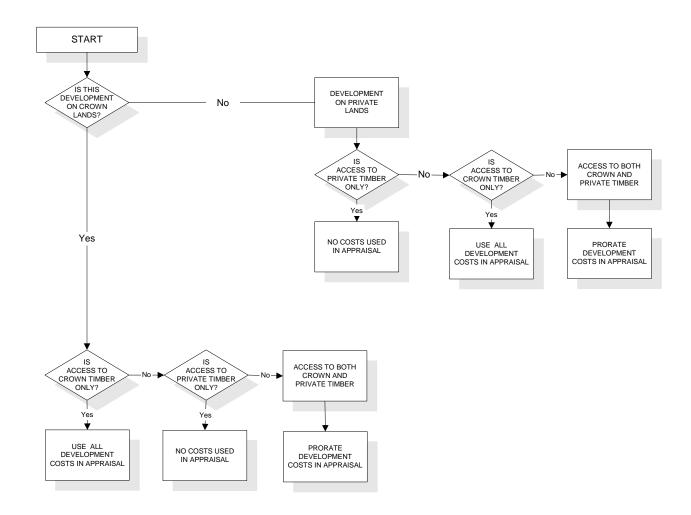
- 2. Labour components include all payroll loading, and
- 3. Lowbedding cost estimates for tracked equipment only may be recognized for non-tabular cost estimates (section 5.3.4).
- 4. The degree of recognition of lowbedding costs varies by the estimated number of hours of each machine usage as follows:
 - a. 1 40 hours: to and from the site (mobilization and demobilization),
 - b. 41 80 hours: to the site (mobilization) only, and
 - c. 81 plus hours: nil.

A-3

Appendix II Reconstruction and Replacement



Appendix III Development Cost Proration



Appendix IV Rock Mass Classification

Surface Hardness	Weathering on Surface							
	W1	W2	W3	W4	W5			
H2	R2	R2	R2, R3	R3, R4	R4, R5			
H3	R3	R3	R3, R4	R4, R5				
H4	R4	R4	R4, R5					
H5	R5	R5						

Hardness Factors:

- H2 Can be scraped and peeled by a pocket knife with difficulty. Shallow indentations (i.e., 1/16 inch to 1/8 inch) made by firm blow of geological pick.
- H3 Cannot be scraped or peeled with a pocket knife. Hand-held specimen can be fractured with single firm blow of hammer end of geological pick.
- H4 Hand-held specimen requires more than one blow with hammer end of geological pick to fracture it.
- H5 Hand-held specimen is very hard and requires many blows of hammer end of geological pick to fracture it.

Weathering Factors:

- W1 The rock shows no loss of strength or any other effect of weathering other than slight staining on a few discontinuities*.
- W2 The intact rock is slightly discoloured but not noticeably lower in strength than the fresh rock. The discontinuities are discoloured and some discolouration extends into the rock.
- W3 The intact rock is discoloured and noticeably weakened. Discontinuities are stained and/or contain filling comprising altered material.
- W4 Discolouration and weakening extends throughout rock mass and rock mass tends to crumble somewhat. Rock can be excavated with geological pick.
- W5 The rock is totally discoloured and decomposed and is entirely changed to a soil but the original structure of the rock is mostly preserved.
- * The term discontinuities refers to natural breaks, shears or faults in the bedrock.

Surface Hardness	Average E	Block Diamet	ter		
	0 to 3"	3" to 6"	6" to 1'	1' to 4'	4'+
R2	RMC1	RMC2	RMC2	RMC2	RMC2
R3	RMC2	RMC2	RMC3	RMC3	RMC3
R4	RMC2	RMC3	RMC4	RMC4	RMC4
R5	RMC3	RMC4	RMC5	RMC5	RMC5

Description of RMC Values:

- RMC1 Rock crumbles under firm blows with the point of a geological pick and can be peeled by a pocket knife (R1). The average block diameter is not important. The rock may be harder (R2) but must have an average block diameter of less than 3 inches. This rock can be excavated by free digging or ripping.
- RMC2 Rock can be scraped and peeled by a pocket knife with difficulty and shallow indentations (i.e., 1/16 inch to 1/8 inch) can be made by a firm blow of a geological pick (R2) and has an average block diameter greater than 3 inches. The rock may be somewhat harder (R3) but must have an average block diameter less than 6 inches or hard (R4) and have an average block diameter less than 3 inches. The rock is usually rippable.
- RMC3 Rock cannot be scraped or peeled with a pocket knife. Hand-held specimen can be fractured with a single firm blow of the hammer end of a geological pick (R3) and has an average block diameter greater than 6 inches. Rock may be harder (R4) but must have an average block diameter of 3 to 6 inches or very hard (R5) and have an average block diameter of less than 3 inches. The rock is usually not rippable.
- RMC4 Hand-held specimen requires more than one blow with hammer end of geological pick to fracture (R4) and has an average block diameter greater than 6 inches. Rock may be very hard (R5) but must have an average block diameter of 3 to 6 inches. The rock must be blasted.
- RMC5 Hand-held specimen is very hard and requires many blows of the hammer end of a geological pick to fracture it (R5) and has an average block diameter greater than 6 inches. The rock must be blasted.

Appendix V Appraisal Map Content

- 1. The appraisal map(s) submitted with the appraisal data submission must be at a scale of 1:5000 or 1:10000. Additional maps at other scales may also be included as required.
- 2. At a minimum, the maps shall provide the following information:
 - a. Cutting permit and block boundaries.
 - b. Delineation of timber to be harvested and timber to be retained within the cutting authority area.
 - c. Delineation of areas by harvest method.
 - d. Delineation of areas where tree crown modification is planned.
 - e. Delineation of areas where destumping for root disease control is required.
 - f. The geographic centre and common junction of the permit for truck haul distance calculations.
 - g. Existing roads.
 - h. Roads to be constructed.
 - i. Location of roads/structures that are the subject of non-tabular estimates.
 - j. Location, size and types of culverts and bridges.
- 3. For appraisal data submission where an extension is requested reference may be made to the original map submitted.
- 4. The appraisal map may be attached to the initial appraisal data submission in electronic format prior to the cutting permit being approved.

Appendix VI Appraisal Log Dumps

Chilliwack Forest District

District: Chilliwack									
Location	ALD	Co-ordinates (Approximately							
	Code	Latit	ude	Longitude					
		Degrees	Minutes	Degrees	Minutes				
Coquitlam, Pacific Custom Log Sort	COPA	49	13	122	51				
Delta, Northwest Hardwoods	DENH	49	05	123	06				
Fort Langley - Whonnock DLS	FORT	49	10	122	35				
Haney, Northview Sort	HANO	49	12	122	37				
Harrison Bay DLS	HABA	49	15	121	57				
Harrison Lake - 20 Mile Bay	HLTM	49	32	121	53				
Harrison Lake - Bear Creek	HLBC	49	31	121	45				
Harrison Lake - Head	HLHE	49	44	122	08				
Harrison Lake - Silver River DLS	HLSR	49	34	121	49				
Harrison Lake - Trio Creek (Westwood Bay)	HLTC	49	39	121	59				
Hatzic, Lougheed Highway	HALO	49	08	122	14				
Indian Arm	INDA	49	27	122	52				
North Vancouver, Second Narrows	NOVA	49	18	123	01				
Pitt Lake - Head	PLHE	49	32	122	35				
Port Coquitlam, Valiant Sort	POCO	49	14	122	44				
Sardis, Cattermole DLS	SACA	49	09	122	02				
Sardis, Probyn DLS	SAPR	49	09	122	03				
Silverhope Creek, Hope	SCHO	49	22	121	27				
Surrey, Interfor - Mackenzie Yard	SIMY	49	12	122	53				

February 1, 2010 **Amendment No. 5 A-9**

Sunshine Coast Forest District

Location	ALD	Co-ordinates (Approximately)				
	Code	Latit	ude	Longitude		
		Degrees	Minutes	Degrees	Minutes	
Agamemnon Channel - Ruby Lake	AGRU	49	45	123	59	
Agamemnon Channel - Sakinaw Lake DLS	AGSA	49	39	124	04	
Agamemnon Channel - Kokomo Lake	AGKO	49	41	124	03	
Agamemnon Channel - Acadia Creek	AGAC	49	42	124	02	
Agamemnon Channel - West Lake	AGWE	49	44	124	03	
Bute Inlet - Amour Point	BUAM	50	32	125	00	
Bute Inlet - Bear Bay	BUBE	50	50	124	57	
Bute Inlet - Clipper Point	BUCL	50	32	124	56	
Bute Inlet - Hare Creek	BUHA	50	30	124	58	
Bute Inlet - Homathko	BUHO	50	54	124	51	
Bute Inlet - Mellersh	BUME	50	46	124	57	
Bute Inlet - Mellersh 2	BUMF	50	45	124	57	
Bute Inlet - Mellersh 3	BUMG	50	45	124	56	
Bute Inlet - Moh Creek	BUMO	50	31	125	02	
Bute Inlet - Orford Bay	BUOR	50	36	124	52	
Bute Inlet - Paradise River	BUPA	50	35	124	57	
Bute Inlet - Purcell Point	BUPU	50	46	124	52	
Bute Inlet - Scott Paper (Homathko River)	BUSC	50	56	124	51	
Bute Inlet - Stuart Island	BUST	50	22	125	06	
Calm Channel - Churchhouse	CACH	50	20	125	04	
Calm Channel - Raza Island	CARA	50	18	125	01	
Cortes Island - Gorge Harbour	COGO	50	06	125	00	
Desolation Sound - Theodosia Inlet	DETH	50	04	124	41	
Homfray Channel - Attwood Bay	HOAB	50	19	124	40	
Homfray Channel - Homfray Creek	НОНО	50	17	124	38	
Jervis Inlet - Dacres Point	JEDP	49	49	123	55	
Jervis Inlet - Deserted Bay	JEDB	50	05	123	45	
Jervis Inlet - Glacial Creek	JEGC	50	00	123	54	
Jervis Inlet - Glacial Creek North	JEGN	50	01	123	52	

District: Sunshine Coast						
Location	ALD	Co-ordinates (Approximately)				
	Code	Latit	ude	Long	itude	
		Degrees	Minutes	Degrees	Minutes	
Jervis Inlet - Granville Bay DLS	JEGR	49	50	123	59	
Jervis Inlet - Hardy Island	JEHA	49	44	124	11	
Jervis Inlet - Hunaechin River DLS	JEHU	50	12	123	58	
Jervis Inlet - Killam Bay	JEKI	49	46	123	55	
Jervis Inlet - Nelson Island, Annis Bay North	JENN	49	46	124	00	
Jervis Inlet - Nelson Island, Vanguard Bay	JEVA	49	45	124	06	
Jervis Inlet - Perketts Creek	JEPE	49	52	123	52	
Jervis Inlet - Potato Creek	JEPO	50	08	123	48	
Jervis Inlet - Queens Reach, Smanit Creek	JEQU	50	10	123	56	
Jervis Inlet - Saltery Bay	JESA	49	46	124	10	
Jervis Inlet - Seshal Creek	JESE	50	01	123	55	
Jervis Inlet - St. Vincent Bay DLS	JEST	49	48	124	05	
Jervis Inlet - Stakawus Creek DLS	JESV	50	04	123	46	
Jervis Inlet - Treat Creek	JETC	49	50	123	52	
Jervis Inlet - Vancouver Bay	JEVB	49	55	123	51	
Malaspina Peninsula - Lund	MPLU	49	58	124	45	
Malaspina Peninsula - Steamboat Bay	MPSB	50	00	124	47	
Malaspina Peninsula East - Malaspina Inlet	MPMI	50	02	124	47	
Malaspina Peninsula East - Okeover Inlet	MPOI	49	59	124	41	
Malaspina Strait - Stillwater Bay - Stillwater DLS	MSSB	49	46	124	18	
Malaspina Strait - Lang Bay	MSLB	49	46	124	21	
Maurelle Island - East-West Bay	MIEW	50	18	125	06	
Maurelle Island - Florence Cove (Hole in the Wall)	MIFC	50	18	125	09	
Maurelle Island – West Side	MIWS	50	15	125	10	
Nelson Island - Fearney Point	NIFP	49	39	124	06	
Nelson Island - Cockburn Bay	NICB	49	41	124	11	

Location	ALD Code	Co-ordinates (Approximately)				
		Latitude		Longitude		
		Degrees	Minutes	Degrees	Minutes	
Powell River - Powell River Mill	PLPR	49	52	124	33	
Princess Royal Reach - Brittain River North	PRBR	49	59	123	59	
Pryce Channel	PRYC	50	19	124	53	
Ramsay Arm - Quatum Bay	RAQU	50	23	124	56	
Ramsay Arm - Ramsay Head	RARH	50	26	124	59	
Ramsay Arm - Head	RAHE	50	27	125	00	
Raza Passage - Francis Bay	RAZA	50	21	125	02	
Read Island - Evans Bay	RIEB	50	13	125	04	
Salmon Inlet - Camp "L" DLS	SICL	49	40	123	32	
Salmon Inlet - Clowhom Falls DLS	SICF	49	42	123	31	
Salmon Inlet - Misery Creek	SIMC	49	40	123	34	
Sechelt - Narrows Inlet - Tzoonie Narrows	SNTN	49	42	123	46	
Sechelt Inlet - Clipper Point (Piper Point) DLS	SICP	49	33	123	47	
Sechelt Inlet - Doriston	SIDO	49	42	123	53	
Sechelt Inlet - Kunechin Point	SIKP	49	39	123	49	
Sechelt Inlet - Nine Mile Point	SINM	49	36	123	46	
Sechelt Inlet - Oyster Bay	SIOB	49	34	123	48	
Sechelt Inlet - Powerlines	SIPO	49	39	123	52	
Sechelt Inlet - Skaiakos Point	SESP	49	36	123	49	
Sechelt Inlet - Snake Bay (Carlson Point)	SISN	49	32	123	47	
Sechelt Pen Skookumchuck Narrows, Earle Creek	SPSN	49	44	123	53	
Texada Island - Anderson Bay	TIAB	49	31	124	08	
Texada Island - Cook Bay	TICB	49	32	124	15	
Texada Island - Mount Bay	TIMB	49	38	124	26	
Thornbrough Channel - Avalon DLS	TCAV	49	30	123	29	
Thornbrough Channel - McNab Creek	TCMC	49	33	123	23	
Thornbrough Channel - Terminal DLS	TCTE	49	27	123	28	
Thornbrough Channel - Twin Creeks DLS	тстс	49	28	123	29	

District: Sunshine Coast									
Location	ALD	Co-ordinates (Approximately)							
	Code	Latit	tude	Longitude					
		Degrees	Minutes	Degrees	Minutes				
Toba Inlet - Higgins Bay	ТОНВ	50	22	124	40				
West Redonda Island - Desolation	WRDE	50	08	124	46				
West Redonda Island - Doctor Bay	WRDB	50	15	124	49				
West Redonda Island - Lewis Channel	WRLC	50	12	124	56				
West Redonda Island - Redonda Bay	WRRB	50	15	124	57				
West Redonda Island - Talbot Cove	WRTC	50	10	124	52				
West Redonda Island - Teakerne Arm	WRTA	50	11	124	49				

Squamish Forest District

District: Squamish Coast						
Location	Location ALD Co-ordi			-ordinates (Approximately)		
	Code	Latitude		Longitude		
		Degrees	Minutes	Degrees	Minutes	
Squamish DLS	SQUA	49	40	123	10	

Haida Gwaii Forest District

District: Haida Gwaii					
Location	ALD	Со-о	ately)		
	Code	Latit	tude	Long	itude
		Degrees	Minutes	Degrees	Minutes
Cumshewa Inlet - Beatty Anchorage, Louise Island DLS	CUBE	53	02	131	54
Masset Inlet - Collison Point Dump	MICP	53	47	132	13
Masset Inlet - Dinan Bay DLS	MIDB	53	41	132	36
Masset Inlet - Ferguson Bay DLS	MIFB	53	40	132	16
Masset Inlet – McClinton Bay DLS	MIMB	53	38	132	35
Masset Inlet – Port Clements, Abfam Mill	MIAM	53	41	132	10
Masset Inlet - Port Clements, O'Brien DLS	MIOB	53	42	132	09
Naden Harbour - Colnett Point DLS	NHCP	53	58	132	40
Naden Harbour - Davidson DLS	NHDA	53	59	132	34
Rennell Sound - Clonard Bay Dump	RSCB	53	20	132	30
Rennell Sound - Rennell Sound DLS	RSRS	53	21	132	28
Rennell Sound - Tartu Inlet DLS	RSTI	53	29	132	40
Sewell Inlet - Sewell Inlet DLS	SISI	52	53	131	58
Skidegate inlet - Alliford Bay DLS	SIAB	53	12	131	59
Skidegate Inlet - Long Inlet, Lagins Creek DLS	SILI	53	13	132	18
Skidegate Inlet - Queen Charlotte City, Skidegate DLS	SIQC	53	14	132	09
Skidegate Inlet - South Bay DLS (South of Sandilands Island)	SISB	53	09	132	05
Van Inlet - (South of Rennell Sound)	VIRS	53	16	132	30

North Coast Forest District

District: North Coast						
Location	ALD	Co-ordinates (Approximately)				
	Code	Latit	tude	Long	itude	
		Degrees	Minutes	Degrees	Minutes	
Alan Reach - Collins Bay DLS	ARCO	53	33	128	44	
Alan Reach - Ochwe Bay, Paril Creek Log Dump	ALOC	53	29	128	46	
Alan Reach - Proposed BCTS	ALTS	53	25	128	34	
Alice Arm - Kitsault	ALKI	55	28	129	27	
Alice Arm - Proposed BCTS	AATS	55	28	129	29	
Banks Island - Banks Island DLS, Donaldson Lake	BADO	53	28	130	02	
Banks Island - Patterson Inlet	BAPA	53	26	129	46	
Devastation Channel - Heysham Creek - BCTS	DVHE	53	35	128	48	
Devastation Channel - Verney Pass Log Dump	DVVE	53	32	128	51	
Devastation Channel - Weewanie Creek	DVWE	53	41	128	47	
Douglas Channel - Kitkiata - BCTS	DOKI	53	38	129	15	
Douglas Channel - Little Tillhorn DLS	DOTI	53	33	129	10	
Ecxstall River - Cuthbert Creek DLS	ETCC	54	05	129	51	
Grenville Channel - Farrant Island Log Dump	GRFA	53	19	129	23	
Grenville Channel - Baker Inlet	GRBA	53	48	129	53	
Kaien Island - Kaien Island DLS	KAIS	54	18	130	15	
Kennedy Island - Kennedy Island DLS	KEIS	54	03	130	09	
Kumealon Inlet - Kumealon DLS	KUIN	53	52	129	59	
Nass Bay - Mill Bay	NBMB	55	00	129	52	
Nass Bay - Welda Creek	NBWC	54	56	129	52	
Pearse Island - Dogfish Bite	PIDB	55	01	130	11	
Pitt Island - Captain's Cove	PICC	53	48	130	11	
Pitt Island (South) - Payne Channel Log Dump	PIPC	53	19	129	28	
Porcher Island - Hunts Island - BCTS	POHI	54	03	130	33	
Porcher Island - Oona River	POOR	53	56	130	15	
Porcher Island - Porcher Inlet (North) - BCTS	POPN	53	59	130	25	
Porcher Island - Porcher Inlet (South) - BCTS	POPS	53	58	130	24	

February 1, 2010 **Amendment No. 5 A-15**

District: North Coast					
Location	ALD	Co-o	rdinates (Approxima	ately)
	Code	Latit	tude	Long	itude
		Degrees	Minutes	Degrees	Minutes
Port Edward - Bawey Wood Products	PEBW	54	14	130	17
Port Edward - Galloway Rapids	PEGR	54	14	130	16
Port Simpson - Stumaun Bay DLS	PSSB	54	33	130	23
Portland Canal - Donahue Creek (BCTS)	PCDC	55	28	130	02
Portland Canal - Swamp Point	PCSP	55	23	130	01
Portland Inlet - BCTS - Sommerville Island	PISI	54	46	130	13
Portland Inlet - Nasoga Gulf, Chambers Creek	PING	54	53	130	03
Prince Rupert - Sabre Marine	PRSM	54	19	130	16
Princess Royal Channel - Fraser Reach #2	PRCF	53	15	128	51
Princess Royal Channel -Fraser Reach #1	PRFR	53	16	128	53
Princess Royal Island - Chapple Inlet DLS	PRCI	52	57	129	80
Princess Royal Island - Head of Surf Inlet Log Dump	PRHS	53	01	128	54
Princess Royal Island - Surf Inlet	PRSI	53	01	128	54
Princess Royal Island - Surf Inlet Log Dump	PRSD	53	01	128	54
Princess Royal Island - Surf Inlet, Cedar Creek Log Dump	PRCC	53	01	128	56
Princess Royal Island - Triven Point - BCTS	PRTP	53	18	129	01
Quatoon Inlet	QUIN	54	27	130	05
Ridley Island	RIIS	54	13	130	19
Ridley Island - Ridley Island DLS	RIRI	54	14	130	18
Scotia River - Scotia River DLS	SRSR	54	10	129	38
Skeena River - Alder Creek DLS	SRAC	54	14	129	25
Sommerville Island - BCTS - Steamer Passage (east)	SISP	54	42	130	15
Sommerville Island - BCTS - Steamer Passage (west)	SISQ	54	42	130	18
Steamer Passage - Crow Lagoon	SPCL	54	42	130	13
Triumph Bay - Trip Creek Log Dump	TBTC	53	28	128	42
Triumph Bay - Triumph Bay DLS	TBTB	53	26	128	41

District: North Coast									
Location	ALD	Co-o	Co-ordinates (Approximately						
	Code	Latit	ude	Long	itude				
		Degrees	Minutes	Degrees	Minutes				
Ursula Channel - Bishop Bay Log Dump	UCBB	53	26	128	53				
Ursula Channel - East Gribble Island Log Dump	UCGI	53	21	128	55				
Ursula Channel - Goat Harbour	UCGH	53	21	128	50				
Ursula Channel - Proposed BCTS	UCTS	53	29	128	57				
Ursula Channel - Riordan Creek Log Dump	UCRC	53	26	128	57				
Verney Passage - Cheenis Creek	VPCC	53	33	129	01				
Whale Channel - Cornwall Inlet, Drake Inlet Log Dump	WCDI	53	80	128	58				
Work Channel - Bill Lake	WCBL	54	23	130	05				
Work Channel - Marion Creek	WCMC	54	21	130	03				
Work Channel - Union Inlet	WCUI	54	33	130	24				

Campbell River Forest District

Location	ALD	Co-ordinates (Approximately)				
	Code	Latit	tude	Long	jitude	
		Degrees	Minutes	Degrees	Minutes	
Bligh Island	BLIS	49	41	126	32	
Brooks Bay - Cordero Channel	BRCO	50	27	125	25	
Brougham - Nodales Channel	BRNO	50	23	125	22	
Bute Inlet – East of Estero Basin (Egerton)	BUES	50	30	125	06	
Call Inlet - Head of Call Inlet (south side)	CAHS	50	37	125	56	
Call Inlet - Head of Call Inlet (north side)	CAHN	50	38	125	58	
Call Inlet (North) - Call Inlet	CACN	50	36	126	05	
Call Inlet (South) - Call Inlet	CACS	50	35	126	06	
Chancellor Channel - Darcy Point South	CHDA	50	25	125	41	
Comox	COMO	49	39	124	55	
Cordero Channel - Picton Point	COPI	50	27	125	23	
Cordero Channel - Cordero 1	COCO	50	26	125	33	
Cordero Channel - Cordero 2	COCP	50	26	125	32	
Cordero Channel - Tallac Bay	COTA	50	26	125	28	
Courtenay	COUR	49	40	124	58	
Discovery Passage - Elk Bay	DIEB	50	16	125	26	
Discovery Passage - Menzies Bay	DIMB	50	07	125	23	
Discovery Passage - West Sonora Island	DIWS	50	18	125	24	
East Thurlow Isalnd - Bickley Bay	ETBB	50	26	125	24	
East Thurlow Island - Crawford Anchorage, Erasmus Island	ETCA	50	26	125	28	
East Thurlow Island - Edith Point	ETEP	50	22	125	32	
East Thurlow Island - Hemming Bay	ETHB	50	23	125	22	
East Thurlow Island - Mayne Passage	ETMP	50	23	125	31	
East Thurlow Island - Turn Harbour	ETTH	50	21	125	28	
Esperanza Inlet - Port Eliza	ESPE	49	52	127	00	
Esperanze Inlet - Port Eliza, Weasel Creek	ESWC	49	56	127	02	
Espinosa Inlet - Mid Espinosa Inlet	ESME	49	55	126	56	
Espinosa Inlet - South Espinoza	ESSE	49	52	126	56	
Frederick Arm	FRED	50	30	125	15	
Frederick Arm - Egerton Creek South	FAEC	50	27	125	15	
Frederick Arm - Owen Point	FAOP	50	27	125	17	

District: Campbell River									
Location	ALD	Со-о	rdinates (dinates (Approximately)					
	Code	Latit	tude	Long	itude				
		Degrees	Minutes	Degrees	Minutes				
Hardwicke Island – South East at Chancellor Channel	HACC	50	25	125	45				
Johnstone Strait - Bear Bay	JSBB	50	21	125	39				
Johnstone Strait - Eve River	JSER	50	28	126	17				
Johnstone Strait - Hardwicke Island (South)	JSHS	50	25	125	45				
Johnstone Strait - Hardwicke Island South West	JSHI	50	25	125	55				
Johnstone Strait - Havannah Channel, South of East Cracroft Island	JSHA	50	32	126	13				
Johnstone Strait - Kelsey Bay	JSKB	50	23	125	57				
Johnstone Strait - Naka Creek	JSNC	50	28	126	25				
Johnstone Strait - Port Neville Head	JSPH	50	32	125	58				
Johnstone Strait - Port Neville South	JSPS	50	30	126	03				
Johnstone Strait - Port Neville West	JSPW	50	31	126	04				
Johnstone Strait - South East Bay	JSSE	50	28	126	12				
Johnstone Strait - Tuna Point, Sunderland Channel	JSTP	50	28	125	58				
Kyuquot Channel – Cachalot Inlet	KYCA	50	00	127	10				
Kyuquot Sound - Amai Inlet	KYAM	50	01	127	10				
Kyuquot Sound - Chamiss Bay	KYCH	50	04	127	17				
Kyuquot Sound - Eelstow Passage	KYEE	50	06	127	10				
Kyuquot Sound - Hohoae Island	KYHO	50	02	127	14				
Kyuquot Sound - Kashutl River	KYKA	50	11	127	18				
Kyuquot Sound - Kauwinch River, Kashutl Inlet	KYKR	50	08	127	16				
Kyuquot Sound - Tahsish Inlet	KYTA	50	05	127	07				
Kyuquot Sound - Union Island East	KYUE	50	01	127	14				
Kyuquot Sound - Union Island West	KYUW	50	01	127	19				
Loughborough Inlet - Cooper Reach East	LICR	50	41	125	26				
Loughborough Inlet - Beaver	LIBE	50	30	125	36				
Loughborough Inlet - Beaver West	LIBW	50	29	125	37				
Loughborough Inlet - Heydon Bay	LIHB	50	35	125	33				
Loughborough Inlet - Poison Creek	LIPC	50	37	125	31				
Loughborough Inlet - Poison (North)	LIPN	50	39	125	31				

Location	ALD	Co.o				
		Co-ordinates (Approximately)				
	Code	Latit	tude	Long	itude	
		Degrees	Minutes	Degrees	Minutes	
oughborough Inlet - Poison (South)	LIPS	50	36	125	32	
oughborough Inlet - Satham	LIBE	50	31	125	32	
oughborough Inlet (Head) - Stafford La	ike LIBW	50	43	125	28	
oughborough Inlet - Styles	LIST	50	27	125	37	
oughborough Inlet SW	LISW	50	28	125	34	
Muchalat Inlet - Gold River DLS	MUGR	49	41	126	07	
Muchalat Inlet - Houston River	MUHR	49	38	126	18	
/luchalat Inlet - Jacklah River	MUJR	49	39	126	09	
/luchalat Inlet - Kleeptee Creek, North o Gore Island	of MUKC	49	39	126	22	
/luchalat Inlet - McCurdy Creek	MUMC	49	40	126	11	
Muchalat Inlet - Silverado Creek	MUSC	49	37	126	21	
/luchalat Inlet (Head) - Matchlee Bay ea	ast MUME	49	39	126	05	
/luchalat Inlet (Head) - Matchlee Bay we	es MUMW	49	38	126	05	
Muchalat Inlet (Head) - Matchlee Bay, Burman River	MUMB	49	37	126	03	
lodales Channel - Extension	NOEX	50	25	125	18	
lodales Channel - Wyssen	NOWY	50	24	125	18	
lootka Island - Blowhole Bay	NIBB	49	49	126	40	
lootka Island - Brodick Creek, Esperan nlet	nza NIBC	49	51	126	53	
lootka Island - Kendrick Inlet DLS	NIKI	49	43	126	39	
lootka Island - Kendrick Inlet, Plumper Harbour	NIPH	49	41	126	38	
lootka Sound - Bligh Island, South of Conception Point	NSBI	49	39	126	29	
lorth Kanish	NOKA	50	15	125	19	
Phillips Arm - Fanny Bay	PAFB	50	31	125	23	
Phillips Arm - Phillips Arm South	PAPA	50	30	125	21	
Portland - Nodales Channel	PONC	50	26	125	18	
Quadra Island - Chonat Bay	QICB	50	18	125	17	
Quadra Island - Gowland Harbour	QIGH	50	05	125	15	
Quadra Island - Kanish Bay	QIKB	50	14	125	21	

District: Campbell River										
Location	ALD	Со-о	rdinates (Approxima	ately)					
	Code	Latit	tude	Long	itude					
		Degrees	Minutes	Degrees	Minutes					
Quadra Island - Plumper Bay	QIPB	50	09	125	20					
Royston	ROYS	49	39	124	57					
Sonora Island - Barnes Bay	SIBA	50	19	125	15					
Sonora Island - Horn Bay, North of Sonora Island	SIHB	50	25	125	12					
Sonora Island - Innes	SIIN	50	23	125	10					
Sonora Island - Nutcracker Bay	SINB	50	19	125	18					
Sunderland Channel - Bessborough Bay	SCBB	50	29	125	46					
Sunderland Channel - Forward Harbour, East of Hardwicke Island	SCFH	50	28	125	44					
Sunderland Channel - Jackson Bay, Topaze Harbour	SCJB	50	31	125	45					
Sunderland Channel - McLeod Bay	SCMB	50	28	125	57					
Sunderland Channel - Shaw	SCSH	50	28	125	54					
Sunderland Channel - Topaze Harbour, Jackson Bay	SCTH	50	31	125	49					
Tahsis Inlet - Tsowwin River	TITR	49	46	126	38					
Tahsis Inlet - West Tahsis	TIWT	49	52	126	40					
Tahsish Inlet - Artlish River DLS	TIAR	50	06	127	05					
Thurston - Sonora Island	THUR	50	22	125	18					
Tlupana Inlet - Head Bay	TLHB	49	47	126	29					
Tlupana Inlet - Deserted Lake	TLDL	49	46	126	28					
Tlupana Inlet - Nesook Bay	TLNB	49	45	126	25					
Union Bay - Union Bay DLS	UBUB	49	35	124	53					
Wellbore Channel - Darcy Point, East of Hardwicke Island	WCDP	50	25	125	43					
West Thurlow North	WTNO	50	26	125	33					
West Thurlow Island - Butterfly Bay	WTBB	50	24	125	33					
West Thurlow Island - Knox Bay DLS	WTKB	50	23	125	37					
Zeballos Inlet - Little Zeballos	ZILZ	49	57	126	49					
Zeballos Inlet - South (Ciriaco)	ZISC	49	55	126	48					
Zeballos Inlet - Zeballos	ZIZE	49	59	126	51					

South Island Forest District

Location	ALD	Co-ordinates (Approximately)				
	Code	Lati	tude	Long	itude	
		Degrees	Minutes	Degrees	Minutes	
Alberni Inlet - China Creek	ALCH	49	9	124	47	
Alberni Inlet – Coleman Creek	ALCO	49	00	124	52	
Alberni Inlet - Shoemaker Bay	MISB	49	13	124	50	
Alberni Inlet - Spencer Creek DLS	ALSP	48	58	124	56	
Barkley Sound - Cataract Lake DLS	BACA	48	58	125	16	
Barkley Sound - Sarita DLS	BASA	48	54	125	00	
Barkley Sound - Skull Lake DLS	BASK	49	02	125	09	
Barkley Sound - Toquart Bay DLS	BATO	49	01	125	21	
Barkley Sound - Tzartus Island	BATZ	48	56	125	04	
Chemainus	CHEM	48	55	123	43	
Coastland	COAS	49	10	123	56	
Cypre River DLS, Hecate Bay	CYPR	49	14	125	56	
Duke Point	DUKE	49	09	123	53	
Effingham Inlet	EFIN	49	05	125	12	
Flores Island - Steamer Cove	FLSC	49	22	126	11	
Galiano Island	GALI	48	53	123	20	
Great Central Lake - Dorothy	GCDO	49	21	125	23	
Great Central Lake - Lakeside	GCLA	49	21	125	13	
Great Central Lake - McBride	GCMC	49	23	125	25	
Great Central Lake - Mercs	GCME	49	21	125	18	
Great Central Lake - View	GCVI	49	21	125	15	
Herbert Inlet - Beddingfield Bay DLS	HEBE	49	21	125	59	
Jordan River	JORD	48	25	124	02	
Ladysmith DLS	LADY	48	59	123	48	
Ladysmith Head	LADH	49	01	123	51	
Mayne Island - Horton Bay	MIHB	48	49	123	15	
Mud Bay, Fanny Bay DLS	MUDB	49	27	124	47	
Mooyah	MOOY	49	37	126	27	
Nootka Sound - Zuciarte Channel, Mooyah Bay	NSZC	49	38	126	27	
Northwest Bay, Parksville	NBPA	49	17	124	12	

District: South Island										
Location	ALD	Со-о	ately)							
	Code	Latit	tude	Long	itude					
		Degrees	Minutes	Degrees	Minutes					
Otter Point Log Sort	OPLS	48	22	123	51					
Saltspring Island, Burgoyne Bay	SIBU	48	47	123	31					
Shoal Island DLS	SHOA	48	52	123	38					
Stewardson Inlet	STEW	49	25	126	19					
Stewardson Inlet (Mouth)	STEM	49	27	126	17					
Strait of Georgia - Valdes Island	SGVI	49	03	123	39					
Tofino Inlet - Rankin Cove	TIRC	49	10	125	42					
Uchuklesit Inlet - Silverside DLS	UISI	49	00	125	02					
Uchuklesit Inlet - Snug Cove	UISC	49	00	125	01					
Ucluelet (East)	UCLU	48	58	125	34					
Vargas Island	VARG	49	12	125	58					

North Island - Central Coast Forest District

Location	ALD	Co-ordinates (Approximately)					
	Code	Latit	-		itude		
		Degrees	Minutes	Degrees	Minutes		
Actaeon Sound	ACSD	50	59	127	02		
Beaver Cove	BEAV	50	32	126	51		
Bella Coola	BECO	52	23	126	45		
Bonwick Island, Grebe Cove	BOGR	50	42	126	37		
Boswell Inlet DLS	BOIN	51	22	127	27		
Boughey	BOUG	50	31	126	10		
Briggs Inlet	BRIN	52	20	128	01		
Burke Channel, Doc Creek	BUDO	51	57	127	40		
Burke Channel, Twin Creeks DLS	BUTW	52	15	127	16		
Chief Nollis Bay	CHNO	51	11	127	06		
Clayton Falls DLS	CLFA	52	22	126	49		
Cleagh Creek DLS	CLCR	50	28	127	45		
Cousins Inlet	COUS	52	17	127	47		
Creasy Bay	CREA	50	57	127	04		
Cutter Cove	CUTT	50	37	126	15		
Dawsons Landing	DALA	51	34	127	35		
Dean Channel, Parker Creek	DEPA	52	15	127	43		
Denny Island, Kliktsoatli Harbour	DEKL	52	08	128	04		
Disco Bluff - South Bentinck Arm	DISB	52	07	126	45		
Don Peninsula - Tom Bay	DOTB	52	23	128	15		
Draney Inlet	DRIN	51	26	127	25		
Drury Inlet	DRUR	50	55	127	05		
Drury Inlet - Caviar Cove DLS	DRCA	50	53	127	02		
Fish Egg Inlet DLS	FISH	51	35	127	46		
Forward	FORW	50	29	125	43		
Frederick Bay DLS	FRBA	51	02	127	14		
Frederick Sound - Snowdrift Mt. DLS	FSSM	51	04	126	44		
Frenchman Creek - Dean Channel	FRDC	52	20	127	32		
Gilford Island - Duck Cove	GIDU	50	39	126	31		
Gilford Island - Shoal Harbour	GISH	50	44	126	29		
Gilford Island - Scott Cove DLS	GISC	50	46	126	28		
Harbledown Island, DLS	HARB	50	35	126	34		

District: North Island - Central Coast										
Location	ALD	Со-о	rdinates (Approxima	itely)					
	Code	Latit	tude	Long	itude					
		Degrees	Minutes	Degrees	Minutes					
Hardy Inlet	HARD	51	41	127	32					
Hardy Inlet - MacNair DLS	HAMA	51	42	127	33					
Holberg	HOLB	50	38	128	59					
Holberg Inlet - Hushamu Creek	HOHU	50	36	127	42					
Holberg Inlet - Michelsen Point	HOMI	50	35	127	41					
Hopetown Passage	HOPE	50	55	126	50					
Jennis Bay DLS	JENB	50	54	127	01					
Jenny Inlet DLS - King Island	JNKI	52	14	127	35					
Kimsquit DLS	KIMS	52	52	127	05					
Kingcome Inlet DLS	KIDL	50	56	126	11					
Kingcome Inlet - Anchorage Cove	KIAC	50	54	126	12					
Knight Inlet – Head	KIHD	51	04	125	35					
Knight Inlet, Blind Creek	KIBC	50	41	125	42					
Knight Inlet, Escape Point	KIEP	50	52	125	41					
Knight Inlet, Glendale Cove	KIGC	50	40	125	44					
Knight Inlet, Hoeya Sound	KIHS	50	42	125	58					
Knight Inlet, Lull Bay	KILB	50	42	126	01					
Knight Inlet, Matsui Creek	KIMC	50	42	125	49					
Knight Inlet, Prominent Point	KIPP	50	40	126	01					
Knight Inlet, Protection Point	KIPR	50	39	126	10					
Knight Inlet, Sallie Creek	KISC	50	43	125	43					
Knight Inlet, Tsakonu Cove	KITC	50	30	126	10					
Kokish	KOKI	50	32	126	51					
Koprino Harbour	KOPR	50	30	127	52					
Kwatna Bay DLS	KWAT	52	06	127	23					
Kwatna Inlet, Quatlena	KWQU	52	02	127	35					
MacKenzie Sound DLS	MKSD	50	56	126	39					
Mahatta River	MAHA	50	27	127	47					
Malcolm Island, Mitchell Bay	MALC	50	38	126	51					
Mathieson Channel, Tom Bay	MATB	52	23	128	16					
Mereworth Sound DLS	MESD	51	12	127	21					
Moses Inlet	MOIN	51	52	127	21					

District: North Island - Central Coast										
Location	ALD	Со-о	rdinates (Approxima	ately)					
	Code	Latit	tude	Long	itude					
		Degrees	Minutes	Degrees	Minutes					
Neroutsos Inlet - Thurburn Bay	NETB	50	23	127	28					
North Broughton Island, Tracey Harbour	NBTH	50	51	126	52					
Nimpkish DLS	NIMP	50	32	126	52					
Ocean Falls, Link Lake DLS	OFLL	52	21	127	43					
Owikeno Lake, Macmell, Neechanz DLS	OLMN	51	40	126	41					
Owikeno Lake, Sheemahant DLS	OLSH	51	44	126	38					
Pack Lake	PACK	51	10	127	28					
Pooley Island - James Bay	PIJB	52	42	128	13					
Quatsino DLS	QUAT	50	27	127	31					
Quatsino Sound - Ingersoll	QUSI	50	29	127	41					
Port Hardy - Shushartie DLS	PHSH	50	42	127	28					
Port McNeill	PTMN	50	35	127	05					
Port McNeill - WFP DLS	PMWF	50	35	127	06					
Rivers Inlet - Kilbella Bay	RIKB	51	42	127	20					
Rivers Inlet - Owikeno First Nations DLS	RIOW	51	41	127	15					
Rivers Inlet - Ripon Island	RIRP	51	29	127	38					
Roderick Island - Griffen Passage, DLS	ROGP	52	45	128	21					
Sargeaunt Pass	SARG	50	41	126	11					
Seaforth Channel	SEAF	52	14	128	19					
Seymour Inlet - East Head	SEEH	51	11	126	39					
Seymour Inlet, Warner Bay	SEWB	51	02	127	06					
Seymour Inlet, Wigwam Bay	SEWI	51	08	126	43					
Seymour Inlet - Woods Lagoon	SEWO	51	00	127	18					
Shearwater DLS	SHEA	52	08	128	05					
Simoon Sound	SISO	50	51	126	32					
Smith Inlet, Walkum Bay	SIWB	51	21	127	07					
South Bentinck Arm, Bentinck Narrows	SBBN	51	59	126	40					
South Bentinck Arm, Larso Bay	SBLB	52	10	126	51					
South Bentinck Arm, Noeick River	SBNR	52	03	126	41					
South Bentinck Arm, Taleomy	SBTA	52	00	126	40					
South Bentinck Arm - West Side	SBWS	52	06	126	47					
Strachan Bay	STRA	51	10	127	28					

District: North Island - Central Coast											
Location	ALD	Co-ordinates (Approximately)									
	Code	Latit	ude	Long	itude						
		Degrees	Minutes	Degrees	Minutes						
Thompson Sound DLS	THSD	50	48	126	01						
Tribune Channel, London Point	TCLP	50	46	126	06						
Wakeman Sound	WAKE	50	59	126	29						
Walbran Island, Taylor Bay	WITB	51	30	127	36						
Wallace Bay - Cousins Inlet	WBCI	52	17	127	45						
Watson Island - Turnbull Cove	WITC	50	57	126	50						
West Cracroft Island - Port Harvey	WCPH	50	34	126	16						
West Cracroft Island - Potts North	WCPN	50	34	126	27						
West Cracroft Island - Potts South	WCPS	50	33	126	28						
Yeo Cove, Yeo Island	YCYI	52	18	128	10						

Appendix VII Definition of 'Bankheight' Tabular Road Categories

OMLB: Other Material – Local Ballast

Other material and rock/hardpan that does not require drilling and blasting - ballast/surface with local material (i.e., no truck haul) - includes patch ballasting and surfacing with endhaul material.

OMPR Other Material – Pit Run Ballast

Other material that does not require drilling and blasting and surfacing is pit run material (i.e., not drilled and blasted) or stored end haul material,

requiring truck haul.

OMRB Other Material – Rock Ballast

Other material that does not require drilling and blasting and surfacing is

quarried (i.e., drilled and blasted) rock.

TOE Low rock face height. Rock (including hardpan) that must be drilled

and blasted and results in up to 1.50 metre inside rock face. Includes

ditchlines or boulders less than 1.50 metres in height that require drilling and

blasting.

MRK Medium rock face height. Rock (including hardpan) that must be drilled

and blasted and results in a 1.51 to 3.00 metre inside rock fact. Includes boulders between 1.51 and 3.00 metres in height that require drilling and

blasting.

HRK High rock face height. Rock (including hardpan) that must be drilled and

blasted and results in a 3.01 to 4.50 metre inside rock face. Includes boulders between 3.01 and 4.50 metres in height that require drilling and blasting.

XRK Rock (including hardpan) that must be drilled and blasted and results in a 4.51

to 6.00 metre inside rock face. Includes boulders between 4.51 and 6.00

metres in height that require drilling and blasting.

XXRK Rock (including hardpan) that must be drilled and blasted and results in a 6.01

to 7.50 metre inside rock face. Includes boulders between 6.01 and 7.50

metres in height that require drilling and blasting.

Appendix VIII Non-Tabular Cost Estimates

VIII.1 Non-Tabular Cost Estimates

- 1. The cost information contained in this appendix are to be used in conjunction with the Detailed Engineering Estimates for Coast Stumpage Appraisal February 1, 2001 and as amended to September 1, 2002.
- 2. A non-tabular cost estimate must be calculated on the basis that the construction project will be completed using commonly used logging road construction practices and that the roads will have single lane width roads, turnouts and landings.
- 3. Weighted averages for each variable (e.g., uphill side slope, rock, etc.) are applied to each road section. Averages are obtained by weighting the cross-section measurements taken at representative points along the road by the applicable road section length.

VIII.2 Subgrade Construction

- 1. The estimated cost per kilometre for subgrade construction is provided for each combination of construction category and uphill side-slope for two rock mass classification categories, 'RMC 5 Only' and 'Other RMCs'.
- 2. Construction category (CC) is determined on the basis of the percent rock in relation to the total volume of all materials.
- 3. The percent rock is determined as follows:

$$% \operatorname{rock} = \frac{h^2}{H^2} * 100\%$$

Where:

h = the vertical cut height of all rock measured from the bottom of the ditch

H = the total vertical cut height of all materials including organic layers, glacial till and hardpan measured from the bottom of the ditch

A-29

- 4. Construction category may show a range of variation (± one CC) within any section length, and is recorded to the nearest integer. Hardpan is CC1, whether drilled and blasted or not. Rippable rock and boulders may occur in CC2 to CC6.
- 5. The following table defines the construction categories.

Table Appendix VIII-1: Construction Categories

Construction	_				_	
Category (CC)	1	2	3	4	5	6
% rock	0	1-12	13-37	38-62	63-87	88+

- 6. Rock mass classification (RMC) is based on the physical characteristics of rock encountered in forest road development and is the subject of a report commissioned by the Forest Engineering Research Institute of Canada in 1978 and prepared by Piteau & Associates/Geotechnical Consultants.
- 7. Rock can be classified into five types referred to as rock mass classification (RMC) values and identified as RMC 1, 2, 3, 4, and 5.
- 8. The steps taken to determine RMC values and apply these to road development cost estimates are:
 - a. examine and record surface hardness, weathering, and block diameter in the field,
 - b. determine subsurface hardness from the table in Appendix IV with this title,
 - c. determine RMC value from the table Appendix IV with this title, and
 - d. apply selected RMC values to applicable tables and formulas for road cost estimates.
- The text and tables in Appendix IV have been derived from the report prepared by Piteau & Associates. These tables are used to determine the RMC-based factors required for road cost estimates.
- 10. In all circumstances where a complete interpretation of the rock mass classification system is required, the Piteau & Associates report is to be consulted directly.
- 11. Subgrade cost estimates are determined as follows:
 - a. all section lengths must be 0.3 km or longer, with the exception of short spurs and those sections which do not qualify under Subsection 3.b. Lengths are recorded to the nearest 0.001 km,
 - b. In general each section should consist of a length of road wherein:
 - i. variations in slope percentage measurement are within \pm 15 percent of the average slope measured in the section. The uphill slope percent is measured at right angles to the road centreline, parallel to the ground of the uphill slope and recorded to the nearest percent (no rounding permitted). Where the road is located on a bench, the slope of the bench is used,

ii. construction categories vary by no more than ± 1 construction category about the average construction category in the section,

- iii. one rock mass class predominates,
- iv. all stabilizing material is trucked or no stabilizing material is trucked,
- v. stabilizing material is either all gravel or all rock.
- c. All sections with 60 percent or more (by length) of RMC 5 are designated as 'hard'.
- d. If the total length of all 'hard' sections is greater than 90 percent of the total length of sections containing rock (i.e., CC 2-6), then the cost table for RMC 5 Only is applied to all roads in the appraisal.
- e. If the roads do not qualify under 'c.' and 'd.' above, then the subgrade construction cost estimate table for other RMCs is applied to all roads in the appraisal.
- 12. The subgrade construction cost estimate includes the cost of clearing and grubbing, stripping, stump removal, incidental log decking, ditch construction, landing and turnout construction, and single log abutment culverts with spans less than 3.5 m. All pipe culverts 0.3 m diameter to 1.8 m diameter are estimated using Table 5-4.

Table Appendix VIII-2: Subgrade Construction Cost Estimates Expressed in Thousands of Dollars per Kilometre

a) RMC 5 ONLY										
Uphill Side	Construction Category									
Slope %	concentration outagery									
Glope 70	CC1	CC2	CC3	CC4	CC5	CC6				
0-4	27.3	36.2	59.9	85.8	108.1	123.4				
5-14	28.3	37.9	63.1	90.3	113.6	129.5				
15-24	29.6	40.0	67.0	95.7	120.1	136.8				
25-34	30.7	42.0	70.7	100.8	126.3	143.7				
35-44	31.7	43.8	74.2	105.7	132.2	150.3				
45-54	32.6	45.5	77.5	110.3	137.9	156.3				
55-64	33.4	47.2	80.8	114.8	143.3	162.6				
65-74	34.2	48.8	83.9	119.1	148.5	168.4				
75-84	35.0	50.3	86.8	123.3	153.6	174.1				
85-94	35.6	51.8	89.7	127.3	158.4	179.5				
95-104	36.3	53.2	92.5	131.1	163.2	184.9				
105-114	36.8	54.6	95.2	134.9	167.8	190.0				
115-124	37.4	55.9	97.8	138.5	172.2	195.1				
125-134	37.9	57.2	100.4	142.1	176.6	200.0				
135-144	38.4	58.4	102.8	145.5	180.8	204.8				
145-150	38.8	59.6	105.3	148.9	185.0	209.5				

b) OTHER RMC's						
Uphill Side	Construction Category					
Slope %						
·	CC1	CC2	CC3	CC4	CC5	CC6
0-4	27.3	34.0	51.9	72.0	89.6	101.9
5-14	28.3	35.5	54.5	75.5	93.9	106.6
15-24	29.6	37.3	57.6	79.7	98.9	112.2
25-34	30.7	39.0	60.6	83.7	103.7	117.5
35-44	31.7	40.6	63.4	87.5	108.3	122.6
45-54	32.6	42.1	66.0	91.1	112.7	127.5
55-64	33.4	43.5	68.6	94.6	116.9	132.1
65-74	34.2	44.9	71.0	97.9	120.9	136.7
75-84	35.0	46.2	73.3	101.2	124.8	141.0
85-94	35.6	47.4	75.6	104.2	128.5	145.2
95-104	36.3	48.6	77.8	107.2	132.2	149.3
105-114	36.8	49.7	79.9	110.1	135.7	153.3
115-124	37.4	50.8	81.9	112.9	139.2	157.2
125-134	37.9	51.9	83.9	115.7	142.5	161.0
135-144	38.4	52.9	85.8	118.3	145.8	164.7
145-150	38.8	53.9	87.7	120.9	149.0	168.3

VIII.3 Additional Stabilizing Material

1. Stabilizing material is gravel or broken rock which is placed on the road subgrade to provide stable support and a running surface for logging related equipment. Some stabilizing material may be created on site during subgrade construction. If additional stabilizing material is required it may be obtained from the adjacent cutbank or trucked in.

VIII.4 Additional Stabilizing Material Cost Estimate

1. The total cost estimate per kilometre for the stabilizing material is:

Cost Estimate (\$/km) = V multiplied by U

Where:

- a. V is the loose volume of additional stabilizing material expressed in cubic metres of material per kilometre of road, and
- b. U is the cost estimate of the additional stabilizing material expressed in dollars per loose cubic metre of material.
- 2. The volume of rock or gravel expressed in cubic metres required to stabilize one kilometre of road which includes the length of turnouts and landings is calculated as follows:
 - a. Where rock is used, VR = 1000D (W + 1.0D),
 - b. Where gravel is used, VG = 1000D (W + 1.5D),

Where:

- i. W is the stabilized road width and has the value of 6.2 metres,
- ii. D is the loose depth of stabilizing material measured in metres determined from the table VIII-3,
- iii. VR is the volume of rock, and
- iv. VG is the volume of gravel.

Table Appendix VIII-3: Additional Loose Stabilizing Material Depths Expressed in Metres

	Construction Category					
Side						
Slope	1	2	3	4	5	6
0-4	0.8	8.0	0.7	0.6	0.6	0.5
5-14	0.7	0.7	0.7	0.6	0.5	0.4
15-24	0.7	0.6	0.6	0.5	0.4	0.4
25-34	0.6	0.6	0.5	0.4	0.3	0.3
35-44	0.5	0.5	0.4	0.3	0.3	0.2
45-54	0.4	0.4	0.3	0.3	0.2	0.1
55-64	0.3	0.3	0.3	0.2	0.1	0.0
65-74	0.2	0.2	0.2	0.1	0.0	0.0
75-84	0.2	0.1	0.1	0.0	0.0	0.0
85-94	0.1	0.1	0.0	0.0	0.0	0.0
95-104	0.0	0.0	0.0	0.0	0.0	0.0
105-114	0.0	0.0	0.0	0.0	0.0	0.0
115+	0.0	0.0	0.0	0.0	0.0	0.0

- 3. The factors of 1.0 and 1.5 relate to the slope of the fill material. More gravel than rock is required to stabilize a given kilometre of road (i.e., 1.5:1 fill slopes for gravel and 1:1 fill slopes for rock).
- 4. The quantities per kilometre and the depths by construction categories are only used in conjunction with tabular cost estimates.
- 5. a. A cost estimate may be calculated for the cost of additional stabilizing material and associated labour including:
 - i. borrow pit preparation,
 - ii. rock drilling, explosives, loading of explosives and blasting (e.g., compacted or cemented gravel, oversize material, etc.),
 - iii. loading gravel trucks when truck haul required, or placement of materials when trucking is not required,
 - iv. truck hauling, when required, and
 - v. spreading and compacting material.

c. The cost estimates assume borrow pits are located adjacent to a road right-of-way. If an access road must be constructed to a borrow pit to build a road to a cutting authority area (the cutting authority area road), then a road cost estimate may be calculated for that access road and included as part of the road development adjustment in the appraisal of the first cutting authority area accessed by the cutting authority area road.

d. Where the material to be used to stabilize the subgrade will be moved less than 0.1 km, the cost estimate for each material is:

1.	Gravel	\$5.65/m ³
ii.	Soft and Medium Rock	\$9.03/m ³

iii. Hard Rock \$11.86/m³

Where: $m^3 = cubic$ metre of stabilizing material

e. Where the material to be used to stabilize the subgrade must be moved a distance of 0.1 km or further, the cost estimate for each material is:

i.	Gravel	\$(7.74 + 0.616 d)/m ³
ii.	Soft and Medium Rock	\$(11.11 + 0.616 d)/m ³
iii.	Hard Rock	\$(13.94 + 0.616 d)/m ³

Where:

'd' is the distance that the material must be moved from the source of the material to the mid-point of the road section to be stabilized.

- e. In this section:
 - i. 'Soft-medium-Rock' is rock where less than 60 percent of the rock from the excavation is RMC 5.
 - ii. 'Hard Rock' is rock where 60 percent or more of the rock from the excavation is RMC 5.

VIII.5 Capping

- 1. Where the available material consists of large round or broken rock or 'dirty' or fine gravel which is unsuitable for normal traffic conditions, the appraisal may include a cost estimate for 'capping' of 0.2 m (loose depth) of suitable rock or gravel surfacing on road sections where required and providing the application is substantiated. This material is trucked in from a different borrow pit than the source of the stabilizing material unless the material has been sorted in the pit.
- 2. For further information, refer to the surfacing section in the regional manager's standardized methodology (i.e., *Detailed Engineering Estimates for Coast Stumpage Appraisal*, *February 1*, 2001).

Revenue Branch Index

Index

Α

Additional Stabilizing Material, A-33 Additional Stabilizing Material Cost Estimate, A-33 Annual Reappraisal of a Cutting Authority in a Controlled Recreation Area, 3-7 Annual Reappraisal of a Road Permit, Annual Reappraisal of Salvage Logging Stumpage Rates, 3-7 Appendices, A-1 Appraisal Data Submission, 2-7 Appraisal Log Dump, 4-16 Appraisal Log Dumps, A-9 Appraisal Map, 2-8 Appraisal Map Content, A-8 Appraisal Methodology, 4-2 Appraisals, 3-3 Average Stumpage Rates by District and Species, 3-11, 7-2

В

Basic Silviculture Cost, 5-21 Beachcomb, 7-13 Billing History Record, 4-6 Bridge Cost Estimates, 5-7 Bridges and Culverts, 5-11

C

Calculation Conventions, 2-3 Capping, A-36 Changed Circumstance Reappraisal Procedure, 3-6 Changed Circumstances, 3-4
Clayoquot Sound Operating Costs, 4-21
Community Forest Agreements and
Woodlot Licences, 7-3
Coniferous Timber, 4-6
Controlled Recreation Areas, 7-12
Correctable Errors, 3-12
CRA Stumpage Rate, 7-12
Cruise Information, 2-5
Culvert Cost Estimates, 5-7
Culverts, 5-15
Cutblocks within a Cutting Authority
Area, 2-3
Cutting Authority Area With Less than
2 500 m³ of Timber Volume, 7-9

D

Damaged Timber, 4-14
Data Requirements, 5-17
Deadhead Logs, 7-13
Decked Timber, 7-10
Definition of 'Bankheight' Tabular Road Categories, A-28
Definitions and Interpretations, 1-2
Destumping for Root Disease Control, 4-22
Development Cost Proration, A-5

Ε

Ecosystem Based Management
Operating Costs, 4-23
Effective Date of Changed Circumstance
Reappraisal, 3-6
Equipment and Labour Rates, A-2
Estimated Winning Bid (EWB)
Equation, 4-20
Existing Roads, 5-9
Extended Road Amortization, 5-9

F

Final Estimated Winning Bid, 4-24 Fixed Rates and Extensions of Term, 3-10 Forest Planning and Administration Cost, 5-3

Н

Haul Distance, 4-15 Helicopter Single Standing Stem Selection, 4-22

I

Indicated Rate (IR), 6-4 Indicated Upset Stumpage Rate (IUSR), 6-2 Inland Water Transportation, 4-21

L

Levies for Salvage Forestry Licences to Cut Cutting Authorities, 7-8 Linear Tenures, 7-11 Log Barging, 4-17 Log Bridges, 5-12 Log Grade Percentage Criteria, 4-8 Log Grade Percentages, 4-6 Log Grade Percentages for a Cutting Authority Area Within a Timber Supply Area, 4-12 Log Grade Percentages for a Cutting Authority Area Within the Geographic Boundaries of a Tree Farm Licence. 4-10 Log Selling Prices, 4-5 Log Towing, 4-17 Low Grade Number, 5-22 Low Volume Cost, 5-3

M

Marine Log Salvage, 7-13
Marine Log Transportation, 4-16
Market Logger Cost, 5-23
Market Pricing System (MPS) Variables, 4-3
Minister's Direction, 3-7
Minister's Direction Procedure, 3-8
Miscellaneous Stumpage Rates, 3-11, 7-13

Ν

New Road Construction, 5-6, 5-10 Non-tabular Cost Estimates, 5-15 Non-Tabular Cost Estimates, A-29 Non-tabular Road Cost Estimates, 5-6 Numbering System, 2-3

0

Order-in-Council, 3-2

P

Permanent/Portable Bridges, 5-12 Point of Appraisal, 4-16 Prescribed Minimum Stumpage Rate, 6-3, 6-4

Q

Quarterly Adjustments, 3-9

R

Reappraisals, 3-4 Reconstruction and Replacement, A-4 Redetermination of Stumpage Rate by Agreement, 3-14 Reserve Stumpage Rate, 6-4 Responsibility for Stumpage Determinations, 2-2 Return to Forest Management (RFM), 5-24 Road Development Cost, 5-4 Road Development Cost Proration, 5-5 Road Management Cost, 5-18 Road Permits, 7-5 Road Reconstruction, 5-8 Road Use Charges, 5-19 Rock Mass Classification, A-30 Rock Mass Classifiction, A-6 Root Buck, 7-13

S

Salvage Logging Stumpage Rates, 7-7 Skyline, 4-21

Revenue Branch Index

Source of Log Grade Percentages for Each Cutting Authority Area, 4-10 Special Forest Products, 7-13 Specified Operations, 4-21 Stand Selling Price, 4-14 Stand Selling Price Calculation, 4-14 Stumpage Rate, 6-3 Stumpage Rate Calculation for a Cutting Authority Entered into Under Section 20 of the Act, 6-2 Stumpage Rate Calculation for a Cutting Authority Other than a Cutting Authority Entered into Under Section 20 of the Act or a Cutting Authority for which a Stumpage Rate is Determined Under Chapter 7, 6-4 Subgrade Construction, A-29 Subgrade Cost Estimates, A-30

Т

Tabular Cost Estimates, 5-10
Tabular road cost estimates, 5-6
Tenure Obligation Adjustment, 5-2, 5-25
Terms of Reference, 2-2
Timber licence, 4-11, 4-12, 4-13, 7-5
Timber Sale Licences, 3-10, 7-13
Total Road Development Cost, 5-9
Total Stumpage Rate, 6-4
Towing Points of Origin, 4-18
Tree Crown Modification, 4-22
Types of Determination, 3-2

U

Upset Stumpage Rate, 6-3, 6-4

W

Wahleach Island Catchment Basin, 7-13 Woodlots, 3-10

This page is intentionally left blank.