Group	Category	Common Name	Scientific Name	Reason for Inclusion as Focus Species
Plant	Vascular Plant	whitebark pine	Pinus albicaulis	Actively managed by BCTS
Animal	amphibians	Western Toad	Anaxyrus boreas	Actively managed by BCTS
Animal	birds	Bald Eagle	Haliaeetus leucocephalus	Species Identified in Wildlife Act
Animal	birds	Barn Swallow	Hirundo rustica	Actively managed by BCTS
Animal	birds	Common Nighthawk	Chordeiles minor	Actively managed by BCTS
Animal	birds	Gyrfalcon	Falco rusticolus	Species Identified in Wildlife Act
Animal	birds	Long-billed Curlew	Numenius americanus	Identified Wildlife Species
Animal	birds	Northern Goshawk, atricapillus subspecies	Accipiter gentilis atricapillus	Actively managed by BCTS
Animal	birds	Olive-sided Flycatcher	Contopus cooperi	High Risk Rank
Animal	birds	Osprey	Pandion haliaetus	Species Identified in Wildlife Act
Animal	mammals	Bighorn Sheep	Ovis canadensis	Identified Wildlife Species
Animal	mammals	Black Bear	Ursus americanus	Actively managed by BCTS
Animal	mammals	Caribou (Northern Mountain Population)	Rangifer tarandus pop. 15	High Risk Rank
Animal	mammals	Fisher - Columbian Population	Pekania pennanti pop. 5	High Risk Rank
Animal	mammals	Grizzly Bear	Ursus arctos	Identified Wildlife Species
Animal	mammals	Little Brown Myotis	Myotis lucifugus	Actively managed by BCTS
Animal	mammals	Moose	Alcas alces	Identified Wildlife Species
Animal	mammals	Mountain Goat	Oreamnos americanus	Identified Wildlife Species
Animal	mammals	Wolverine, luscus subspecies	Gulo gulo luscus	Actively managed by BCTS
Animal	ray-finned fishes	Bull Trout	Salvelinus confluentus	Actively managed by BCTS
Plant	Vascular Plant	Raup's Willow	Salix Raupii	TSN added to Local focus list
2022-07-27				

## Whitebark Pine (Pinus albicaulis)



#### **Description:**

- Whitebark Pine is usually found at high elevations in the mountain ranges of British Columbia.
- This species occurs in relatively high numbers of individuals over a moderately large range extent in subalpine regions but is highly threatened by mountain pine beetle and white pine blister rust epidemics, climatic warming trends, and successional replacement.
- Whitebark Pine grows up to 20 m in height, but is also often contorted and dwarfed, 5-10 m tall, or a shrubby sprawling timberline tree.
- It has thin bark with light-whitish scales and hairy young twigs.
- The needles are in bunches of five, clustered towards ends of branches, 4-7 cm long and yellow green in colour.
- Seed cones are egg-shaped, deep red to purple, 5-8 cm long.
- The seeds are large, wingless, and nutrient rich.
- The pollen cones are red.
- Whitebark Pines are long lived and can survive over 1,000 years.
- At high elevations, krummholz whitebark pine communities merge into alpine vegetation. At mid-elevation, whitebark pine communities merge into mixedconifer forests.

#### Biology:

- The scales of the cone remain closed and shed the seeds slowly, rarely falling from tree intact.
- Whitebark Pine is not adapted for wind dissemination and is almost entirely dependent on Clark's nutcracker (Nucifraga columbiana) for successful dispersal and reproduction.
- These birds have been observed traveling anywhere from several hundred meters to over 10 km to cache seeds.
- Various mammals (red squirrel, black bear, grizzly bear, chipmunk, goldenmantled ground squirrel, deer mice) also

- transport and cache seeds but not nearly to the extent of the Clark's nutcracker.
- Trees do not reach full cone production until 60 to 100 years of age on most sites.
- Peak cone production extends for another 250 years, then gradually declines.
- Pollen is shed in early to mid-summer.
- Gene flow is facilitated by wind dispersal of pollen and bird dispersal of seed.

#### Phenology:

					Flo	wer					
Jan	Feb	March A	pril	May	June	July	Aug	Sept	Oct	Nov	Dec




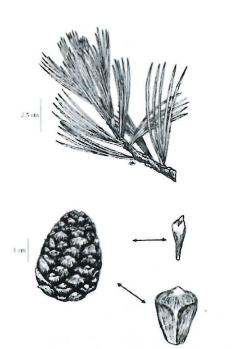
Photo credit: iNaturalist

#### Habitat:

- Whitebark Pine occurs within montane forests and on thin, rocky, cold soils at or near timberline at 1,300-3,700 m which lack fine material.
- In moist mountain ranges, it can be found at lower elevations (900-1100m) on warm, dry exposures; but in semiarid ranges, it becomes prevalent on cool exposures and moist sites.

## Whitebark Pine (Pinus albicaulis)





Credit: The Illustrated Flora of British Columbia

#### **Field Action Required:**

- Do not disturb the plant.
- Confirm species identification through photos and specialist if necessary.
- Document and GPS the location.
- Report to BCTS.
- Implement a stand level management strategy identifying necessary buffer.

#### **Management Recommendations:**

 Follow management recommendation from BMP for species or consult a qualified professional if no BMP exists.

#### Status:

SARA Schedule: 1-Endangered (2012)

Provincial List: BlueIdentified Wildlife: No



Photo credit: E-Flora BC

#### **BEC Zones:**

- ESSF: mvp, mw, mwp, mww, vc, vcp, vcw, wc, wcp, wcw, wk, wm, wmp, wmw, wv, wvp, xc, xcp, xcw, xv, xvp, xvw
- ICH: dm, dw, mc, mk, mm, mw, vk, wk
- IDF: dc, dk, dm, dw, ww, xc, xh
- IMA: un, unp
- MH mm, mmp, dc, dk, dm, dv, mw, xk, xv
- SBPS: xc
- SBS: dh, mc, vk, wk
- BAFA: un, unp
- CMA: unp
- CWH: dm, ds, ms, un, vm, ws

#### **Natural Resource District:**

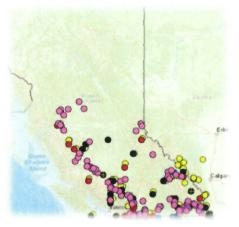
 Nadina, Skeena Stikine, Quesnel, Cariboo-Chilcotin, Chilliwack, Sea to Sky, Sunshine Coast, Thompson Rivers, 100 Mile House, Cascades, Rocky Mountain, Selkirk, Okanagan Shuswap, Mackenzie, Prince George, Coast Mountains, Stuart Nechako

## Whitebark Pine (Pinus albicaulis)



#### Range:

- Whitebark Pine occurs in subalpine and timberline zones from west-central British Columbia east to west-central Alberta.
- South to central Idaho, southwestern Wyoming, and southern California.



Map Credit: E-Flora BC

## Bald Eagle (Haliaeetus leucocephalus)



#### **Description:**

- · Large powerful raptor.
- Characterized by the white head and tail at maturity.
- Adults have black body that contrasts with the white head and tail.
- Can reach one meter tall at maturity.
- Wingspan of two meters.
- Large yellow bill.
- Female is larger than male.
- Immature eagles are mostly dark for one to two years before white begins to appear.
- Time to maturity approximately four years, can vary.



- Food consists of small birds, mammals and fish as well as scavenging carrion.
- Eagles mate for life, but will mate again if one mate dies.
- Nests are large stick structures, usually constructed on the top of large trees.
- There may be one or two alternate nests in the breeding territory.
- Nests can be constructed on cliffs if no suitable trees exist.
- One to three dull coloured eggs are laid.
- Incubation is approximately 35 days.
- Young fledge in 11 to 13 weeks.
- Susceptible to human disturbance.
- They will nest in urban areas where suitable habitat exists.

#### Phenology:

			Breed	ing	Parent	tal Care	9				
Lan	Feh	March	Anril	May	Lune	Luk	Διια	Sent	Oct	Nov	Dec



Photo Credit: Miep Burgerjon.

#### Habitat:

- Forested, riparian, marine and grassland habitats throughout British Columbia.
- Nesting and foraging activities are common near water.
- Higher populations occur near the Pacific Region near fjords, and estuaries.
- Some inland populations migrate to the Pacific Regions after freeze up.
- Prefer forested shorelines and waterways, lakes.

#### Field Action Required:

- If the species is observed take photos, document habitat and activity details, and GPS the location.
- If an active nest is observed, do not disturb the nest and limit activity in the immediate area. Take photos and locate with GPS waypoint if possible.
- Report the observation to supervisor and contact BCTS.

#### **Management Recommendations:**

 Follow management recommendations from BMP for species or consult a qualified professional if no BMP exists.

## Bald Eagle (Haliaeetus leucocephalus)



#### Status:

- SARA Schedule: Not Listed.
- Provincial List: Yellow.
- Identified Wildlife: Yes.

#### **BEC Zones:**

 BAFA, BG, IDF, PP, CMA, CWH, ESSF, ICH, MH, BWBS, IMA, SBPS, SWB, CDF, MS.

## Natural Resource District:

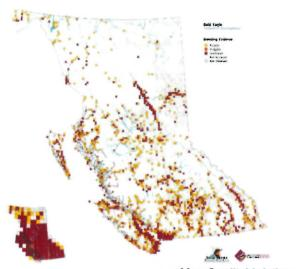
 Nadina, Skeena Stikine, Quesnel, Cariboo-Chilcotin, Chilliwack, Sea to Sky, Haida Gwaii, Thompson Rivers, Rocky Mountains, Selkirk, One Hundred Mile House, Cascades, Sunshine Coast, Okanagan Shuswap, Ft. Nelson, Peace, Mackenzie, Prince George, North Island-Central Coast, Coast Mountains, Campbell River, South Island, Stuart Nechako.

#### Range:

- Bald Eagle is found throughout British Columbia, from valley bottoms to high elevations.
- Majority of birds are concentrated along the coast and inland stream habitats.
- Small numbers winter throughout coastal British Columbia.



Photo Credit: inaturalist. Immature Bald Eagle.



Map Credit: birdatlas

## Western Toad (Anaxyrus boreas)



#### **Description:**

- Skin is dry granular with bumpy warts, colouration can be light to dark green to brown or even reddish.
- Distinguished by cream-coloured or white vertebral stripe running down the length of the back.
- Oval-shaped parotid glands, horizontal pupils.
- Underside is pale and coarsely mottled.
- Hind feet have two horny nodules for digging.
- Females, up to 125mm, are slightly larger than males, up to 110mm, total length.



- Diet consists of worms, slugs and small insects.
- Hibernate during winter, the length of hibernation depending on the climatic and seasonal conditions. Typically, between late September and March or April.
- Hibernation is below the frost line in small mammal burrows, crevices, and can be in easily excavated substrate, such as mud and sand.
- Breeding takes place in shallow water of ponds and lakes.
- The female lays between 3000 to 12000 eggs in two long strings. Eggs are black, surrounded by a clear jelly sac. Eggs hatch in 4-12 days, and the tadpoles develop into juvenile toads within 12 weeks.
- Can travel several kilometers between breeding and summer and hibernation sites.
- Toads are often on roads in the spring and fall hunting or migrating to and from breeding and hibernation grounds.



#### **Habitat:**

- Western Toads are found in forest, wetlands, grassland, meadows, shrub lands, or subalpine or alpine meadows and dry habitats.
- Usually not far from water.
- Can be found thermoregulating in open areas, but also under structures for protection.

#### Field Action Required:

- If a Western Toad migration route or breeding area is observed stop work in the immediate area until biologist experienced in Western Toad can survey the area. Work in an adjacent area.
- If field crews believe a Western Toad breeding area exists take photos and locate with GPS waypoint if possible.
   Report to supervisor and contact BCTS.

#### **Management Recommendations:**

 Follow management recommendations from BMP for species or consult a qualified professional if no BMP exists.

#### Phenology:

	Hiberna	tion		Breedi	ng				Hibe	rnation	
Lan	Feb	March	April	Mav	lune	Lulv	Aua	Sept	Oct	Nov	Dec

#### Status

SARA Schedule: 1-Special Concern.

Provincial List: Yellow.
Identified Wildlife: Yes.

## Western Toad (Anaxyrus boreas)

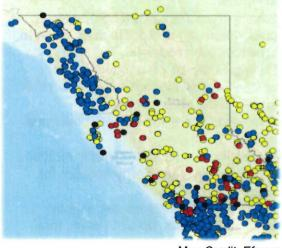


#### **BEC Zones:**

• BG, BWBS, CDF, CWH, ESSF, ICH, IDF, PP, SBS, SWB.

#### **Natural Resource District:**

 Mackenzie, Prince George, Nadina, Skeena, Stikine, Quesnel, Cariboo-Chilcotin, Chilliwack, Sea to Sky, Sunshine Coast, Haida Gwaii, Thompson Rivers, 100 Mile House, Cascades, Rocky Mountains, Selkirk, Okanagan Shuswap, Fort Nelson, Peace, North Island – Central Coast, Coast Mountains, Campbell River, South Island, Stuart Nechako.



Map Credit: Efauna.

#### Vocalization:

• Breeding call. Not all populations call.



Photo Credit: Whatfrogs



Photo Credit: C. Maundrell

#### Range:

- Western Toads are found throughout British Columbia.
- Found from low to high elevations.
- Current inventory data is lacking for the far Northeast corner of British Columbia.

## Barn Swallow (Hirundo rustica)



#### **Description:**

- Medium sized songbird, about the size of a sparrow, 15-18cm length, 29-32cm wingspan.
- Back and tail distinctive iridescent blue, light brown or rust stomach, chestnut coloured throat and forehead.
- Distinctive long forked tail and pointed wings.
- · Streamlined bodies, for acrobatic flight.
- Male and female similar size.
- Female not as brightly coloured and shorter tails.
- When perched they look conical due to flat short head, short neck, long body.

#### Biology:

- Aerial insectivore.
- Diet consists of feeding on beetles, bees, wasps, ants, butterflies, moths, and other flying insects.
- Usually take relatively large, single insects rather than feeding on swarms of smaller prey.
- Nests in barns or other buildings, under bridges, in caves or cliff crevices.
- Clutch size 3-7. Often 2 broods, except in far north.
- Incubation lasts 13-17 days, mainly or totally by female.
- Fledge at 18-23 days, stay together and are fed by parents for about a week.
- Females first breed at 1 year, males may remain unpaired until 2 years old.
- Adults often have same mate in successive years. Eggs are creamy or pinkish white, spotted with brown, lavender and gray.

#### Phenology:

			Breed	ing, Fle	dging, f	arenta	al Care				
lan	Feb	March	April	Mav	l une	Lulv	Aug	Sept	Oct	Nov	Dec



Photo Credit: Miep Burgerjon

#### Habitat:

- Open grasslands, fields, over water, and open forest cutblocks where nesting habitat exists.
- Often found near water, can be small ponds.
- During breeding season these birds can be found at mud puddles sourcing mud for nest building.
- This is a long-distance migrating bird.
- Spending their summers in North America and their winters in Central or South America.

#### **Field Action Required:**

- If the species is observed take photos, document habitat and activity details, and GPS the location.
- If an active nest is observed, do not disturb the nest and limit activity in the immediate area. Take photos and locate with GPS waypoint if possible.
- Report the observation to supervisor and contact BCTS.

#### **Management Recommendations:**

 Follow management recommendations from BMP for species or consult a qualified professional if no BMP exists.

## Barn Swallow (Hirundo rustica)



#### Status:

SARA Schedule: 1-Threatened.

Provincial List: Blue.Identified Wildlife: Yes.

#### **BEC Zones:**

• BAFA, BG, IDF, PP, CDF, CWH, ESSF, ICH, MH, BWBS, IMA, SBPS, SBS, SWB, MS.

#### **Natural Resource District:**

 Nadina, Skeena Stikine, Quesnel, Cariboo-Chilcotin, Chilliwack, Sea to Sky, Haida Gwaii, Thompson Rivers, Rocky Mountains, Selkirk, One Hundred Mile House, Cascades, Sunshine Coast, Okanagan Shuswap, Ft. Nelson, Peace, Mackenzie, Prince George, North Island-Central Coast, Coast Mountains, Campbell River, South Island, Stuart Nechako.

#### Vocalization:

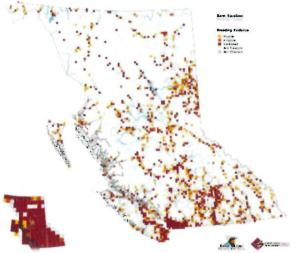
 https://www.allaboutbirds.org/guide/Barn Swallow/sounds

#### Range:

- Barn Swallows are found throughout British Columbia.
- One of the most common widespread birds in British Columbia and the World, but is threatened by habitat loss, climate change/earlier Springs, and declining insect populations.
- Can be found from low elevations in open habitat to alpine meadows.



Photos Credit: inaturalist



Map Credit: birdatlas

## Common Nighthawk (Chordeiles minor)



#### **Description:**

- Medium sized bird of the nightjar family.
- Brownish body with yellowing on side of face and back of neck.
- Body with white spots on upperside, belly with narrow white horizontal bars.
- Dull yellow eye ring.
- Breeding males, white throat, large white wing patch, white terminal tail band.
- Breeding female, cream buff throat, mottled wing patch, no white wing patch, belly wide white horizontal barring.
- In flight notice the wide wing bars past the elbow of wing. Tail is slightly notched at the terminus.
- Distinctive by its long narrow pointed wings and wing bars.
- Length 22-24cm, wingspan 50-57cm.
- Difficult to locate on nests due to well camouflaged plumage.

#### Biology:

- Diet consists exclusively of flying insects, and flies.
- A crepuscular bird feeding while in flight, usually at dawn and dusk.
- Nests are located on open ground, gravel beaches, rocky outcrops, and open forest floors that match their plumage colouration.
- Have also been found in urban areas on gravel roofs and golf courses.
- Female selects nest site.
- Nests are not constructed but rather a location is selected.
- Clutch size 2, one to two broods.
- Eggs are creamy white to pale grey, speckled with grey, brown and black.
- Incubation by female lasts 16-20 days.
- Nestlings stay in nest 17-18 days.
- Mostly solitary except during migration when they flock together.

#### Phenology:

				Breed	ing	Fledg	ing				
l an	Feb	March	April	May	lune	Luly	Aug	Sept	Oct	Nov	Dec



Photo Credit: Parks Canada

#### **Habitat:**

- Semi open areas where flying insects are common.
- Cultivated fields, rangelands, farmlands, marshes, sloughs, large ponds, beaches, lakes, slow moving rivers, mixed open forests, estuaries, sand and gravel bars, rock outcrops, urban fields, golf courses, gravel and dirt roads, reclaimed sites, and early regenerating clearcuts, transmission lines and subalpine.
- Nests are usually close to the feeding habitat.
- Spend their summers in North America (mostly Canada) and their winters in South America.

#### Field Action Required:

- If the species is observed take photos, document habitat and activity details, and GPS the location.
- If an active nest is observed, do not disturb the nest and limit activity in the immediate area. Take photos and locate with GPS waypoint if possible.
- Report the observation to supervisor and contact BCTS.

## Common Nighthawk (Chordeiles minor)



#### **Management Recommendations:**

 Follow management recommendations from BMP for species or consult a qualified professional if no BMP exists.

#### Status:

- SARA Schedule: 1-Threatened.
- Provincial List: Yellow.
- Identified Wildlife: No.

#### **BEC Zones:**

• BG, BWBS, CDF, CWH, ESSF, ICH, IDF, MH, MS, PP, SBPS, SBS, SWB.

#### **Natural Resource District:**

 Nadina, Skeena Stikine, Quesnel, Cariboo-Chilcotin, Chilliwack, Sea to Sky, Sunshine Coast, Haida Gwaii, Thompson Rivers, Cascades, Rocky Mountain, Selkirk, Okanagan Shuswap, Fort Nelson, Peace, North Island-Central Coast, Coast Mountains, Campbell River, South Island, Stuart Nechako.

#### Vocalization:

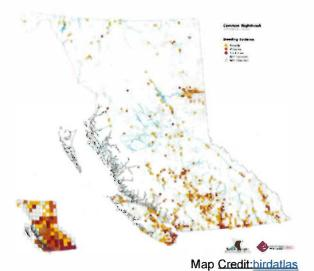
https://www.allaboutbirds.org/guide/Common Nighthawk/sounds

#### Range:

- Common Nighthawk is found throughout British Columbia.
- Less common in the northern latitudes and higher elevations.
- Considered a long distance migrate as some travels up to 11,000 km from Argentina.



Photos Credit: Parks Canada



BCTS Corporate 2022-07-27

## Gyrfalcon (Falco rusticolus)



#### **Description:**

- The largest of the falcon's, adults 51-64cm.
- White eyebrow stripe and narrow mustache.
- Varies in colour from brown, to grey and white.
- In flight, armpits of wings show blackish patches.

#### Biology:

- Nests are widely scattered on isolated upland cliffs, buttes, rock outcrops, river bluffs or cliffs surrounded by tundra.
- Gyrfalcons will use the unused nest of eagles or ravens.
- Nests range from no construction, to on the ground with little construction to sticks nest built by other birds.
- Nests are often protected by overhangs and away from the prevailing winds.
- Clutch size 3-5, only one brood.
- Eggs white to reddish brown, with variable cinnamon spots.
- Incubation by both parents lasts about 34-36 days.
- Young remain in nest for up to 49-56 days.
- Annually monogamous.
- Diet consists of Willow Ptarmigan and Rock Ptarmigan but also hunt other birds, including seabirds, waterfowl, shorebirds and songbirds.
- Also hunt mammals such as hares, ground squirrels, lemmings, and young arctic fox.
- Gyrfalcon take prey in flight, it makes most of its captures by striking prey and driving it to the ground rather than grasping it in the air.

#### Phenology:

		4	Nes	sting		Fledgi	ng				
an	Feb	March	April	May	une	July	Aug	Sept	Oct	Nov	Dec



Photo Credit: allaboutbirds

#### Habitat:

- Open artic country, from alpine tundra to grasslands and marshes.
- Can be found on offshore islands, barren lands with rocky outcrops, river bluffs, lake bluffs, and mountainous terrain up to more than 5,000 feet in elevation.
- Breeds in the far north, year-round in subarctic and arctic.
- During non-breeding birds may venture further south to the northern United States.

#### Field Action Required:

- If the species is observed take photos, document habitat and activity details, and GPS the location.
- If an active nest is observed, do not disturb the nest and limit activity in the immediate area. Take photos and locate with GPS waypoint if possible.
- Report the observation to supervisor and contact BCTS.

## Gyrfalcon (Falco rusticolus)



#### **Management Recommendations:**

 Follow management recommendations from BMP for species or consult a qualified professional if no BMP exists.

#### Status:

SARA Schedule: Not Listed.

Provincial List: Blue.Identified Wildlife: No.

#### **BEC Zones:**

 BAFA, BG, BWBS, ICH, IDF, ESSF, SBPS, SBS, CDF, CWH, SWB, IMA, MS, MH, CMA.

#### **Natural Resource District:**

 Chilliwack, Sea to Sky, Sunshine Coast, Nadina, Skeena Stikine, Coast Mountains, Quesnel, Cariboo – Chilcotin, Thompson Rivers, 100 Mile House, Cascades, Rocky Mountains, Selkirk, Okanagan Shuswap, Fort Nelson, Peace, Prince George, Mackenzie, Stuart Nechako, North Island – Central Coast, Campbell River, South Island.

#### Vocalization:

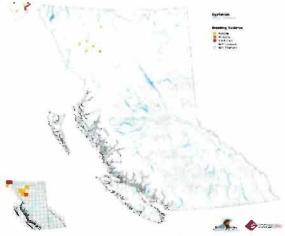
 https://www.allaboutbirds.org/guide/Gyrfa lcon/sounds

#### Range:

- In British Columbia the Gyrfalcon is mostly in the northwest.
- Non-breeding birds may migrate along the west coast to the northern United States for wintering.



Photo Credit: allaboutbirds



Map Credit:birdatlas

## Long-billed Curlew (Numenius americanus)



#### **Description:**

- Largest sandpiper in the world, length 50-60cm tip of bill to tip of tail, wingspan one meter.
- The bill is an impressive length of about 19cm.
- Females have a longer bill than males and have a slightly larger body.
- Its plumage is sandy brown, with cinnamon coloured underwings seen when flying.
- Upper and sides of body has dark brown bars.
- Sandy brown coloured belly with brown bars upward towards neck.
- · Cream coloured eye ring.

#### Biology:

- The bill is used to probe deep into burrows of insects and other creatures.
- Diet consists of insects, worms, crustaceans, mollusks, toads, eggs and nestlings of other birds, and berries.
- They will also glean the ground and vegetation for invertebrates.
- Males attract females by elaborate undulating flight displays.
- Territory of 15-24 hectares is defended.
- Nest are located in damp grassy depression on the ground in open grasslands or grain fields with short vegetation.
- Lined with grasses, weeds, bits of cow dung or a few twigs.
- Clutch size of 3-5, one brood annually.
- Eggs are olive buff, olive green, buffy white, marked with brown olive or purple grey.
- Incubation by both parents 27-30 days.
- Nestlings are out of the nest within 24 hours of hatching.
- Annually monogamous.

#### Phenology:

			Bree	eding	Fled	ging					
an	Feb	March	April	May	une	July	Aug	Sept	Oct	Nov	Dec



Photo Credit: inaturalist

#### **Habitat:**

- Exclusively use grassy terrain, newlyploughed fields, green hayfields, meadows and pastures.
- Long-billed Curlew do not need to be near water.

#### **Field Action Required:**

- If the species is observed take photos, document habitat and activity details, and GPS the location.
- If an active nest is observed, do not disturb the nest and limit activity in the immediate area. Take photos and locate with GPS waypoint if possible.
- Report the observation to supervisor and contact BCTS.

#### Management Recommendations:

 Follow management recommendations from BMP for species or consult a qualified professional if no BMP exists.

## Long-billed Curlew (Numenius americanus)



#### Status:

• SARA Schedule: 1-Special Concern.

Provincial List: Blue.Identified Wildlife: Yes.

#### **BEC Zones:**

• BG, CDF, CWH, ICH, IDF, PP, SBPS, SBS, ESSF.

Photos Credit: inaturalist

#### **Natural Resource District:**

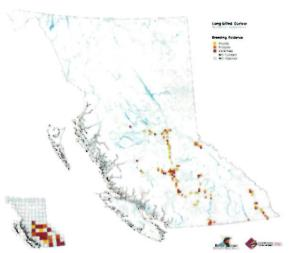
 Nadina, Skeena Stikine, Quesnel, Cariboo Chilcotin, Thompson Rivers, 100 Mile House, Cascades, Rocky Mountain, Selkirk, Okanagan Shuswap, Mackenzie, Prince George, Stuart Nechako.

#### Vocalization:

https://www.allaboutbirds.org/guide/Long
 billed Curlew/sounds

#### Range:

- Long-billed Curlew is found only during the summers in southern British Columbia.
- Can be found occasionally during migration on the West Coast of British Columbia.
- Only a couple hundred breeding pairs in British Columbia.



Map Credit: birdatlasbirdatlas

## Northern Goshawk atricapillus (Accipiter gentilis atricapillus)

# BCTS BC Timber Sales

#### Description:

- There are two subspecies of the Northern Goshawk in British Columbia, Atricapillus subspecies breeds throughout the interior while Laingi subspecies breeds in the coastal rainforests west of the Coast Mountains.
- A large (60cm long) sturdy hawk.
- Long tail rounded at the tip with a thin white band.
- Broad round tipped wings.
- Wing span of around one meter.
- The bill and claws are bluish gray to black
- Noticeable feature is the white eye stripe over blood red eyes.
- In adults the back is blue gray.
- The head has a distinctive white superciliary line separating a black cap from the whitish sides of the crown.
- Underparts are whitish to pale gray with fine horizontal wavy lines.
- Darker gray streaks on the lower breast, abdomen, and tibiae.
- Adult females may be more brownish above.
- Females are larger than males.
- Juveniles are browner with heavy streaking below, and yellow eyes.

#### Biology:

- The Northern Goshawk diet varies from birds, small mammals, amphibians and reptiles and insects.
- They hunt below the canopy in open forests.
- Stick nests are built under the canopy in large trees.
- The same nest is used year after year, but can have alternate nests.
- Clutch size of 2-4, one brood annually.
- Eggs are bluish white.
- Incubation by female takes 28-32 days.
- Nestlings stay in nest 34-35 days.

#### Phenology:

			A CO	OCCUPANT OF THE PARTY OF THE PA	Description of the last	STREET, SALES	edging					
l an	Feb	March	April	May	June	July	Aug	Sept	Oct	Nov	Dec	



Photo Credit: inaturalist

#### **Habitat:**

- Mature and old growth forests for nesting.
- Open and dense forests of all types for foraging.
- Tree snags, coarse woody debris and open forests are all important habitat attributes.

#### Field Action Required:

- If the species is observed take photos, document habitat and activity details, and GPS the location.
- If an active nest is observed, do not disturb the nest and limit activity in the immediate area. Take photos and locate with GPS waypoint if possible.
- Report the observation to supervisor and contact BCTS.

#### **Management Recommendations:**

 Follow management recommendations from BMP for species or consult a qualified professional if no BMP exists.

## Northern Goshawk atricapillus (Accipiter gentilis atricapillus)



#### Status:

SARA Schedule: Not Listed.

Provincial List: Blue.Identified Wildlife: No.

#### **BEC Zones:**

• PP, ESSF, ICH, IDF, PP, MS, SBS, SWB, BWBS.



Photos Credit:inaturalist

#### **Natural Resource District:**

 Nadina, Skeena Stikine, Quesnel, Cariboo Chilcotin, Thompson Rivers, 100 Mile House, Cascades, Rocky Mountain, Selkirk, Okanagan Shuswap, Mackenzie, Prince George, Coast Mountains, Stuart Nechako, Fort Nelson, Peace.

#### Vocalization:

 https://www.allaboutbirds.org/guide/North ern Goshawk/sounds

#### Range:

- Interior of British Columbia. Essentially a non-migratory bird, but will occasionally move south in response to prey availability.
- Residents use up to 2400 hectares for foraging.



Map Credit: modified NOGO Recovery Team 2008

## Olive-sided Flycatcher (Contopus cooperi)



#### Description:

- Largest of the Pewee family.
- Medium sized (18-20cm) songbird.
- Dark brownish olive gray upperparts, with whitish throat and breast and olive gray sides.
- · A short tail.
- Large beak.
- Erect crest on head.
- An aerial foraging specialist, foraging near or at the forest canopy level.

#### Biology:

- Diet varies but most important are flying bees, wasps, and ants. Other prey species include flies, moths, beetles and dragonflies.
- Nests, cup style, are constructed mostly on conifer trees near the end of a branch.
- Nest site is often high on the tree and away from the trunk.
- Clutch size of 2-4, one brood annually.
- Eggs are creamy white or buff with ring of brownish spots on large end.
- Incubation by both parents 13-14 days.
- Nestlings stay in nest 21-23 days.
- Annually monogamous.

#### Phenology:

				Breed	ing	Fledg	ing				
lan	Feb	March	Anril	May	lune	Luk	Δım	Sent	Oct	Nov	Dec



Photo Credit: inaturalist

#### Habitat:

- Open conifer and mixedwood forests.
   Often near water or wetlands.
- Tall snags or residual trees are needed to defend territory and searching for prey.
- Highest densities are near mature trees surrounded by disturbed forests (burns or cutblocks).
- Open disturbed areas are important for foraging.

#### **Field Action Required:**

- If the species is observed take photos, document habitat and activity details, and GPS the location.
- If an active nest is observed, do not disturb the nest and limit activity in the immediate area. Take photos and locate with GPS waypoint if possible.
- Report the observation to supervisor and contact BCTS.

#### Management Recommendations:

 Follow management recommendations from BMP for species or consult a qualified professional if no BMP exists.

## Olive-sided Flycatcher (Contopus cooperi)



#### Status:

• SARA Schedule: 1-Threatened.

Provincial List: Blue.Identified Wildlife: No.

#### **BEC Zones:**

• BWBS, CDF, CWH, ESSF, ICH, IDF, PP, SBS, SBPS, MH, MS, SWB.



Photos Credit: inaturalist

#### **Natural Resource District:**

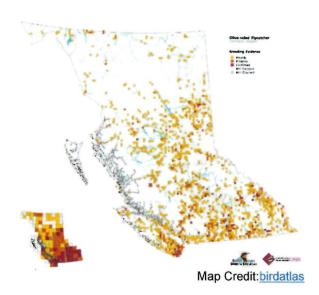
 Nadina, Skeena Stikine, Quesnel, Cariboo – Chilcotin, Chilliwack, Sea to Sky, Sunshine Coast, Haida Gwaii, Thompson Rivers, 100 Mile House, Cascades, Rocky Mountain, Selkirk, Okanagan Shuswap, Mackenzie, Prince George, Fort Nelson, Peace, North Island - Central Coast, Coast Mountains, Campbell River, South Island, Stuart Nechako.

#### Vocalization:

https://www.allaboutbirds.org/guide/Olive
 sided Flycatcher/sounds

#### Range:

- Olive-sided Flycatchers are found throughout British Columbia.
- Territory is relatively large, from 10-20 hectares.



## Osprey (Pandion haliaetus)



#### Description:

- Ospreys have long narrow wings, dark brown upperparts, and white underparts
- Head is white with a prominent dark eye streak, and dark wrist patches (visible in flight) on the underside of the wings.
- Immatures have pale buff edging on the dark feathers of the upper surface.
- Females are more likely than males to have a necklace of dark streaking.
- Average length 56-64 cm, wingspan 147-183 cm.



- The Osprey diet consists almost entirely of fish.
- In some locations small mammals, birds, reptiles and amphibians or crustaceans may be taken.
- Capture prey with a feet first plunge, usually into water.
- Build large stick nest on natural nest sites, usually in treetops of large trees, cliffs and on rocky ledges.
- The same nest is used year after year, but can have alternate nests.
- Nests are usually close to open, shallow water, usually within 4km, can be 20km.
- Clutch size of 1-4, one brood annually.
- Eggs are white pinkish, marked with brown olive spots.
- Incubation by female takes 35-42 days.
- Nestlings stay in nest 50-60 days and are dependent on parents for several weeks after fledging.

#### Phenology:

				Breed	ing	Fledg	ing				
an	Feb	March	Anril	May	line	Lik	Aun	Sent	Oct	Nov	Dec



Photo Credit: inaturalist

#### **Habitat:**

- Primarily along rivers, lakes, streams and marine environments.
- Open sites with suitable nesting sites close to water.

#### **Field Action Required:**

- If the species is observed take photos, document habitat and activity details, and GPS the location.
- If an active nest is observed, do not disturb the nest and limit activity in the immediate area. Take photos and locate with GPS waypoint if possible.
- Report the observation to supervisor and contact BCTS.

#### **Management Recommendations:**

 Follow management recommendations from BMP for species or consult a qualified professional if no BMP exists.

## Osprey (Pandion haliaetus)



#### Status:

SARA Schedule: Not Ranked.

Provincial List: YellowIdentified Wildlife: Yes.

#### **BEC Zones:**

Not identified.

Photos Credit: inaturalist

#### **Natural Resource District:**

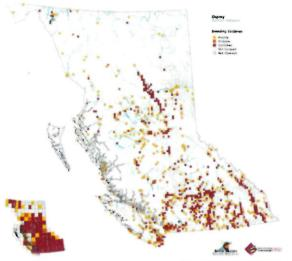
 Nadina, Skeena Stikine, Quesnel, Cariboo - Chilcotin, Chilliwack, Sea to Sky, Thompson Rivers, 100 Mile House, Cascades, Rocky Mountains, Selkirk, Sunshine Coast, North Island - Central Coast, Coast Mountain, Okanagan Shuswap, Fort Nelson, Peace, Mackenzie, Prince George, North Island - Central Coast, Coast Mountains, Campbell River, South Island, Stuart Nechako.

#### Vocalization:

 https://www.allaboutbirds.org/guide/Ospr ey/sounds

#### Range:

 Throughout British Columbia during the breeding season except Haida Gwaii.



Map Credit:birdatlas

## Bighorn Sheep (Ovis canadensis)



#### Description:

- California and Rocky Mountain subspecies look similar. California is slightly darker in colour, and rams' horns flare more outward.
- Upper pelage varies, dark brown to pale tan, with a whitish underside. Tail is short, tan or reddish brown in summer, grayish brown in winter.
- Late summer-fall, rams have brown coat with contrasting ivory-white rump patch, white muzzle, white trim on the back of legs. Coat fades to drab grey-brown by late winter.
- Mature male has massive horns forming C-shaped curl. Female horns are shorter and slenderer, forming a half curl. Juveniles lack horns.
- Adult rams stand 100 cm at the shoulder and weigh 90 to 135 kg while ewes are two-thirds this size.

#### Biology:

- Winter diet mainly of graminoids with lesser consumption of forbs, shrubs, and some conifers.
- Summer diet of alpine grasses, sedges, and a diversity of forbs for forage.
- Grasslands and seral shrublands forage of bunchgrasses, fescues, bluegrass, needle grasses, forbs, and shrubs.
- Breeding early Nov mid-Dec optimizes availability of abundant nutritious forage at parturition (late Apr–early Jun).
   Lambs, 3-5 kg at birth, weigh 30 kg in fall when weaned.
- Gregarious but live in sexually segregated groups. Travel in groups of 5 to 20, and up to 100.
- Young rams leave ewes when 2-3 years old and join bachelor groups.
- Ram groups, well-developed social rules and a dominance hierarchy.



Photo Credit: BC Conservation Data Centre

#### Phenology:

		1		Year	ngs Le	ave					
2.7/2				Birth	Nursi	ng			Wear	Bree	ding
Jan	Feb	Mar	Apr	May	Jun	Jul	Aug	Sen	O ct	Nov	Dec

#### **Habitat:**

- Males use 2 6 home ranges during a year while ewes use 2-3 seasonal ranges.
- Home ranges are part of a mountain, or a whole mountain and can be as small as 0.8 km² in mid-winter or as large as 5.9 km² in spring and fall.
- Habitats include open grasslands, alpine, subalpine, shrub-steppe, rock outcrops, cliffs, meadows, moist draws, stream sides, talus slopes, plateaus, deciduous forest, clearcut or burned forest, and conifer forest. All on moderately steep to steep slopes.
- Forests (pole/sapling to old forest) are used for security and thermal cover.



Photo Credit: Environment & Climate Change Canada

## Bighorn Sheep (Ovis canadensis)



#### Field Action Required:

- If observed, stop work in the immediate area until a biologist with experience with Bighorn Sheep surveys the area.
- Take photo and record sighting coordinates.
- Report the observation to supervisor and contact BCTS.

#### **Management Recommendations:**

 Follow management recommendations from BMP for species or consult a qualified professional if no BMP exists.

#### Status:

- SARA Schedule: Not Listed.
- Provincial List: Blue.
- Identified Wildlife: Yes.

#### **BEC Zones:**

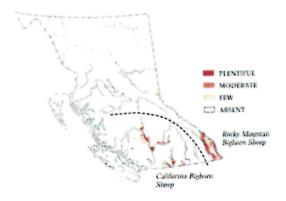
• BAFA, BWBS, ESSF; SWB.

#### **Natural Resource District:**

 Rocky Mountain, Selkirk, Okanagan Shuswap, Prince George, Stuart Nechako.

#### Range:

- Both sexes have a strong home range fidelity.
- California Species occupy dry valleys and mountains, Okanagan, South Cariboo, South Chilcotin regions and separated by Selkirk and Purcell from Rocky Mountain.
- Rocky Mountain found east side of the Rocky Mountain Trench (Radium to Bull River), Galton Range (Elko to US border, Front ranges west side Elk River, west slope of Rockies (Crowsnest Pass to Fording River) and Kootenay River headwaters.
- Isolated herds found near Golden and the Narroway and Belcourt drainages.
- Herds established near Chase, Castlegar, Spences Bridge, and Salmo.



Map Credit: BC Ministry Environnent, Lands & Parks

### Black Bear (Ursus americanus)



#### **Description:**

- Not always black, can be cinnamon, brown, and blonde. White Kermode or Spirit Bear is on N-central coast and Blue "Glacier" Bear in British Columbia's northwest.
- Small black eyes, broad head, rounded ears, short tail, fine, long fur.
- Prominent shoulder hump of grizzlies is absent and facial profile is straight rather than dish-shaped and claws are shorter
- Size and weight, varies greatly by sex, season, food supply, and locale.
- Adult males 60-90 cm in shoulder height and 130-190 cm long and weigh 80-300 kg. Females are smaller at 40-140 kg.
- Solitary life history.

#### Biology:

- Omnivorous, vegetation is about 80% of diet. Seek abundant food high in protein and energy and available with minimal energy expenditure.
- Mate early Jun-mid Jul but embryo does not implant until Oct-Nov with cubs born Jan-Feb during hibernation weighing about 400 g and nurse while mother hibernates.
- · Cubs stay with mother for first year.
- Usual hibernation is 3-5 months on S coast and 5-7 months in the interior and northern. Females hibernate longer than males.
- Coastal dens in or under large trees, snags, logs, or stumps. May be 25 m above ground. Interior, in tree cavities, but can den in rock cavities, under-brush piles, or in holes dug into ground.

#### Phenology:

Hibe	libernate									Hiber	mate
Birth		Nurs	ing		Fertil	ization			Impla	antatio	n
Jan	Feb	Mar	Apr	May	Jun	Jul	Aug	Sep	Oct	Nov	Dec



Photo Credit: Wildsafe BC

#### Habitat:

- Prefer forested and shrubby areas to open but use wet meadows, high tidelands, ridgetops, burned areas, riparian areas, and avalanche chutes.
- Home ranges (feeding areas joined by travel routes), males about 25-150 km<sup>2</sup> larger than females', 5-25 km<sup>2</sup>.
- Home ranges may shift due to environmental factors and often overlap those of other bears.



Photo Credit: USDAFS

## Black Bear (Ursus americanus)



#### Field Action Required:

- If observed, stop work in the immediate area until a biologist with experience with Black Bear surveys the area.
- If a potential den is observed, stop work.
   If safe to do so document the location of the den, take photos, and flag the den.
- Never approach a bear. If occupation status of den is unknown, stay away.
- Report the observation to supervisor and contact BCTS.

#### **Management Recommendations:**

 Follow management recommendations from BMP for species or consult a qualified professional if no BMP exists.

#### •

#### Status:

- SARA Schedule: Not Listed
- Provincial List: Yellow.
- Identified Wildlife: No.

#### **BEC Zones:**

 BAFA, BWBS, CDF, CMA, CWH, ESSF, ICH, IDF, IMA, MH, MS, SBPS, SBS, SWB.

#### **Natural Resource District:**

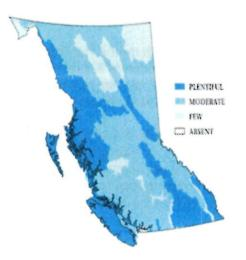
 Mackenzie, Prince George, Nadina, Skeena, Stikine, Quesnel, Cariboo-Chilcotin, Chilliwack, Sea to Sky, Sunshine Coast, Thompson Rivers, 100 Mile House, Cascades, Rocky Mountains, Selkirk, Okanagan Shuswap, Fort Nelson, Peace, North Island – Central Coast, Coast Mountains, Campbell River, South Island, Stuart Nechako.

#### Range:

Occupies most of BC.



Photo Credit: Brian Gustafson



Map Credit: BC Ministry of Environment

## Northern Mountain Caribou (Rangifer tarandus) pop. 15

## BCTS BC Timber Sales

#### Description:

- Dark brown coat with creamy white neck, mane, shoulder stripe, underbelly, underside of tail, patch above each hoof.
- Large crescent-shaped hooves to provide flotation in snow and soft ground.
- Antlers of flattened, compact, and relatively dense.
- Both sexes have antlers for part of year.
- 100-120 cm at shoulder. Males weigh 160-210 kg and females 110-150 kg.

#### Biology:

- Adult survival is high but calf survival and recruitment to breed is very low.
- Live in discrete herds.
- Population, overall, is stable but individual herds not.
- Most vulnerable ungulate species in a multiple predator-prey system due to low fecundity.
- Calving cows spatially segregate and utilize habitats that are inaccessible or less desirable to predators.
- Winter diet terrestrial lichens and some arboreal lichens.
- Do not compete directly with other species due to winter diet.
- Spring diet, use of forbs and graminoids increases, summer food is a wide variety of forbs, graminoids, lichens, fungi, and leaves.
- Forage quality and availability directly affects condition of females and calf survivorship.
- Polygynous breeding late Sept-mid Oct.
- Larger rut (≤20) compared to ecotypes.
- Calves are born late May early Jun.
- Consistent use of mineral licks.
- Home ranges variable, 1100–1900 km<sup>2</sup>.



Photo Credit: Environment & Natural Resources Canada

#### Phenology:

				Birth		Care		Breeding				
Ian	Feb	Mar	Anr	May	fron	fut	Aun	Sen	0 ct	Nov	Dec	

#### Habitat:

- Spend winters in mature, low elevation lodgepole pine or black spruce forests, or on wind-swept alpine slopes feeding on terrestrial lichens.
- Long-distance migrations to calve and spend summer in mountainous terrain.
- Winter, found either at high elevations above treeline on windswept alpine slopes or at lower elevations in forest.
- Large elevation range due to wide distribution, low, 500-1500 m; high 1500->2000 m.
- Connectivity within and between range habitat is essential for survival.
- Provides forage and spatial distance needed to survive and avoid predation.
- Fragmentation concentrates caribou in smaller patches, increases density, which can lead to increased predation pressure.
- Little or no evidence numbers can be maintained in areas with high levels of forestry, predation, and recreation.

## Northern Mountain Caribou (Rangifer tarandus) pop. 15

#### **Field Action Required:**

- If observed, stop work in the immediate area until a biologist with experience in Caribou surveys the area.
- Take photos and record the sighting's coordinates.
- Report the observation to supervisor and contact BCTS.

#### Management Recommendations:

 Follow management recommendations from BMP for species or consult a qualified professional if no BMP exists.

#### Status:

- SARA Schedule: 1-Special Concern.
- Provincial List: Blue.Identified Wildlife: Yes.

#### **BEC Zones:**

• BAFA, BWBS, ESSF, ICH, IMA, MH, SBS.



Photo Credit: inaturalist

## BCTS BC Timber Sales

#### **Natural Resource District:**

 Fort Nelson, Peace, Mackenzie. Nadina, Skeena Stikine, Quesnel, Cariboo-Chilcotin, Prince George, Coast Mountains, Skeena Stikine, Stuart Nechako.

#### Range:

- Two discrete geographic distributions.
- Range overlaps with barren-ground and woodland caribou (Boreal, Central Mountain).
- Mountainous and adjacent plateau areas with lower snowpacks in West central and Northern British Columbia Interior.


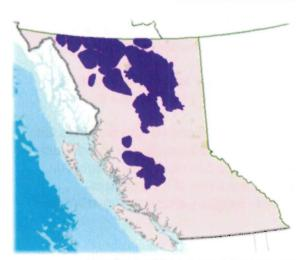


Photo Credit: BC Ministry Environment



Map Credit: BC Ministry of Environment

## Fisher - Boreal Population (Pekania pennanti) pop. 4



#### **Description:**

- Medium-sized carnivore.
- Long thin body characteristic of the weasel family and pointed faces, rounded ears, and short legs.
- Fur deep brown to black with lighter hairs around the face, neck, and considerable grizzling patterns around the shoulders and back.
- Females weigh 2-3 kg and measure 75-95 cm in length with the tail being about one-third of the length in both sexes.
- Males weigh 4-6 kg and 90-120 cm long.
- Tracks like mink and marten but larger.
- Subspecies recent addition to conservation list (2020).

#### Biology:

- Single, undifferentiated species throughout their range with 2 BC populations.
- Solitary animals, interact with others during mating, territorial defense, or when raising young.
- Feeds on small to mid-sized prey, snowshoe hares, red squirrels, small rodents, grouse, birds, carrion, reptiles, amphibians, insects, and plants.
- Predators include cougar, lynx, bobcat, coyote, wolverine, other fisher, and golden eagle.
- High surface-to-volume ratio results in thermal constraints during winter.
- Mate in fall.
- 2-3 kits weigh 40-50 grams, born late Mar- early Apr, after delayed implanting.
- Natal dens always found in cavities of standing trees, generally broadleaves.
- Kits are blind, deaf, and have only a sparse covering of fine hair at birth and stay in the den for their first 8 weeks.

#### Phenology:

		Birth	Kit C	are						Dispe	rsal
	Impla	Implant				T	T			T	
Jan	Feb	Mar	Apr	May	June	July	Aug	Sent	Oct	Nov	Dec



Photo Credit: inaturalist

#### Habitat:

- Not numerous, vulnerable to habitat loss.
- Prefer old and mature forests, specifically riparian and dense wetland forests.
- Affinity for broadleaf stands, but conifer forests dominate most BC home ranges.
- Home range, little overlap with same sex, but male's range may overlap more than one female home range.
- Female home range 30-50 km² while male home range 100-200 km².
- Require movement habitat (tree and/or dense shrub cover) to safely travel between important habitats, and to access new areas when dispersing.
- Movement habitat is found in forested stands, total cover is greater than 50%.
- Cover does not need to be continuous, but openings more than 50 m wide create increased risk.

## Fisher - Boreal Population (Pekania pennanti) pop. 4





Photo Credit: iNaturalist

#### Field Action Required:

- Maintain structural attributes of old forest, such as large diameter trees, complex forest structure, and elevated large woody debris to meet life requisites
- Appropriate habitat management at landscape and stand scales (BC Fisher Habitat Web Module 2020).
- Document (photo, GPS coordinates) sighting of Fisher or den. Report to supervisor and contact BCTS.

#### **Management Recommendations:**

 Follow management recommendations from BMP for species or consult a qualified professional if no BMP exists.

#### Status:

SARA Schedule: Not at Risk.

Provincial List: Blue.Identified Wildlife: Yes.

#### **BEC Zones:**

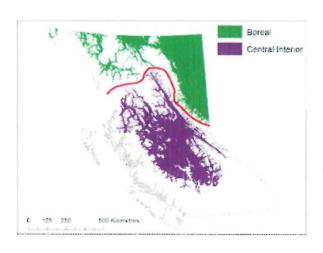
• BWBS, CWH, ESSF, ICH, MH, MS, SBPS, SBS, SWB, IDF.

#### **Natural Resource District:**

 Mackenzie, Prince George, Coast Mountains, Skeena, Stikine, Fort Nelson, Peace.

#### Range:

 Occur throughout northern BC, mainly east of Rocky Mountains.



## Grizzly Bear (Ursus arctos)



#### **Description:**

- Mostly brownish to yellowish coat. Often white-tipped guard hairs giving the grizzly look. Variations occur, from almost entirely black to almost white.
- Face is concave, with small eyes (in relation to head) and rounded ears.
- Large hump on the front shoulders provides the power of the Grizzly Bear, which helps the bear dig for food and dens when denning underground.
- Large flat paws are equipped with long (5cm) claws.
- Grizzly Bears tend to be solitary animals.
   The exception can be during the fall salmon runs where they may congregate to feed.

#### **Biology:**

- Grizzly Bears are omnivorous, feeding opportunistically on large and small animals, plants, and fish.
- Salmon runs in the fall are an important food source to prepare for fall hibernation.
- Not unusual for a male to delay hibernation and be active well into the winter months.
- Dens can be excavated underground, in trees and rock caves.
- Summer is the mating months, with females displaying delayed implantation.
- Young are born in the den in January to March.

#### Phenology:

Young born									
Hibernate								Hibe	rnate
Jan Feb Mar	April	Mav	June	July	Aug	Sept	Oct	Nov	Dec



Photo Credit: BC Ministry of Environment

#### Habitat:

- Found in a wide variety of habitat from alpine to valley bottoms. Most common in higher elevation meadows and avalanche chutes.
- Avalanche tracks area a critical habitat component that provide spring foraging opportunities of emerging vegetation and roots.
- Dens are usually on steep north-facing slopes, with soils suitable for diffing and where vegetation will stabilize the roof of the den and snow will accumulate.



Credit: USDAFS

3

## Grizzly Bear (Ursus arctos)



#### Field Action Required:

- If a Grizzly Bear is observed, stop work in the immediate area until the bear has moved out of the work area.
- If a potential Grizzly Bear den is observed, stop work. If safe to do so document the location of the den, take photos, and flag the den. Report the den to supervisor and contact BCTS.
- Never approach a bear. If the status of occupation of the den is unknown do not approach.

#### **Management Recommendations:**

- Establish appropriate buffer zone around feature through consultation of BMP for species, or specialist if no BMP exist for the Business Area.
- Refer to BCTS Standard Operating Procedure or Management Protocol.
- Review higher level plans, FRPA, WHAs, OGMA's, Legal Orders.

#### Status:

SARA Schedule: 1-Special Concern.

Provincial List: Blue.Identified Wildlife: Yes.

#### **BEC Zones:**

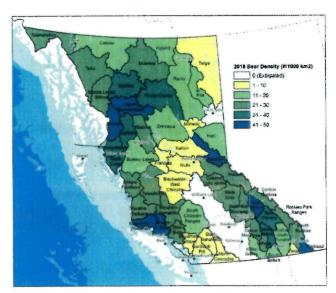
 BAFA, BWBS, CMA, CWH, ESSF, ICH, IDF, IMA, MH, MS, SBPS, SBS, SWB.

#### **Natural Resource District:**

 Mackenzie, Prince George, Nadina, Skeena, Stikine, Quesnel, Cariboo-Chilcotin, Chilliwack, Sea to Sky, Sunshine Coast, Thompson Rivers, 100 Mile House, Cascades, Rocky Mountains, Selkirk, Okanagan Shuswap, Fort Nelson, Peace, North Island – Central Coast, Coast Mountains, Campbell River, South Island, Stuart Nechako.

#### Range:

Grizzly Bears inhabit all of British
 Columbia except some of the coast
 islands and coastal mainland. Although
 there are areas where the bears are
 thought to be extirpated these areas may
 still be used.



Map Credit: Ministry of Environment

## Little Brown Myotis (Myotis lucifugus)



#### **Description:**

- Females slightly larger than males.
- Adults weigh 7-9 grams, 7-10 cm long, forearm 33-41 mm, and wingspan 22-27 cm.
- Fur is cinnamon buff to dark brown on back and may be glossy and slightly paler on the belly.
- Wings and tail lack fur and are dark brown.
- Ears are large compared to size of head.
- Tragus (fleshy projection which covers the entrance of the ear) is short and blunt.
- Summer, males largely solitary, and females form colonies.
- Difficult to distinguish among bat species.

#### Biology:

- Nocturnal.
- Peak feeding periods 1-2 hours after sunset and before sunrise.
- Few natural predators.
- Insectivorous, primarily feed on aquatic flies but also eat beetles, ants, craneflies, crickets, and leafhoppers.
- Forage while flying over water and semiopen areas such as rocky hillsides, lawns, fields, and forest edges
- Adjust habitat in response to seasonal changes in insect abundance.
- Breeding occurs during fall (Sep, Oct), fertilization after hibernation in spring (Feb, Mar).
- Young born May to July, fly within 3 weeks and are independent after a month.
- Migrate 50-200 km between hibernacula and summer roosts.

#### Phenology:

	Impla	ent		Birth				Copu	late		
Jan	Feb	Mar	Apr	May	Jun	Jul	Aug	Sep	Oct	Nov	Dec



Photo Credit: Parks Canada

#### Habitat:

- Dry open forests as well as wet riparian areas from low elevation IDF up to 2300 meters.
- Daytime roosts protect from predation and weather extremes.
- Roost sites preferably on south to southeast aspects.
- Summer, in attics, under bridges, in hollow trees, under loose bark or shingles, or in rock crevices.
- Require open water and may concentrate at pools and streams to drink at dusk.
- Hibernating habitat poorly understood but thought to hibernate in caves or old mines with stable temperature (2-12 C).
- If undisturbed, occupy same sites year after year.





Photo Credit: NL Ministry Fisheris, Forestry & Agriculture

## Little Brown Myotis (Myotis lucifugus)



#### **Field Action Required:**

- If a Little Brown Myotis observed stop work and do not handle bat.
- If roosting or hibernation site is identified, do not disturb the bats.
- In both instances, document (photo, GPS coordinates) the location.
- Report the observation to supervisor and contact BCTS.

#### **Management Recommendations:**

 Follow management recommendations from BMP for species or consult a qualified professional if no BMP exists.

#### Status:

- SARA Schedule: 1- Endangered.
- Provincial List: Yellow.
- Identified Wildlife: No.

#### **BEC Zones:**

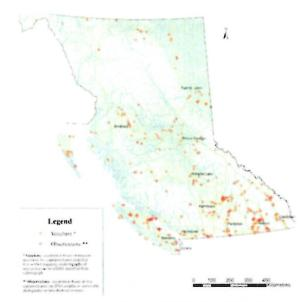
• BG, BWBS, CDF, CWH, ESSF, ICH, IDF, MH, MS, PP, SBPS, SBS, SWB.

#### **Natural Resource District:**

 Nadina, Skeena Stikine, Quesnel, Cariboo-Chilcotin, Chilliwack, Sea to Sky, Sunshine Coast, Haida Gwaii, Thompson Rivers, 100 Mile House, Cascades, Rocky Mountain, Selkirk, Okanagan Shuswap, Fort Nelson, Peace, Mackenzie, Prince George, North Island - Central Coast, Coast Mountains, Campbell River, South Island, Stuart Nechako.

#### Range:

 Distributed in forested habitats throughout BC including Haida Gwaii and Vancouver Island.



Map Credit: BC Ministry of Environment

## Moose (Alces alces)



#### **Description:**

- Adult bull 2 m at shoulder, most massive antlers of any deer family member.
- Fall, adult cows weigh 340 to 420 kg and bulls 450 to 500 kg.
- Only bulls have antlers.
- Antlers shed mid Nov-Mar.
- Long legs (aid travel in deadfalls and snow), large ears, bulbous nose, shoulder hump, and dark brown to blackish coat.
- No rump patch but have a bell of skin and hair under the throat and a large, overhanging upper lip.

#### Biology:

- Breed Sep-late Oct (peak mid-Sep), One calf born late May-early Jun.
- Newborns weigh 11-16 kg and stand on their first day.
- Calves eat vegetation at 2 weeks, completely weaned by fall. Weigh 134-180 kg by early winter.
- Sexually mature at 1.5 years, but peak activity starts at 4-6 years.
- Seasonal home range 5-10 km<sup>2</sup> but annual home range much larger.
- Do not defend home range and do not have year-round dominance hierarchies like Elk and Bighorn Sheep.
- Browse summer, new growth of trees and shrubs (leaves, twigs, and bark), and vegetation associated with water.
- Winter forage, willows red-osier dogwood, cottonwood, paper birch, aspen, high-bush cranberry, false box, and subalpine fir are also important. Strip bark from willows and poplars.
- Main causes of mortality are starvation, and predators.

Phenology:

							Wean				
				Birth				Mate			
Jan	Feb	Mar	Apr	May	Jun	Jul	Aug	Sep	Oct	Nov	Dec



Photo Credit: Wildsafe BC

#### **Habitat:**

- Winter snow accumulation strongly affects populations more so than wolf density.
- Competition for food, not wolf predation or snow, has greater regulatory effect.
- Large populations may degrade habitat, resulting in population crash.
- Browsing may alter structure and dynamics of boreal forest ecosystems.
- Prefer mosaic of second-growth forest, openings, swamps, lakes, wetlands.
- Requires water bodies for foraging and broadleaf-conifer forests for winter cover.
- Uses dense shade or bodies of water to avoid heat.
- Mineral licks important sodium source.
- In mountainous areas, migrate between winter-spring ranges in valley bottoms and higher-elevation summer ranges.
- Some Moose remain in valleys yearround.

## Moose (Alces alces)





Photo Credit: iNaturalist

#### Field Action Required:

- If observed, document (take photos, GPS coordinates) the location.
- If a mineral lick is identified document (take photos, GPS coordinates) the location.
- Report the observation to supervisor and contact BCTS.

#### **Management Recommendations:**

 Follow management recommendations from BMP for species or consult a qualified professional if no BMP exists.

#### Status:

SARA Schedule: Not Listed

Provincial List: Yellow.Identified Wildlife: No.

#### **BEC Zones:**

- BWBS, SWB, BAFA, CWH, SBPS, IDF, IMA, MS, SBS, ICH, ESSF,
- Poor habitat BG, PP.

#### **Natural Resource District:**

 Skeena Stikine, Quesnel, Cariboo-Chilcotin, Chilliwack, Sea to Sky, Sunshine Coast, Thompson Rivers, 100 Mile House, Cascades, Rocky Mountain, Selkirk, Okanagan Shuswap, Fort Nelson, Peace, Mackenzie, Prince George, North Island - Central Coast, Coast Mountains, Stuart Nechako.

#### Range:

- Found across entire interior of British Columbia. Most abundant in central and sub-boreal interior, northern boreal mountains, and BC's boreal plains.
- Also common in mountainous valleys, except for a few dry southern valleys.
   Usually absent from coastal regions but penetrate to tidewater from Bute Inlet north.



Map Credit: E-Fauna BC Atlas

## Mountain Goat (Oreamnos americanus)



#### **Description:**

- Moderate-sized ungulate, stocky body, hump above shoulder, thin neck, sharply pointed, thin black horns, and long, narrow pointed ears.
- Tail and lower limbs are short.
- Hooves rather than being concave on the underside, have a thick, soft, roughtextured pad extending to the edge of the keratin hoof.
- Coat completely white or yellowish white.
   Color distinguishes it from other ungulates.
- Nose, horns, hooves, and dew claws are black.
- Both sexes have beard on the chin and short mane along underside of neck and short horns, 200-280 mm, that are never shed.
- Adult weights, males 70-120 kg and females 55-75 kg.

#### Biology:

- Rut Nov-Dec.
- 1 or 2 (rare) kids born late May-early Jun, weigh 2-3 kg, and wean 4 months.
- Adult females and young may be in small summer groups. Males are solitary but join females in fall.
- Home range 6-24 km<sup>2</sup>.
- Summer diet grasses, and forbs, also shrubs and conifers. Winter diet – mosses, lichens, also grasses, shrubs and conifers.
- Additional minerals from mineral licks.
- Remain at low elevations in spring, access earliest flush of vegetation.
   Spring to summer, follow new growth upward.
- Active dawn to mid-morning and late afternoon to evening.
- Predators mountain lions, wolves, and grizzly bears.
- Threats human intrusions and industrial and recreational disturbance.

Phenology:

		Birth	irth		Wean	Mate			
Feb Mar	Apr	May	Jun	Jul	Aug	Sep	Oct	Nov	Dec



Photo Credit: E-Fauna BC Atlas

#### Habitat:

- Alpine and subalpine. Steep grassy talus slopes, grassy cliff ledges, alpine meadows at timberline or above.
- Seek shelter and food in stands of spruce or hemlock in winter.
- Young born on rock ledges or steep cliffs.
- Migrate up and down mountains between summer and winter areas.
- Suitable escape terrain is a limiting habitat factor.
- Alpine vegetation low sodium and high potassium levels, populations obtain needed elements from mineral licks.
- Winter range, steep sites that shed snow, warm south to west exposure.

## Mountain Goat (Oreamnos americanus)





7.5 \* 4.8 cm



Photo Credits: Yukon Department of Environment

#### **Field Action Required:**

- If a Mountain Goat is observed, stop work and document (photo, GPS coordinates) the location.
- If a mineral lick is identified document (photo, GPS coordinates) the location.
- Report the observation to supervisor and contact BCTS.

#### **Management Recommendations:**

 Follow management recommendations from BMP for species or consult a qualified professional if no BMP exists.

#### Status:

SARA Schedule: Not Listed.

Provincial List: Blue.Identified Wildlife: No.

#### **BEC Zones:**

 BAFA, BG, BWBS, CDF, CMA, CWH, ESSF, ICH, IDF, IMA, MH, MS, PP, SBPS, SBS, SWB.

#### **Natural Resource District:**

 Chilliwack, Sea to Sky, Sunshine Coast, Thompson Rivers, 100 Mile House, Cascades

#### Range:

- Widespread in BC with large populations.
- All major mountain systems of mainland BC but absent from Vancouver Island and Haida Gwaii, Interior Plateau and Peace River Lowlands.



Map Credit: E-Fauna BC Atlas

## Wolverine (Gulo gulo luscus)



#### **Description:**

- Medium-sized carnivore and largest terrestrial member of weasel family in North America.
- Bearlike with massive limbs and long, dense, dark brown pelage, paler on head, with two broad yellowish stripes extending from shoulders and joining on rump, bushy tail, and relatively large feet.
- Large head, broad forehead, short stout neck, short legs, and heavy musculature.
- 650-1125 mm long with tail of 170-260 mm, and weight 12-18 kg.
- Females average 10% less than males in linear measurements and 30% less in weight.



- Females den at higher elevations under rocks, logs, or snow.
- Breed late Apr-early Sep but embryos do not implant until Jan.
- Kits born late Feb- mid Apr, nursed for 2 months and then leave den. Stay with mother for first winter.
- Kits adult size in 7 months.
- Scavengers and predators.
- Diet: large ungulates (moose, elk, deer, caribou, and mountain goats) primarily as carrion.
- Also eat hares, porcupines, squirrels, mice, voles, birds, fish, and vegetation.
- Cache food they have scavenged.
- Predators: bears, wolves, cougars, golden eagles, and other wolverines.

#### Phenology:

			Bree	ding Pe	riod						
Impla	Impla Birth										
Jan	Jan Feb Mar		Apr	May	Jun	Jul	Aug	Sep	Oct	Nov	Dec



Photo Credit: iNaturalist

#### **Habitat:**

- Avoid dry grassland areas and are rare on BC coast.
- Best described as anywhere with an adequate year-round food supply in large, sparsely inhabited wilderness areas, rather than in terms of types of topography or plants.
- Treed and treeless ecological areas, at all elevations. Low elevation used in winter.
- Most abundant where large ungulates are common, and where carrion is plentiful in winter.
- Home range, 50-400 km² for females and 230-1580 km² for males.
- Juveniles may have even larger ranges and can disperse over 300 km.
- High density in BC mountains.
- Negatively affected by human activity and habitat alteration.
- Reluctant to cross active transportation corridors, barrier to movement and mortality driver.

## Wolverine (Gulo gulo luscus)





Photo Credit: Schools Wikipedia

#### **Field Action Required:**

- If animal or den observed, stop work in the immediate area until a biologist with experience doing wolverine surveys assesses the area.
- Take photos and record sighting's coordinates.
- Report the observation to supervisor and contact BCTS.

#### **Management Recommendations:**

 Follow management recommendations from BMP for species or consult a qualified professional if no BMP exists.

#### Status:

SARA Schedule: 1-Special Concern.

Provincial List: Blue.Identified Wildlife: Yes.

#### **BEC Zones:**

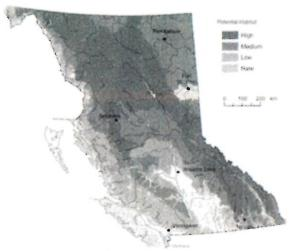
• BAFA, BWBS, CMA, CWH, ESSF, ICH, IDF, IMA, MH, MS, SBPS, SBS, SWB.

#### **Natural Resource District:**

 Nadina, Skeena Stikine, Quesnel, Cariboo-Chilcotin, Chilliwack, Sea to Sky, Sunshine Coast, Haida Gwaii, Thompson Rivers, 100 Mile House, Cascades, Rocky Mountain, Selkirk, Okanagan Shuswap, Fort Nelson, Peace, Mackenzie, Prince George, North Island - Central Coast, Coast Mountains, Campbell River, South Island, Stuart Nechako

#### Range:

- Found in remote areas of undisturbed wilderness throughout BC.
- Occur in many northern and mountain parks in BC.
- Possibly extirpated on Vancouver Island, lower Fraser Valley, Okanagan Basin, and Thompson Basin.



Map Credit: BC Ministry of Environment

### **Bull Trout (Salvelinus confluentus)**



#### **Description:**

- Long slender fish with a comparatively large head and jaws.
- Two distinct forms throughout range (resident, migratory).
- Migratory migrates upstream to spawning areas in spring.
- Migratory live in stream for several years before migrating downstream to larger river or lake. Spend several years there before returning to stream to spawn.
- Resident occur in small headwater streams where their entire life is spent.
- Color, olive-green to blue-grey, with anadromous fish having silvery sides.
- Pale round pink, lilac, yellow-orange or red spots along flanks and backs distinguishing them from other species.
- Tail fin is slightly forked, and pelvic or anal fins may have a leading white edge.
- Body size at maturity depends on life history strategy, resident 15-30 cm and migratory 24-73 cm long.

#### Biology:

- Spawn mid Aug-late Oct with falling temperatures (5-9 °C). Southern populations, later spawning window.
- Eggs hatch late winter (Mar) onwards.
- Optimum incubation temperature 2-4 °C.
- Fry emerge from gravel Apr-May.
- Most juveniles move to larger rivers or lake by mid-summer. Others stay in spawning areas for 2-4 years.
- Voracious predators, eat other fish when available.
- Diet terrestrial and aquatic insects, macro zooplankton, mysids, and fishes. Young diet - aquatic insects.
- Adults eat mainly fish, also small vertebrates (frogs, snakes, mice, ducklings).

#### Phenology:

									Incub	até	
Hatch		Emergence					Spawning				
Jan	Feb	Mar	Apr	May	Jun	Jul	Aug	Sep	Oct	Nov	Dec



Photo Credit: Fisheries & Oceans Canada

#### Habitat:

- Sensitive to disturbance, require relatively pristine habitat.
- Habitat that is cold, clean, complex, and connected.
- Bottom of deep pools in cold rivers and large tributary streams.
- Often in moderate to fast currents with temperatures of 7-10 °C. Also, cold lakes and reservoirs.
- Stable channel and stream flow, low levels of fine substrate sediments, high stream channel complexity with various cover types, temperature ≤ 15 °C and corridors for migration favor population persistence.
- Spawning gravel riffles of small tributary streams, including lake inlet streams.
- CWD and rubble substrate important juvenile rearing habitat.
- Home range, highly variable depending on life history strategy.
- Resident migrate short distances to spawning grounds, while migratory fish may travel up to or over 250 km.



Photo Credit: US Fish & Wildlife Service

## **Bull Trout (Salvelinus confluentus)**



#### Field Action Required:

- If observed, stop work in the immediate area until a biologist with experience in fish ecology surveys the area.
- Take photos and record sighting's coordinates.
- Report the observation to supervisor and contact BCTS.

#### **Management Recommendations:**

 Follow management recommendations from BMP for species or consult a qualified professional if no BMP exists.

#### Status:

SARA Schedule: 1-Special Concern

Provincial List: Blue.Identified Wildlife: Yes.

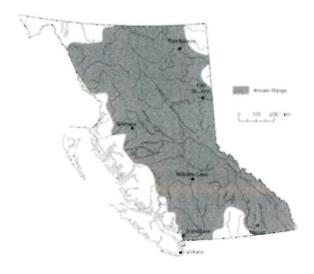
#### **BEC Zones:**

• BG, BWBS, CWH, ESSF, ICH, IDF, MS, PP, SBPS, SBS, SWB.

 Nadina, Skeena Stikine, Quesnel, Cariboo-Chilcotin, Chilliwack, Sea to Sky, Sunshine Coast, Thompson Rivers, 100 Mile House, Cascades, Rocky Mountain, Selkirk, Okanagan Shuswap, Fort Nelson, Peace, Coast Mountains, Skeena Stikine, Stuart Nechako. Mackenzie, Prince George.

#### Range:

- Coastal and montane areas 49 to 60 degrees latitude.
- Every major mainland drainage on both sides of Continental Divide including coastal drainages penetrating Coast Mountains.
- Not on Vancouver Island, Haida Gwaii, other coastal areas, and western tributaries of Columbia River.



Map Credit: BC Ministry of Environment

#### **Natural Resource District:**

## Raup's willow (Salix raupii) TSN field card



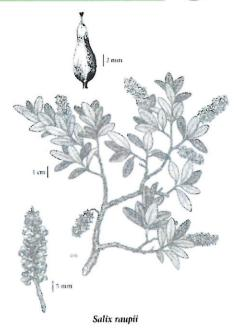
#### Description:

- Branches are erect and flexible at the base; twigs are yellow-brown and smooth.
- Leaves are alternate, simple, and narrowly ellipse-shaped (3-6 cm long and 1-2 cm wide) with pointed tips and rounded to pointed bases.
- Lower leaf surfaces have a gray, grayishgreen or bluish-green waxy hue and are smooth, while upper leaf surfaces are shiny and smooth. Leaf stalks do not have glandular dots at the top.

### Biology:

- Flowers (either male with 2 stamens, or female with 1 ovary and a 0.6-0.8 mm style) lack sepals and petals and are borne on stout catkins, which are attached to leafy twigs and flower at the same time that leaves emerge.
- Floral bracts are pale and smooth.
- Fruits are capsules on 0.4-1.2 mm stalks; these split open to release the seeds, each of which is surrounded by a tuft of hairs.





#### Habitat:

- Occurs in thickets in moist, open white spruce (Picea glauca)-trembling aspen (Populus tremuloides) woods and in trembling aspen (Populus tremuloides)balsam poplar (Populus balsamifera) woods, on gravel floodplains and terraces of creeks. In these habitats it may be associated with Salix glauca var. villosa.
- Also occurs in mossy depressions between outcrops in white spruce (Picea glauca)-subalpine fir (Abies lasiocarpa) forest in BC.

#### Field Action Required:

- Do not disturb the plant
- Photograph plant and confirm identification.
- Document and GPS location.
- Report to BCTS

#### **Management Recommentions:**

Consult Professional.

BCTS TSN 2022-11-14