
Accounting for Climate Change Impacts in the Design of Resource Road Crossings (Webinar 3 of 3) From Snowmelt to Streamflow: Data Portals for Future Hydrologic Conditions + Discussion: Climate Change Tools Needs for Crossings Design



	June 25 <sup>th</sup> , 2020
Arelia Schoeneberg, M.Sc.	Hydrologist, Pacific Climate Impacts Consortium
Kari Tyler, M.Sc.	User Engagement & Training Specialist, Pacific Climate Impacts Consortium
Matt Kurowski, M.Sc., EIT	Research Engineer, FPInnovations



- The session will start at 10:00 PST / 13:00 EST
- slido.com
- All lines will be muted during presentations
- This webinar will be recorded and posted to FLNRORD website
  - **#fpi** Interact! Vote on polls and ask/upvote questions all anonymous by default

www.slido.com event code: **fpi** (any browser – smartphone or computer)



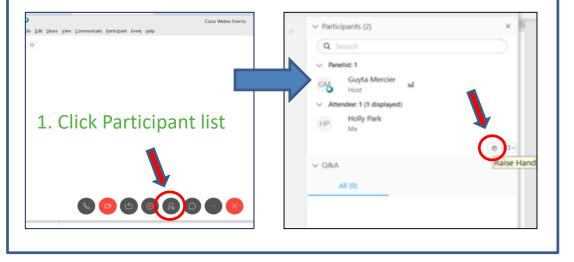


Ministry of Forests, Lands, Natural Resource Operations and Rural Development

# Speaking & Questions/Comments – WebEx ID

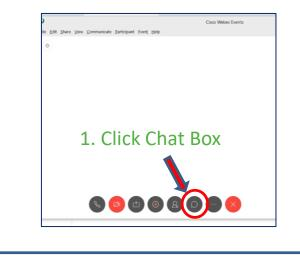
1. Use WebEx to voice a comment/question

### 2. A Menu pops up – click "raise hand"



# 2. Use WebEx Chat to

- ask tech support questions
- comment/question using WebEx login ID (publicly or privately)



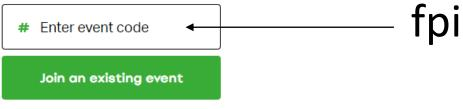
# **Questions/Comments/Polls – Anonymous**

Join at **slido.com** 

Influence the presentation:

- Vote on polls
- Ask/upvote questions
- Anonymous by default

# Joining as a participant?



By using Slido I agree to the Policy

# Webinar Overview

- Brian Chow, Chief Engineer, FLNRORD (few minutes: overall context)
- Matt Kurowski (few minutes: webinar series context)
- Arelia Schoeneberg, (30 minutes)
- Kari Tyler (30 minutes)
- Discussion...



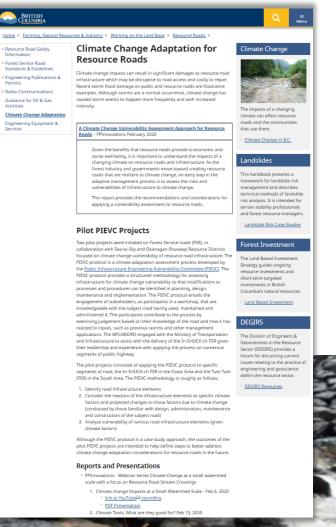


Ministry of Forests, Lands, Natural Resource Operations and Rural Development

This webinar series was developed in coordination and with funding from the Ministry of Forests, Lands, Natural Resource Operations and Rural Development

https://www2.gov.bc.ca/gov/content/industry/naturalresource-use/resource-roads/climate-adaptation





- Orientation: updates on topics from first series (Matt Kurowski)
- A first look: the new Plan2Adapt tool (Kari Tyler)
- Review: use of two tools that were not included in the first series (Columbia Basin Climate Source and climatedata.ca), a prototype tool that calculates risk probabilities of climate indices, as well as a case study crossing in Southeast B.C. that applies these tools (Mel Reasoner)
- Crossing case studies in Coastal and Northern B.C. ranging in drainage size: how data and methods used in design flood hydrology relate to uncertainties of climate projections from various tools, and how climate projections can inform design (Lee Deslauriers and Paul Mysak)

#### June 18 (Thursday)

Updates and Developments in Climate Change Tools for B.C. + Case Study from the Southern Interior Matt Kurowski EIT (FPInnovations), Kari Tyler (Pacific Climate Impacts Consortium), Mel Reasoner (Climate Resources Consulting)

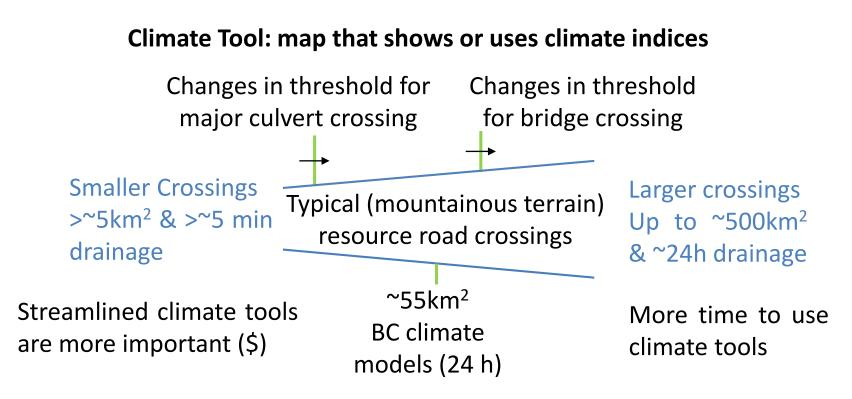
#### June 23 (Tuesday)

**Case studies from the Coast and Northern B.C.** Lee Deslauriers P.Eng., RPF (StoneCroft Engineering), Paul Mysak P.Eng. (Onsite Engineering Ltd.)

- Introduction: a data portal from the Pacific Climate Impacts Consortium that provides streamflow for a range of future climate conditions in subbasins of the Peace, Fraser and Columbia (Arelia Schoeneberg)
- Facilitated conversation with designers: applied use of climate tools (Kari Tyler)

#### June 25 (Thursday)

From Snowmelt to Streamflow: Data Portals for Future Hydrologic Conditions + Discussion: Climate Change Tools Needs for Crossings Design Arelia Schoeneberg, Kari Tyler (both from Pacific Climate Impacts Consortium)



Crossings designers: seem to be using climate tools more - especially in terms of precipitation, not yet as much effort with respect to snow

## Feb 2020

Poll 2: Do you account for climate change in your resource road crossing designs?

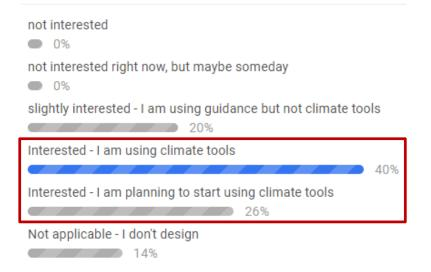



No
17%
Yes - 20% more flow
7%
Yes - by an amount other than 20% more flow
19%
Yes - 20% more flow, and I also use CC tools to refine this figure
Yes - 20% more flow, and I also use CC tools to refine this figure
7%
7% Yes - I use CC tools

## June 2020

How Interested are you in considering climate change using in your designs by using climate tools?

0 3 5







## Matt Kurowski

Research Engineer FPInnovations



matt.kurowski@fpinnovations.ca