

Professional Small Scale Salvage Application Guide (50 – 2,000m³)

A. Pre-Application Proposal (to be submitted by salvager)

- 1) Locate potential salvage area and identify on a map (scale 1:20,000). Provide Latitude and Longitude.
- 2) Determine if the area is clear of any legal or operational conflicts with First Nations or tenure holders (e.g. BCTS). It is strongly recommended that potential applicants make their intentions known to any stakeholder having tenure over proposed application areas using MapBC (See iMapBC instructions document attached)
- 3) Determine proposed road use requirements. This must include any deactivated structures presently established and any know access limitations. Identify on the map.
- 4) To the best of your ability, Identify and map known forest values and features that could be affected by the proposed operations (e.g. streams, gullies, nesting sites, animal dens, archaeological features).
- 5) Calculate the proposed volume estimate by species and salvage type (2,000m³ maximum). Photographs may be included to assist with volume estimate.
- 6) Submit a Salvage Pre-Application Proposal form to the Sunshine Coast district office (<u>FTA.DSC@gov.bc.ca</u>) for date stamp submission and pre-application review and determination.

B. Professional Salvage Application (to be completed by Forest Professional)

- 1) This stage commences once the pre-application review is complete and the proposal has been vetted to merit moving forward.
- 2) Contract the services of a Forest Professional (RPF)
 - Link to ABCFP Membership Directory (https://abcfp.ca/web/ABCFP/About Us/Directory Public.aspx)
- 3) RPF completes all appropriate field review and assessments. Must ensure that all *Forest and Range Practices*Act (FRPA) values have been identified and managed according to regulations.
- 4) RPF initiates and conducts referral and information sharing process with First Nations and stake holders and ensures that the content of the application is compliant with current legislation and regulations.
- 5) RPF applies for necessary Road Permits and/or arranges Road Use Agreements with current permit holders.
- 6) RPF prepares the Professional Salvage Application (PSA) including application form, appropriate maps and an Electronic Submission of the proposed operating area.
- 7) RPF submits the completed FLTC Application Form, signed and sealed, to the Sunshine Coast district office for review and pending approval of tenure issuance.
- 8) Contract is offered and signed by salvager, security deposit is paid in full, then the permit is issued.
- 9) Operations may begin.

C. Post-Harvest Report (to be completed by Forest Professional)

- 1) This stage will commence upon completion of harvest obligations.
- 2) RPF conducts final field inspections to report whether salvage operations have been completed in accordance with the approved plan.
- 3) RPF completes the Post-Harvest Report based on the site inspection findings and submits the form, signed and sealed to the Sunshine Coast district office.
- 4) All outstanding issues must be resolved prior to the deletion of the tenure and release of associated security deposits.





This page is intentionally blank

Tel: (604) 485-0700 Fax: (604) 485-0799 Email: <u>FTA.DSC@gov.bc.ca</u>

	Sunshine Coast
BRITISH COLUMBIA	Natural Resource District

Pre-Application Proposal 50-2000m³ SMALL SCALE SALVAGE PROGRAM

DATE:									
NAME(s):									
ADDRESS:									
POSTAL CODE:				PHONE:					
EMAIL:									
CLIENT #:									
(If not a current client, pl	ease fill out i	the follow	ving	<u>Client Inforr</u>	<u>nation For</u>	m and at	tach to	o this applic	ation)
I (or We) do hereby requ	uest to pur	chase Cr	own	salvage tir	nber on t	he follov	ving c	described a	rea.
Provide a detailed map	•			_			Ü		
GEOGRAPHIC LOCATION		<u> </u>			•				
(nearest identifying land	marks)								
LATITUDE:				LON	IGITUDE:				
Nearest road and km n	narker			•		•			
Salvage area size		hecta	res						
Total volume		m ³							
Time required to comp	lete opera	tion			mont	h(s)			
Type of timber: Windt	hrow 🗆 L	ogging re	esidu	ue 🗆 Lan	dslide 🗆	Insect /	disea	ase 🗆 Oth	ner 🗆
Dataila d Valous a Fatino									
Detailed Volume Estima	ate					Ot	her	Other	
	Fir	Hemlo	ck	Cedar	Cypres	s <u></u>	iici	Other	Deciduous
Sawlog		•						1	
Blow Down									
Post-Harvest residue									
Other									
	L								
Special Forest Product	:S	1	1		T				
Shake & Shingle	<u> </u>								
Firewood	<u> </u>								
Other	 								
	<u> </u>								
Timber Transport									
Nature of access: Road	N □ Matou		۸ir						
Type/size of vehicle us		•		Ш					
Destination of transpo			er.						
Scale Site Designation:		•		Scale	method:				
	-								
List of roads required to ho	aul the timbe	er.							
Road Na	ıme			Branch	No.		Sec	tion to be	
								km to km	
NOTE:									
All roads must be	permitted if	f thev are	to b	e used for c	ommercial	' purposes	s (e.a.	non-status ı	roads).
 Salvagers are req 	-	-		=		-			
 Road Use Permits 				_		•			
maintainer, you n	-					-		-	· ·
Is a Road Permit applica		=	=		lo 🗆 unl	_		-	
Are applicable Road Use	•		ce:	Yes □ N	lo □ n/a	a 🗆			
Is a Road Use Permit exc				Yes 🗆 N	_ `				
	-								
Ministry of Forests, Lands, Natur Operations and Rural Developme				Mailing Address 77 Duncan Stre					el: (604) 485-0700 ax: (604) 485-0799

Email: FTA.DSC@gov.bc.ca




Pre-Application Proposal 50-2000m³ SMALL SCALE SALVAGE PROGRAM

Description of resource values and site:	
Map(s) attached: Yes \square No \square	
Additional information attached (e.g. agency referral/	permit): Yes 🗆 N/A 🗆
Terrain Conditions: Flat □ Rolling □ Broken□ Es	timate average slope %
If there are any areas of steep slopes (over 30%) within	n this area, locate them on the attached map and
describe how they will be addressed during operations	S:
Are there any estuaries, streams, lakes or wetlands (de	escribe below and map): Yes 🗆 No 🗀
If so, how will they be addressed during operations:	
so, now will they se dudiessed during operations.	
Suitable season/s) for harvestings. Spring . Summer	· Call Ninter C
Suitable season(s) for harvesting: Spring Summer	
Wildlife Trees: Yes □ No □ Nesting sites: Yes □	
Archaeological values (e.g. CMT's): Yes \square No \square	Gullies: Yes \square No \square Other: Yes \square No \square
Detailed descriptions:	
Will harvesting result in any damage to regeneration/p	plantation: Yes \square No \square
Proposed yarding method (e.g. forwarding, grapple, he	elicopter, hand logging):
Equipment to be used, include power rating and maxim	mum width:
Does the harvest area overlap with other designated for	orest users: Yes \Box No \Box
Does the harvest area overlap with other designated for What measures are in place to ensure other user value	
·	
·	
·	
·	
·	
·	es are not adversely affected (e.g. trails)
What measures are in place to ensure other user value	es are not adversely affected (e.g. trails) IT BY APPLICANT
ACKNOWLEDGEMEN I certify that I have completed an initial field assessment a the best of my ability, and that all information provided is	NT BY APPLICANT Indidentified applicable natural resource features, to
What measures are in place to ensure other user value ACKNOWLEDGEMEN I certify that I have completed an initial field assessment a	NT BY APPLICANT Indidentified applicable natural resource features, to
ACKNOWLEDGEMEN I certify that I have completed an initial field assessment a the best of my ability, and that all information provided is	NT BY APPLICANT Indidentified applicable natural resource features, to
ACKNOWLEDGEMEN I certify that I have completed an initial field assessment a the best of my ability, and that all information provided is	NT BY APPLICANT Indidentified applicable natural resource features, to
ACKNOWLEDGEMEN I certify that I have completed an initial field assessment a the best of my ability, and that all information provided is	NT BY APPLICANT Indidentified applicable natural resource features, to
ACKNOWLEDGEMEN I certify that I have completed an initial field assessment a the best of my ability, and that all information provided is Signature:	es are not adversely affected (e.g. trails) IT BY APPLICANT Ind identified applicable natural resource features, to

Tel: (604) 485-0770

Fax: (604) 485-0799

email: FTA.DSC@gov.bc.ca



Application for Forestry Licence to Cut SMALL SCALE SALVAGE PROGRAM

						19545-2	5/FLTC A	
Deliver or Mail to: Sunshine Coast Natura 7077 Duncan Street Powell River, BC, V8A FTA.DSC@gov.bc.ca		District		DATI	: :			
Legal name of Licence				۸۸۸۰	ess of Lice	ncee(s):		
Client No.				,,,,,,,,,,,,,,,,,,,,,,,,,,,,,,,,,,,,,,,				
Prepared by:				Cont	act inform	ation:		
Tropolica 3,1								
		APPLI	CATIO	N DF	TAILS			
Salvage Location(s)	(Provide loca	ation in refere				lometer mar	ker)	
Map(s) attached	,							
Detailed estimate of type an	d volume (m³)	to be removed	J¹.					
	Fir	Hemlock	Ced	lar	Cypress	Other	Other	Deciduous
Sawlog				ı		1		
Blow Down Post-Harvest residue								
Other								
Special Forest Produc	ts					l		
Shake & Shingle								
Firewood								
Other								
A separate estimate m	ust be comple	ted for each in	dividual	l site.	Attach additic	nal tables as r	equired.	
Term requested for	Comment	ts						
Licence (max 1 year)								

Tel: (604) 485-0770

Fax: (604) 485-0799

email: FTA.DSC@gov.bc.ca



Application for Forestry Licence to Cut SMALL SCALE SALVAGE PROGRAM

Transp	portation Information:
•	Identify Haul Route (by site). Provide Road Permit numbers
•	Hauling on permitted roads requires proof of a Road Use Agreement with permit holder
•	Specify type/size of vehicle used to haul
•	Specify type/size of vehicle used to fidul
Scaling	g Information:
•	Identify scale site(s) and method of scale

Tel: (604) 485-0770

Fax: (604) 485-0799

email: FTA.DSC@gov.bc.ca



Application for Forestry Licence to Cut SMALL SCALE SALVAGE PROGRAM

REVIEW and APPROVAL INFORMATION

The following information is required for the Ministry to assess this application before approval. It is the responsibility of the applicant and the signing professional to ensure this information is complete and accurate. Some, or all of the information provided may become part of a Licence issued as a result of this application.

LAND STATUS, FOREST PLANNING, MAPPING and REFERREALS		
Appropriate investigation has been completed to ensure that the area included in the		
application is vacant Crown land and is not otherwise encumbered in a manner that would	Yes □	No □
prevent issuance of a Forestry License to Cut.		
Information Sharing with all applicable First Nations has occurred and recommended field		
assessments have been completed.	Yes □	No □
This application is consistent with forest management objectives and results for the area.	Yes □	No □
This application is consistent with the District salvage plan for the area.	Yes □	No 🗆
Map(s) are attached and comply with the standard required.	Yes 🗆	No □
Digital shape files have been submitted via ESF.	Yes 🗆	No □
The proposal has been referred to the appropriate major Licensee and/or BCTS and	103 🗆	110
documentation of the response is included with the application.	Yes □	No □
The major Licencee and/or BCTS have been provided with an accurate location and		
assessment of potential impacts on silviculture from use of trails and landings.	Yes □	No □
A field assessment has been conducted and all resource features that could reasonably be		
affected have been assessed and considered in the preparation of this application.	Yes 🗆	No □
The area has been checked for the following values and features and appropriate		
management consideration has been prescribed:		
Other leases, Licences or permits	Yes □	N/A □
Mining, petroleum or other subsurface tenures	Yes 🗆	N/A □
Wildlife Tree Patches	Yes 🗆	N/A □
Community watershed or domestic water sources	Yes 🗆	N/A □
Range tenure/fences (referral required if harvesting within a grazing lease)		-
	Yes 🗆	N/A □
Old growth management area / wildlife habitat area / wildlife feature	Yes 🗆	N/A □
Classified lakes or streams	Yes 🗆	N/A □
Recreation features	Yes 🗆	N/A □
Forest Ecosystem Networks	Yes 🗆	N/A □
Growth and Yield / Research Areas	Yes 🗆	N/A □
Archaeological Features	Yes 🗆	N/A □
Roads and Trails	Yes □	N/A □
Visual Quality	Yes □	N/A □
Terrain stability	Yes □	N/A □
Other (specify)	Yes □	N/A □
STAND ATTRIBUTES		
Upon completion of harvesting the identified area will retain free-growing or will be	V □	N- □
stocked in accordance with Section 46 of the Forest Planning and Practices Regulation.	Yes 🗆	No □
A bark beetle survey has been completed in a manner consistent with the District forest	V □	NI/A 🗆
health strategy or locally established guidelines.	Yes 🗆	N/A □
All openings will be <1ha (including consideration of adjacent areas).	Yes □	N/A □
The operations proposed under this application will not materially reduce slope stability on	Voc 🗆	
the area or adjacent areas.	Yes 🗆	
BOUNDARY, ROAD, LANDING and TRAILS		
The condition of existing roads, landings and trails has been assessed and documented.	Yes □	No 🗆
Existing roads and landings are in a condition suitable for use without modification.	Yes □	No □
Written road use agreements exist with all permit holders.	Yes 🗆	N/A □
Trails are marked in the field and identified accurately on the map.	Yes 🗆	No \square
Block boundaries are clearly marked on site and accurately mapped.	Yes 🗆	No 🗆
Block boundaries are clearly marked on site and accurately mapped.	163 L	INO 🗆
DIDADIAN MANACEMENT		
RIPARIAN MANAGEMENT	L	
All streams are correctly classified and mapped.	Yes 🗆	N/A 🗆
Appropriate timing of any skid trail crossings of streams and NCD's is identified.	Yes 🗆	N/A □
Harvest within a RMZ is consistent with the Forest Planning and Practices Regulations.	Yes 🗆	N/A □
RRZ's have been marked in the field to prevent harvest.	Yes □	N/A □

Tel: (604) 485-0770 Fax: (604) 485-0799

email: FTA.DSC@gov.bc.ca



Application for Forestry Licence to Cut SMALL SCALE SALVAGE PROGRAM

SEASONAL CONSTRAINTS					
Suitable season(s) for harvesting	Spring 🗆	Summer		Fall \square	Winter □
Comments:					
	RISK RATIN	G			
Estimate the risk of the proposed operations			low) by o	onsidering	the values at risk
and the potential impact of the activity or the				onsidering	the values at hisk
,	High		Moderat	е	Low
Risk to the roads, or road users					
Riparian features					
Stocking (quantity or quality of regen.)					
Soil Sensitivity / Site Sensitivity					
Terrain Stability					
Private Land / First Nation / Other Tenures					
Archaeology					
Overall Risk Rating					
NOTICE OF SPECIAL CONCERNS FOR DIST	TRICT MANAGE	R TO CONS	IDER		
DROFFCCIONIAL CICNIATURE AND CEAL					
PROFESSIONAL SIGNATURE AND SEAL					
			.•		•.
			:		
			•	SEAL	
			٠.		\cdot
Signature:				···	
I certify that I have reviewed this document and personal described, and that all work has been carried out to a pr		ork DAT	F:		
described, and that all work has been carried out to a pr	oressional standard.	5711	<u>- • </u>		
ΔCKNON	VLEDGEMENT I	ЗҮ ДРРІ ІСД	NT		
I certify that I have reviewed all assessments				ee to condi	uct all harvesting
operations in accordance with said Licence a					
authorized to act on my behalf for the purpo				, p. 0	
, .					
Signature:					
<u> </u>					
APPLICANT NAME:		DAT	E:		
		5/(1			
For office use only					

Tel: (604) 485-0700 Fax: (604) 485-0799

email: FTA.DSC@gov.bc.ca



Post-Harvest Report SMALL SCALE SALVAGE PROGRAM

19545-25/FLTC A _____


Deliver or Mail to:			
Sunshine Coast Natural Resource District			
7077 Duncan Street			
Powell River, BC, V8A 1W1			
FTA.DSC@gov.bc.ca	DATE:		
Legal name of Licencee(s):	Address of Licencee(s):		
Client No.			
Client No.:	Contact information:		
Prepared by:	Contact information:		
HARVEST COMPLETION QUESTIONNAIRE:			
Have all roads and landings within Exhibit "A" been retui	ned to their original condition?	Yes □	No □
Has there been any environmental damage to streams o	r riparian management areas?	Yes □	No □
Have any regeneration trees in previously harvested cut	olocks been damaged?	Yes □	No 🗆
Has there been any impact/damage to recreational or cu	ıltural values?	Yes □	No □
Have openings greater than 1ha been created during ha	vesting?	Yes □	No □
Has all timber been scaled prior to the expiry date of the	licence?	Yes □	No □
Has a waste assessment of the been completed within E		Yes □	No □
Has a notification of final logging complete been sent to		Yes □	No □
Is a Post-Harvest Map included with this declaration?		Yes □	No □
			_
I have reviewed the relevant documents and conducted a	field assessment on the Exhibit "A"	cutting aut	hority
area for harvest under this licence. As a result, I am able t		_	•
licence in a manner consistent with the identified results,			
provided below:		-1	
All Licence obligations are complete		Yes □	No □
Obligations are substantially complete with the exceptio	n(s) noted below	Yes □	N/A □
Comments:]	
P			
I certify that the work necessary to complete this declar	ation has been done or directly supe	rvised by m	ne, and
that the information contained herein is accurate.			
	٠.٠		
	;		·.
	<u> </u>	SEAL	:
	•		\cdot
	·•.		•
Professional Signature:	Date:		
o . coolonal olonatal c.	Date.		

		Page 2 of 2
	This page is intentionally blank	
Ministry of Forests, Lands, Natural Resource Operations and Rural Development Sunshine Coast Natural Resource District	Mailing Address: 7077 Duncan Street Powell River, BC, V8A 1W1	Tel: (604) 485-0700 Fax: (604) 485-0799 email: <u>FTA.DSC@gov.bc.ca</u>



Addendum - Multiple Harvest Site Volumes SMALL SCALE SALVAGE PROGRAM

					19545-2	5/FLTC A_	
					Other	Other	
Site:	Fir	Hemlock	Cedar	Cypress	Other	Other	Deciduous
Sawlog							
Blow Down							
Post-Harvest residue							
Other							
Special Forest Product	:S						
Shake & Shingle							
Firewood							
Other							
Site:	Fir	Hemlock	Cedar	Cypress	Other	Other	Deciduous
Sawlog							
Blow Down							
Post-Harvest residue							
Other							
Special Forest Product	S	1 1		I	1	1	1
Shake & Shingle Firewood							
Other							
Other							
		<u> </u>			l		<u> </u>
					Other	Other	
Site:	Fir	Hemlock	Cedar	Cypress	Other	Other	Deciduous
Sawlog							
Sawlog Blow Down							
Blow Down							
Post-Harvest residue Other							
Blow Down Post-Harvest residue Other Special Forest Product	·s						
Blow Down Post-Harvest residue Other Special Forest Product Shake & Shingle	s						
Blow Down Post-Harvest residue Other Special Forest Product Shake & Shingle Firewood	rs .						
Blow Down Post-Harvest residue Other Special Forest Product Shake & Shingle	S						
Blow Down Post-Harvest residue Other Special Forest Product Shake & Shingle Firewood	S						
Blow Down Post-Harvest residue Other Special Forest Product Shake & Shingle Firewood	'S				Othor	Othor	
Blow Down Post-Harvest residue Other Special Forest Product Shake & Shingle Firewood	s Fir	Hemlock	Cedar	Cypress	Other	Other	Deciduous
Blow Down Post-Harvest residue Other Special Forest Product Shake & Shingle Firewood Other Site:		Hemlock	Cedar	Cypress	Other	Other	Deciduous
Blow Down Post-Harvest residue Other Special Forest Product Shake & Shingle Firewood Other		Hemlock	Cedar	Cypress	Other	Other	Deciduous
Blow Down Post-Harvest residue Other Special Forest Product Shake & Shingle Firewood Other Site: Sawlog		Hemlock	Cedar	Cypress	Other	Other	Deciduous
Blow Down Post-Harvest residue Other Special Forest Product Shake & Shingle Firewood Other Site: Sawlog Blow Down		Hemlock	Cedar	Cypress	Other	Other	Deciduous
Blow Down Post-Harvest residue Other Special Forest Product Shake & Shingle Firewood Other Site: Sawlog Blow Down Post-Harvest residue Other	Fir	Hemlock	Cedar	Cypress	Other	Other	Deciduous
Blow Down Post-Harvest residue Other Special Forest Product Shake & Shingle Firewood Other Site: Sawlog Blow Down Post-Harvest residue Other Special Forest Product	Fir	Hemlock	Cedar	Cypress	Other	Other	Deciduous
Blow Down Post-Harvest residue Other Special Forest Product Shake & Shingle Firewood Other Site: Sawlog Blow Down Post-Harvest residue Other Special Forest Product Shake & Shingle	Fir	Hemlock	Cedar	Cypress	Other	Other	Deciduous
Blow Down Post-Harvest residue Other Special Forest Product Shake & Shingle Firewood Other Site: Sawlog Blow Down Post-Harvest residue Other Special Forest Product Shake & Shingle Firewood	Fir	Hemlock	Cedar	Cypress	Other	Other	Deciduous
Blow Down Post-Harvest residue Other Special Forest Product Shake & Shingle Firewood Other Site: Sawlog Blow Down Post-Harvest residue Other Special Forest Product Shake & Shingle	Fir	Hemlock	Cedar	Cypress	Other	Other	Deciduous





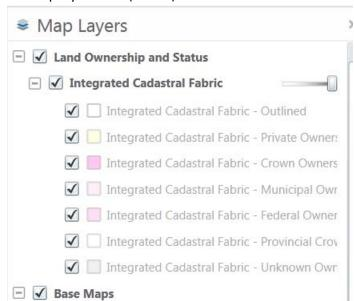
Sunshine Coast Natural Resource District: IMAP INSTRUCTIONS

iMapBC Website Link:

http://maps.gov.bc.ca/ess/sv/imapbc/

To Determine Private Property Overlap

- Go to the Maps & Data Sources tab
- Click on: Add Provincial Layers
- The **Layer Catalog box** will appear on your screen.
- Scroll down to Land Ownership and Status
- Click on the ∃ box of the Land ownership and status for more folders. Scroll down to Integrated Cadastral Fabric (not the restricted one) and click to select ☑ Okay and all the Private Ownership, Crown Ownership, Municipal etc fly out files will be selected and will be displayed in the map layers area (on left)



• The land parcel layer won't show on the map until you zoom right into the area of interest (1:20000) scale and the following identified Crown parcels, privately owned selections will appear on the left of your screen. You can then proceed by clicking on the blue want to... tab

and by zooming in, panning into the area of which you are interested in. Use the scroll down wheel for zooming in.

• You may wish to save your map and print it off.

To Determine if Active Forestry Overlap

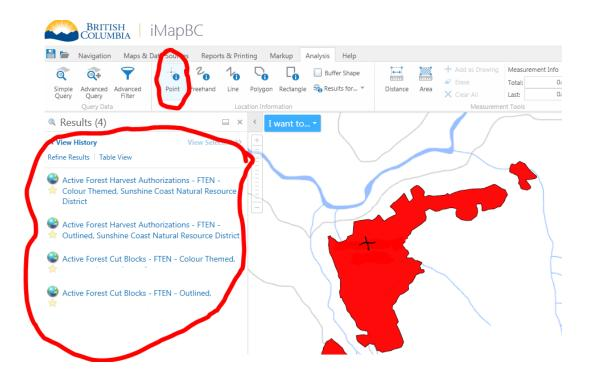
- Go to the Maps & Data Sources tab
- Click on: Add Provincial Layers
- The **Layer Catalog box** will appear on your screen.
- Scroll down to Licenses and Permits

Select the following boxes

All Forest Cut Blocks - FTEN - Outlined (1)
All Forest Cut Blocks - FTEN - Colour Themed 1
Active Forest Cut Blocks - FTEN - Outlined
Active Forest Cut Blocks - FTEN - Colour Themed
✓ Pending Forest Cut Blocks - FTEN - Outlined
✓ Pending Forest Cut Blocks - FTEN - Colour Themed
Retired Forest Cut Blocks - FTEN - Outlined 1
Retired Forest Cut Blocks - FTEN - Colour Themed 1
Cut Blocks SP Exempt - FTEN 1
Forest Harvest Authorizations
All Forest Harvest Authorizations - FTEN - Outlined
All Forest Harvest Authorizations - FTEN - Colour Themed
Active Forest Harvest Authorizations - FTEN - Outlined
lacktriangledown Active Forest Harvest Authorizations - FTEN - Colour Themed $lacktriangledown$
lacksquare Pending Forest Harvest Authorizations - FTEN - Outlined $lacksquare$
lacksquare Pending Forest Harvest Authorizations - FTEN - Colour Themed $f d$
Retired Forest Harvest Authorizations - FTEN - Outlined 1
Retired Forest Harvest Authorizations - FTEN - Colour Themed 1

• With these layers turned on you can find out more information on an area of interest by:

Going to the **Analysis** tab, then Click on: **Point** tool. Then find and **click on area of interest on the map** to find out more information. A query will then be completed of the layers that overlap. Any information found will show up on the left-hand side of the screen.



To Determine Area Based License Areas

- Go to the Maps & Data Sources tab
- Click on: Add Provincial Layers
- For Community Forests Area layer add: Managed Licence Community Forests Active or Pending – FTEN

For **Woodlot Area layer** add: Managed Licence - Woodlots - Active or Pending – FTEN For **Tree Farm License Areas** add: Tree Farm Licence - Current Boundary - Colour Filled

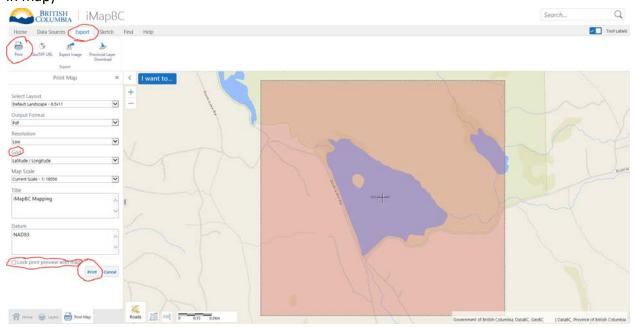
Forest Roads Layer

- Go to the Maps & Data Sources tab
- Click on: Add Provincial Layers
- For Forest Roads layer add: All Forest Road Sections FTEN Colour Themed or Active
 Forest Road Sections Colour Themed

Creating a Map with iMap

- Find area of interest you would like to make a map of.
- Click on the Export tab located at the top of the site
- Click on the **Print** option

• **Fill out info box** that will pop up on the left side of the page (turn on grid option so coordinates can be easily obtained, as well center map to capture area of interest fully in map)



• Finally select **Open File** on the left and your created map should open in a new tab in your browser which can be saved into a PDF.

Creating a Shape and exporting to a Shapefile format

How to create a shape in iMapBC?

Follow the instructions below to create a polygon in iMapBC

- •Click on the Sketch tab
- Navigate and select the polygon button
- •Click on the map to draw your shape
- Double click to complete the shape

How to export your shape as a shapefile?

- •Click on the **Sketch** tab
- Navigate and select the Save Markup as Shapefile button
- •In the dropdown menu select BC Albers
- •Your shapefile will now be exported in a .zip file