

## PROVINCE OF BRITISH COLUMBIA

## Ministry of Forests and Lands

#### IN THE MATTER OF TREE FARM LICENCE NUMBER 37

#### **INSTRUMENT NUMBER 45**

### Amendment

WHEREAS the lands described hereinafter are within Tree Farm Licence Number 37 and are found to be suitable for a higher economic use than the growing of forest crops;

And whereas the Licensee has requested the withdrawal of the aforementioned lands from Schedule "A" and "B" of the said Tree Farm Licence;

Therefore pursuant to paragraph 1.04(a) of the said Tree Farm Licence document and pursuant to section 53(1)(b)(ii) of the Forest Act, the following lands are herewith withdrawn from the lands described in Schedule "A" and "B" of the said Tree Farm Licence Number 37; namely, those parcels or tracts of land being more particularly shown on the plan attached hereto, Rupert Land District, containing 96 ha; and the said lands so withdrawn shall be henceforth no longer part of or subject to the said Tree Farm Licence Number 37.

Dated at the City of Victoria in the Province of British Columbia this . . . . day of Land 1887.

Minister of Forests and Lands

## INSTRUMENT NUMBER 45 TO T.F.L. 37

Commencing at a point 17.980 kilometres south and 1.300 kilometres east of the southwest corner of Lot 223 Rupert Land District, said point being on the natural boundary of an unnamed creek on the left bank thereof; said unnamed creek flowing in a general southeasterly direction into Claud Elliot Lake at a point 18.010 kilometres south and 2.460 kilometres east of the southwest corner of the said Lot 223; thence north 1.170 kilometres; thence east 1.145 kilometres; thence south 45 degrees west 475 metres; thence south 450 metres; thence south 45 degrees west 700 metres, more or less, to the natural boundary of aforesaid unnamed creek on the left bank thereof; thence in a general westerly direction along the natural boundary of said unnamed creek on the left bank thereof to the point of commencement.

Save and excepting thereout all that foreshore and land covered by water within the above described area.

Containing 96 hectares, more or less.



## Province of British Columbia

Ministry of Forests
FOREST SERVICE

## EXHIBIT A

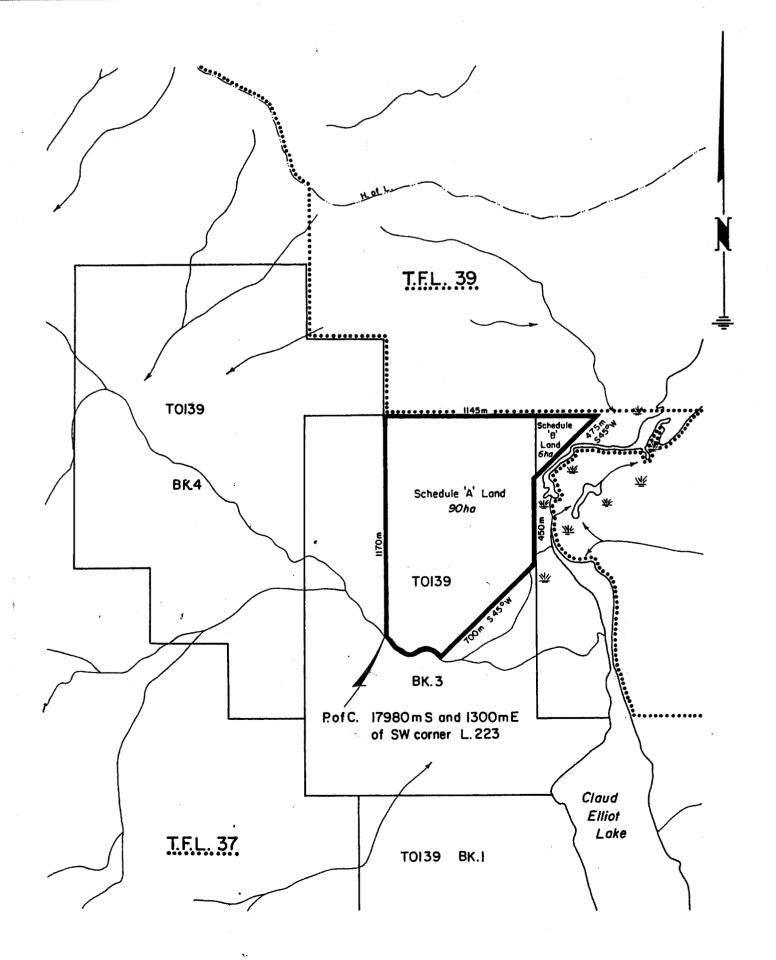
Date NOV. 06, 87

Ref. Map 92 L SE

Base ENV 92 L 038

Scale 1: <u>20 000</u>

	MANAGEMENT UNIT	TIMBER SUPPLY AREA	Pulpwood	Cascades	
Type	ОТ	Number 31	Agreement		_
Number	37	Block		East	
Block		Sub-B		West	



TIMBER SUPPLY AREA	Pulpwood	•	Ref. Map. 92.L.SE.	• 
37	Agreement	Cascades	Base TFL. 39 COMPA	NY MAPS
		East	Scale 1: 20.000	
		West	Area BK <u>1.*</u> 110ha BK2-2 TOTAL 446 ha	66 ha , BK <u>3</u> 70 ha
[	• • • • • • • •	U.T.M. Zone	East North	Reg Compt
		Grid 0 9 6	7 3 0 0 0 5 5 9 6 0	0002046
			MAP 2 OF 2	
				1
		•		
		•		
CTDAIT				
STRAIT				
			•	
L RESERVE				Ŋ
			·	Ţ
<u>)-111</u>			PofC, 4120m E and 1280	) m Ni
			1.016. 4/2011 E and 1280	v mi, iN
. 1380m E and 1280 m N			<b>\</b>	
A STATE OF THE STA			Secretaria Secretaria de la constante de la co	
Instrument I	36 to T.F.L. 39	ياسترني ا		and the same
<b>( )</b>			BK. 3 \	350 m
T.R 3 2	545m E and 1050m N	"OIL ON	70 ha	-
times !	described to the behavior security of Street, as the horizontal to be security	29510	10/1 3(10 m	T.P. I 3920 m E c 845 m N
		/	TP2 3260 m F and	
<b>V3</b>			T.P.2 3260 m E and 940 m N	
	\ \ \ \ \ \ \ \ \ \ \ \ \ \ \ \ \ \ \	ТО	074	
				T.F.L. 25
	Marine Company and Company			
T0066	BK.3			BK. 3
Mary Mary		`		
		· ·		
				/
1600	Ţ	.F.L. 39 BK.2	· ·	1
<b>\</b>			`\	man a samura and
/(				
/		1	•′	
)	,		•	
	•	· · · · · · · · · · · · · · · · · · ·		
			· · · · · · · · · · · · · · · · · · ·	
·		·		
			•	
•			Drawi	by Ditlike



# **Province of British Columbia** Ministry of Forests

EC OLTATIMATE

Forest Service

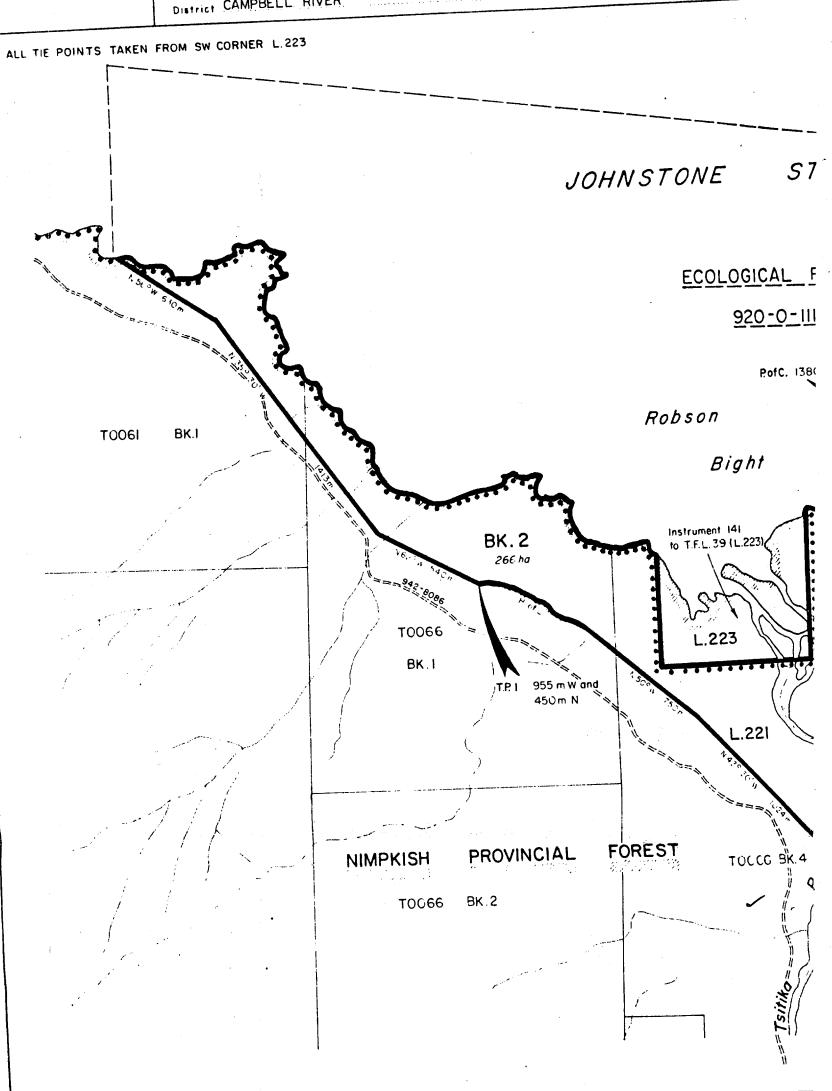
Map of

INSTRUMENT Nº 1

	MANAGEMENT UNIT		TIMBE
	MANAGEMENT UNIT	Number	37
Type	от	Block	
Number	39	Sub- 8	
Block	2	300 0	1,

Land District RUPERT Forest Region VANCOUVER Outline ....

District CAMPBELL RIVER The second secon





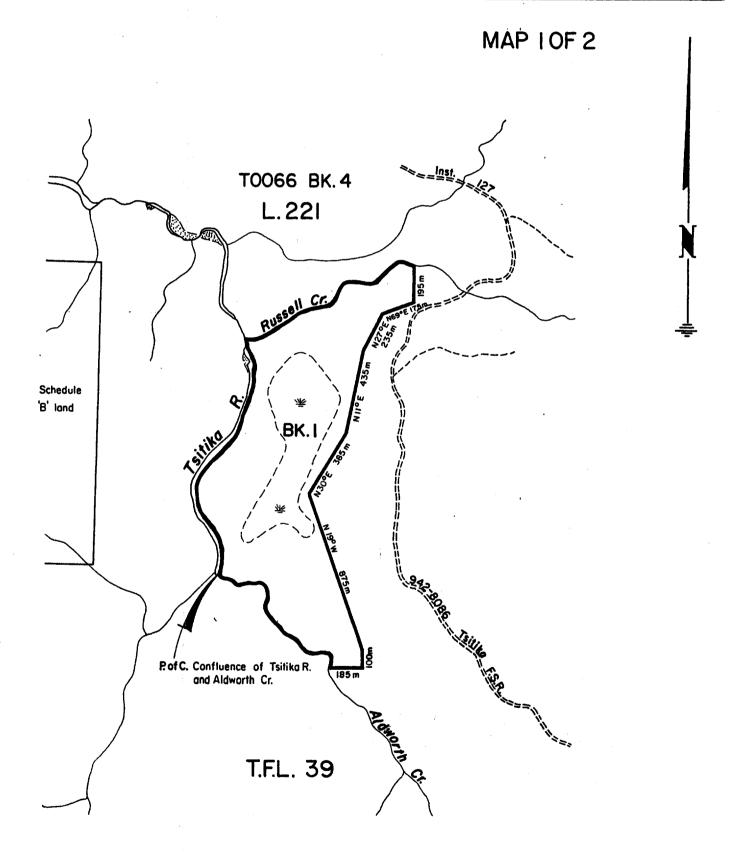
**Ministry of Forests** FOREST SERVICE

EX	H	B	T	Α

Date NOV. 12,87 Ref. Map 92LSE Base 92L 038 ENV Scale 1: 20000

Map Of	op ofINSTRUMENT № 140 TO T.F.L. 39																			
Outlined	Outlinedhectares ±									)			Forest Region <u>VANCOUVER</u>							
IIT M	Zone	,		Eas	t					No	orth			R	eg.	C	om	pt.	L	District CAMPBELL RIVER
U.T.M. Grid	0 9	6	8	2	5	0	0	5	5	7	7 C	0	O	0	2	0	4	6		Land District_RUPERT

	MANAGEMENT UNIT	TIMBER SUPPLY AREA	Pulpwood			
Туре	ОТ	Number 37	Agreement	Cascades		
Number	39	Block		East		
Block	2	Sub-B		West	/	



## APPENDIX "A"

## INSTRUMENT NUMBER 140 TO T.F.L. 39

## Block 1

Commencing at the confluence of the natural boundary of Tsitika River on the right bank thereof and Aldworth Creek on the right bank thereof; thence in a general southeasterly direction along the natural boundary of said Aldworth Creek on the right bank thereof to a point 500 metres south and 585 metres east of the point of commencement; thence east 185 metres; thence north 100 metres; thence north 19 degrees west 875 metres; thence north 30 degrees east 385 metres; thence north 11 degrees east 435 metres; thence 27 degrees east 235 metres; thence north 69 degrees east 175 metres; thence north 195 metres, more or less, to the natural boundary of Russell Creek on the left bank thereof; thence in a general southwesterly direction along the natural boundary of said Russell Creek on the left bank thereof to the natural boundary of aforesaid Tsitika River on the right bank thereof; thence in a general southerly direction along the natural boundary of said Tsitika River on the right bank thereof to the point of commencement.

Containing 110 hectares, more or less.

Page 1 of 4

Commencing at a point on the natural boundary of Johnstone Strait on the southeasterly shore thereof, said point being 1.380 kilometres east and 1.280 kilometres north of southwest corner of Lot 223, Rupert Land District; thence south 370 metres; thence south 32 degrees west 460 metres; thence south 29 degrees east 490 metres; thence south 710 metres; thence south 38 degrees 30 minutes west 560 metres; thence west 140 metres; thence north 43 degrees 30 minutes west 1.024 kilometres; thence north 50 degrees west 750 metres to a point on a height of land, said point being 405 metres west and 195 metres north of the southwest corner of said Lot 223; thence in a general northwesterly direction along said height of land to a point 955 metres west and 450 metres north of the southwest corner of said Lot 223; thence north 62 degrees west 540 metres: thence north 35 degrees 30 minutes west kilometres; thence north 56 degrees west 630 metres to the boundary of aforesaid Johnstone Strait natural on the southwesterly shore thereof; thence in a general southeasterly direction along the natural boundary of said Johnstone Strait on the southwesterly shore thereof to the northwest corner of said Lot 223; thence southerly, easterly and northerly along the westerly, southerly and easterly boundaries of said Lot 223 to the natural boundary of said Johnstone Strait on the southeasterly shore thereof; thence in a general northeasterly · direction along the natural boundary of said wohnstone Strait on the southeasterly shore thereof to the point of commencement.

Containing 266 hectares, more or less.

## Block 3

Commencing at a point on the natural boundary of Johnstone Strait on the southerly shore thereof, said point being 4.120 kilometres east and 1.280 kilometres north of the southwest corner of Lot 223, Rupert Land District; thence south 390 metres, more or less, to the northeasterly boundary of the watershed of an unnamed creek, said unnamed creek flowing in a general northwesterly direction into Johnstone Strait at a point 3.410 kilometres east and 1.310 kilometres north of the southwest corner of said Lot 223; thence in a general westerly direction along the northeasterly boundary of the watershed of said unnamed creek to a point 3.920 kilometres east and 845 metres north of the southwest corner of said Lot 223; thence degrees west 230 metres, more or less, to southwesterly boundary of the watershed of said unnamed creek; general northwesterly direction in a along thence southwesterly boundary of the watershed of said unnamed creek to a point 3.260 kilometres east and 940 metres north of the southwest corner of aforesaid Lot 223; thence south 60 degrees west 295 metres, more or less, to a point on a height of land, said point being 3.010 kilometres east and 800 metres north of the southwest corner of said Lot 223; thence in a general northwesterly direction along said height of land to a point 2.545 kilometres east and 1.050 kilometres north of the southwest corner of said Lot 223; thence north 280 metres, more or less, to the natural boundary of aforesaid Johnstone Strait on the southerly shore thereof; thence in a general easterly direction along the natural boundary of said Johnstone Strait on the southerly shore thereof to the point of commencement.

Containing 70 hectares, more or less.

Save and excepting thereout all that foreshore and land covered by water within the above described areas.

Containing a total of 446 hectares, more or less.