

## PROVINCE OF BRITISH COLUMBIA

### **Ministry of Forests**

# IN THE MATTER OF TREE FARM LICENCE NUMBER 41

## **INSTRUMENT NUMBER 13**

#### Amendment

THIS AGREEMENT is dated the 24 day of FERUARY, 1997.

BETWEEN:

THE MINISTER OF FORESTS, on behalf of HER MAJESTY THE QUEEN IN RIGHT OF THE PROVINCE OF BRITISH COLUMBIA,

Parliament Buildings, Victoria, British Columbia, V8V 1X4.

(the "Licensor")

AND:

WEST FRASER MILLS LTD

P.O. Box 6000

Quesnel, British Columbia

V2J 3J5

(the "Licensee")

Whereas the four parcels of land described hereinafter lie within Tree Farm Licence Number 41 and are required by Alcan Smelters and Chemicals Ltd. for radio repeater sites;

And whereas the Licensee has given his consent to the withdrawal of the aforementioned parcels of land from Schedule "B" of the said tree farm licence;

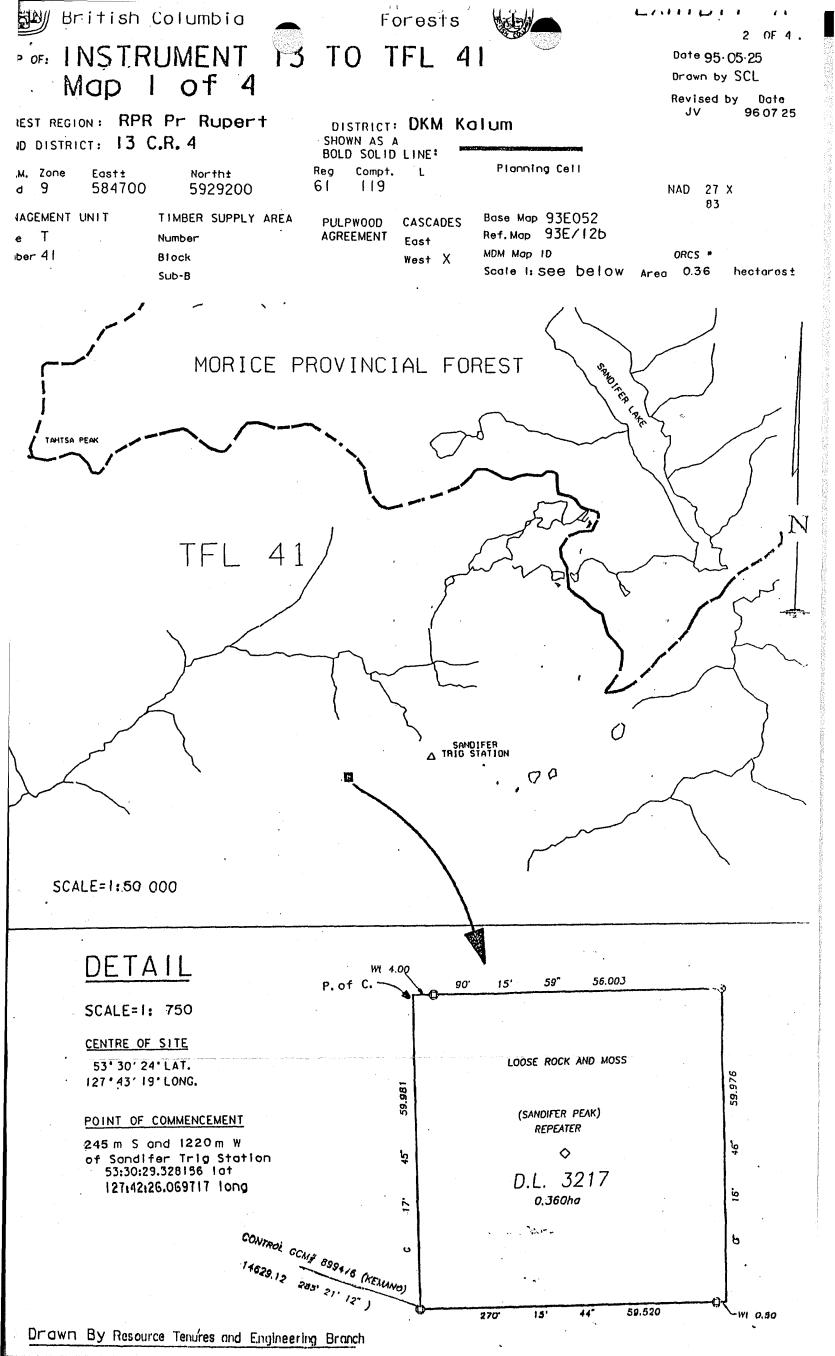
Therefore, pursuant to Section 53(1)(a) of the *Forest Act*, the Licensor hereby withdraws the following parcels of land from Schedule "B" of the said Tree Farm Licence Number 41;

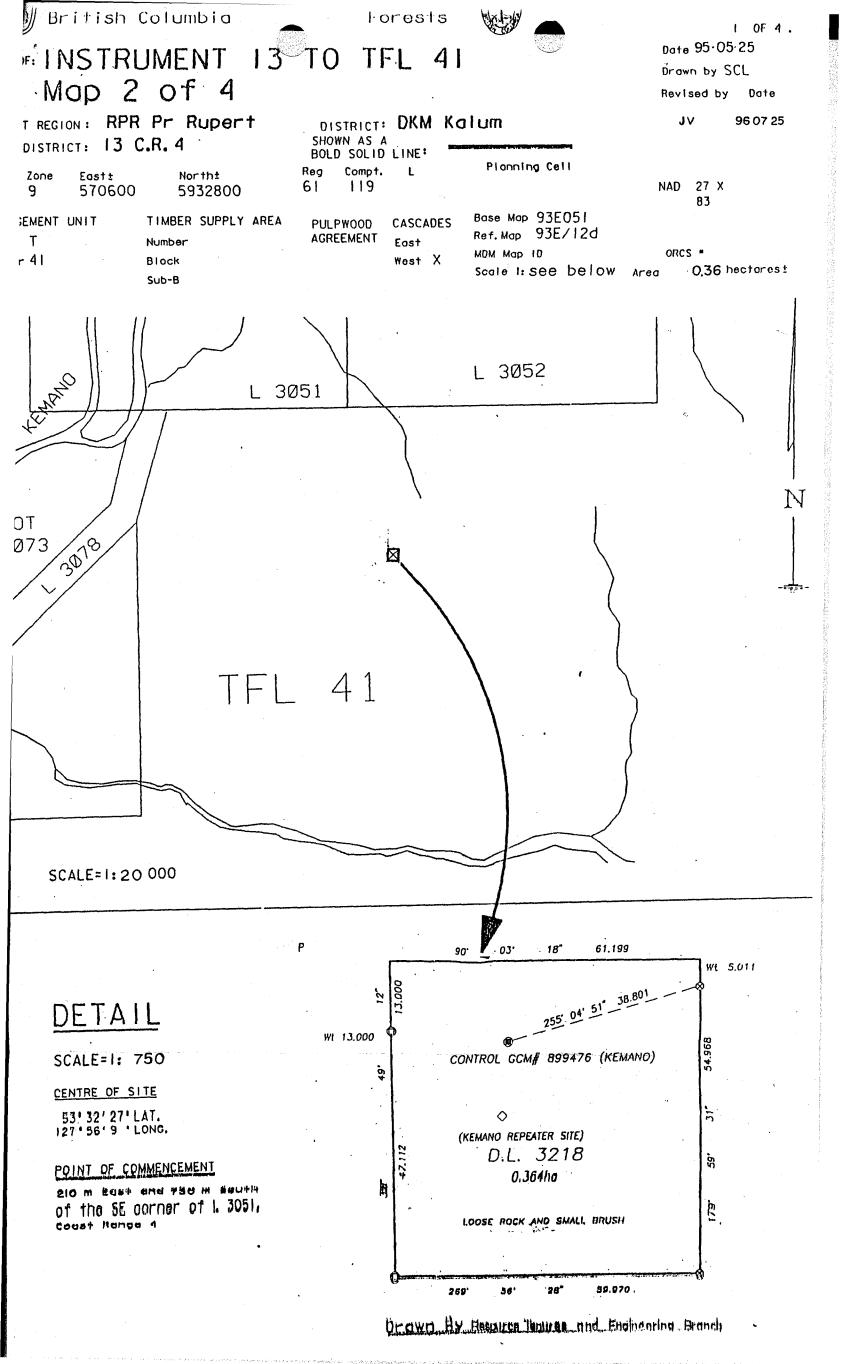
Namely District Lot 3217 (0.360 ha  $\pm$ ), District Lot 3218 (0.364 ha  $\pm$ ), District Lot 3220 (0.360 ha  $\pm$ ) and District Lot 3221 (0.359 ha  $\pm$ ), Range 4, Coast District, containing approximately 1.443 hectares, more or less;

And the said four parcels of land so withdrawn are and shall be henceforth no longer part of or subject to the said Tree Farm Licence Number 41.

This agreement has been executed by the Licensor and Licensee on the day and year first written above.

SIGNED, SEALED AND DELIVERED	)	
by the Minister of Forests on behalf of	)	
Her Majesty the Queen in Right of the	)	
Province of British Columbia in the	)	
presence of:	)	
	Ś	1 7.
	Ś	Laird Cunhell
	Ś	Minister of Forests
	,	Williated of Colesis
THE COMMON SEAL C/S of the	`	
<u> </u>	,	
Licensee was affixed in the presence of:	,	
AN Am	)	C/S
Authorized Signatory	Ì	<b>.</b>
Municipal Organically	,	
	`	
Andrew	,	
Authorized Signatory	)	`
(		
(or)		
SIGNED, SEALED AND DELIVERED	)	
by the Licensee in the presence of:	)	
	í	Authorized Signatory
H Nagaras	Ś	
- Junear	, \	
	,	Title
		1146





# OF: INSTRUMENT 13 TO TFL 41 Map 3 of 4

IST REGION: RPR Prince Rupert DISTRICT: DKM Kalum

DISTRICT: 13 C.R. 4

558300

Eastt

SHOWN AS A BOLD SOLID LINE:

Reg Compt. 116 61

Planning Cell

NAD 27 X 83

ACEMENT UNIT

I. Zone

9

· T

er 41

TIMBER SUPPLY AREA Number

North±

5957800

Block Sub-B **PULPWOOD AGREEMENT** 

CASCADES

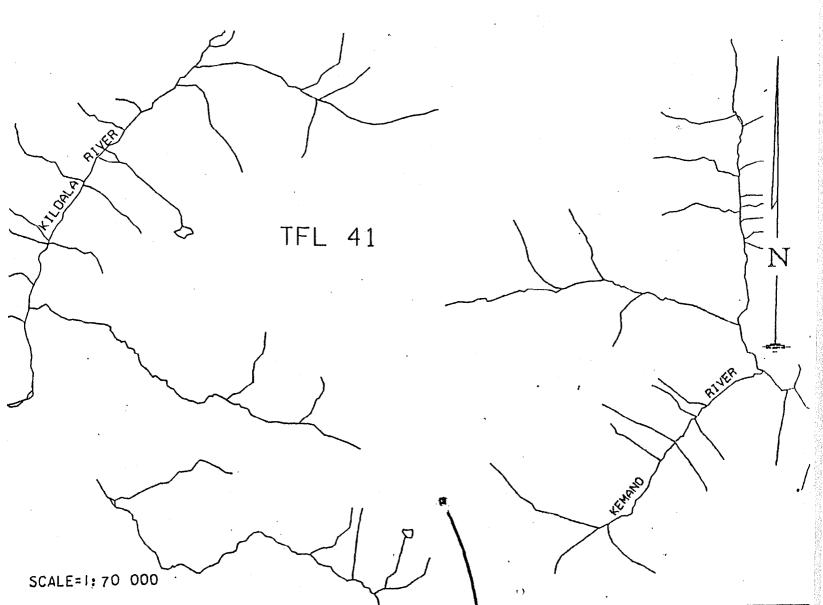
East West X Base Map 103H080 Ref. Mop 103H/16E

MDM Map 10

Scale Issee below

ORCS #

. 0.36hectares± Area



# DETAIL

SCALE=1: 750

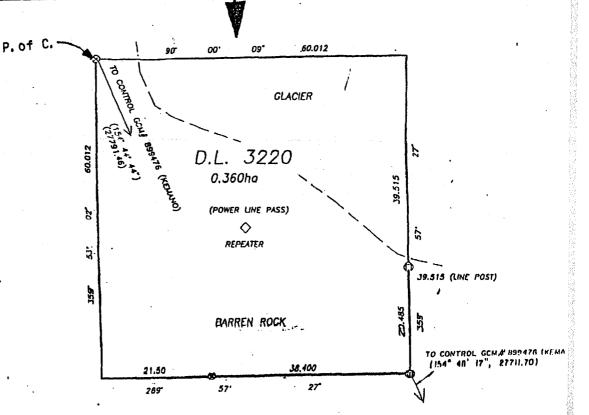
CENTRE OF SITE

NAD 27'

53' 46' 03' LAT. 128 '06' 51 ' LONG.

# POINT OF COMMENCEMENT

4,420 km South and 22,770 km East of the NW corner ef 1,8.10 (Kildala River)



Drawn By Resource Tenures and Engineering Branch

